Report Code: AR_572_120820

Length-Based Stock Assessment Of A Species Complex In Deepwater Demersal Fisheries Targeting Snappers In Indonesia Fishery Management Area WPP 572

DRAFT - NOT FOR DISTRIBUTION. TNC-IFCP Technical Paper

Peter J. Mous, Wawan B. IGede, Jos S. Pet

AUGUST 12, 2020









The Nature Conservancy Indonesia Fisheries Conservation Program

Ikat Plaza Building - Blok L Jalan By Pass Ngurah Rai No.505, Pemogan, Denpasar Selatan Denpasar 80221 Bali, Indonesia Ph. +62-361-244524

People and Nature Consulting International

Grahalia Tiying Gading 18 - Suite 2 Jalan Tukad Pancoran, Panjer, Denpasar Selatan Denpasar 80225 Bali, Indonesia

Table of contents

| 1 | Intro | oduction | 3 |
|---|-------|--|-----------|
| 2 | Mate | erials and methods for data collection, analysis and reporting | 7 |
| | 2.1 | Frame Survey | 7 |
| | 2.2 | Vessel Tracking and CODRS | 7 |
| | 2.3 | Data Quality Control | 8 |
| | 2.4 | Length-Frequency Distributions, CpUE, and Total Catch | 8 |
| | 2.5 | I-Fish Community | 29 |
| 3 | Fishi | ing grounds and traceability | 33 |
| 4 | _ | gth-based assessments of Top 20 most abundant species in CODRS samples included years in WPP 572 | ud- 37 |
| 5 | Disc | ussion and conclusions | 80 |
| հ | Refe | rences | 87 |

1 Introduction

This report presents a length-based assessment of multi-species and multi gear demersal fisheries targeting snappers, groupers, emperors and grunts in fisheries management area (WPP) 572, covering parts of the southern Andaman Sea, Indian Ocean waters along the south western coast of Sumatra and around the Mentawai Islands, and the Sunda Strait in between South Sumatra and West Java (Figure 1.1). WPP 572 borders WPP 571 as well as Indian waters and territories off the northern tip of Sumatra, in the southern Andaman Sea. WPP 572 also borders WPP 573, across the Sunda Strait, along the coast of West Java.

The fishing grounds in WPP 572 (Figure 1.2) form a continuous habitat with the shelf area of the southern Andaman Sea in the northwest and with the shelf area of the Indian Ocean to the southeast. Some fleet segments from the southern part of WPP 572 sometimes operate in the adjacent waters of WPP 573 and WPP 712, and vice versa. Fishing boats from Sumatra's Indian Ocean coastline sometimes cross WPP boundaries around the Sunda Strait area in the South as well as in waters off Banda Aceh to the North.

The majority of fleets and vessels on the fishing grounds in WPP 572 originate from Sumatra's Indian Ocean coastline, and they generally fish at depths ranging from 50 meters on the shelf to 350 meters down the deeper slopes into the Indian Ocean. Traps, drop lines and bottom long lines are by far the most important gear types in the fisheries targeting snappers, groupers, emperors and grunts, but deep set bottom gillnets are also used.

Many boats in WPP 572 use multiple gear types, even within single trips, in "mixed gear" fisheries. The drop line fishery is an active vertical hook and line fishery operating at depths from 50 to 250 meters, whereas long lines and traps are set horizontally along the bottom at depths usually ranging from 50 to 150 meters only.

The Indonesian deep demersal fisheries catches a large number of species, and stocks of 100 of the most common species are monitored on a continuous basis through a Crew Operated Data Recording System (CODRS). The current report presents the top 50 most abundant species of fish in CODRS samples (Tables 1.1 and 1.2) in WPP 572, and analyses length frequencies of the 50 most important species in the combined deep demersal catches in this fisheries management area. For a complete overview of the species composition with images of all 100 target species, please refer to the ID guide prepared for these fisheries¹. For further background on species life history characteristics, and data-poor length based assessment methods, as applied in this report, please refer to the assessment guide that was separately prepared for these fisheries².

Data in this report represent complete catches by medium scale vessels from the above described fleets. All fish captured were photographed on measuring boards by fishing crew participating in our Crew Operated Data Recording System or CODRS. Images were analysed by project staff to generate the species specific length frequency distributions of the catches which served as the input for our length based assessment. Fishing grounds were recorded with SPOT tracers placed on contracted vessels.

 $^{^{1} \}mathtt{http://72.14.187.103:8080/ifish/pub/TNC_FishID.pdf}$

²http://72.14.187.103:8080/ifish/pub/DeepSlopeSpeciesAssessmentTool.pdf



Figure 1.1: Fisheries Management Areas ($Wilayah\ Pengelolaan\ Perikanan\ or\ WPP$) in Indonesian marine waters.

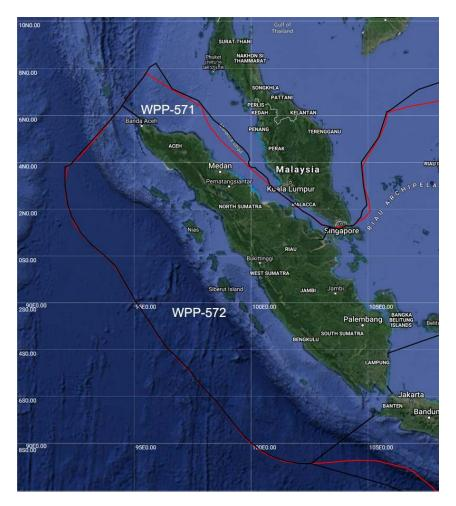


Figure 1.2: Bathymetric map of the WPP 572, in Indonesia. Red lines are EEZ border, black lines are WPP border, blue lines are MPAs.

Table 1.1: Length-weight relationships, trading limits and total sample sizes (including all years) for the 50 most abundant species in CODRS samples from deep water demersal fisheries in 572

| | | | Reported Trade Limit | W = | a L ^b | Length Type for a & b | Converted Trade Limit | Plotted Trade Limit | Sample |
|------|-----|------------------------------|----------------------------|-------|------------------|-----------------------|-----------------------------|---------------------------|--------|
| Rank | #ID | Species | Weight (g) | a | b | TL-FL-SL | L(cm) | TL(cm) | Sizes |
| 1 | 10 | Pristipomoides sieboldii | 300 | 0.022 | 2.942 | FL | 25.52 | 29.21 | 19359 |
| 2 | 9 | Pristipomoides filamentosus | 500 | 0.038 | 2.796 | FL | 29.70 | 33.27 | 19052 |
| 3 | 8 | Pristipomoides typus | 500 | 0.014 | 2.916 | TL | 36.16 | 36.16 | 10528 |
| 4 | 1 | Aphareus rutilans | 1000 | 0.015 | 2.961 | FL | 42.20 | 49.61 | 9352 |
| 5 | 2 | Aprion virescens | 1000 | 0.023 | 2.886 | FL | 40.49 | 45.90 | 8130 |
| 6 | 45 | Epinephelus areolatus | 300 | 0.011 | 3.048 | FL | 28.18 | 28.77 | 7291 |
| 7 | 66 | Lethrinus olivaceus | 300 | | 2.851 | FL | 25.49 | 27.50 | 4410 |
| 8 | 19 | Lutjanus timorensis | 500 | 0.009 | 3.137 | FL | 33.11 | 33.34 | 4117 |
| 9 | 20 | Lutjanus gibbus | 500 | 0.015 | 3.091 | FL | 28.87 | 31.09 | 3324 |
| 10 | 7 | Pristipomoides multidens | 500 | 0.020 | 2.944 | FL | 31.18 | 34.92 | 3221 |
| 11 | 82 | Elagatis bipinnulata | 1000 | 0.013 | 2.920 | FL | 46.53 | 55.37 | 3141 |
| 12 | 5 | Etelis radiosus | 1000 | | 2.689 | FL | 38.05 | 43.15 | 2994 |
| 13 | 62 | Variola albimarginata | 300 | 0.012 | 3.079 | FL | 26.68 | 30.44 | 2963 |
| 14 | 28 | Lutjanus boutton | 300 | 0.034 | 3.000 | FL | 20.75 | 21.56 | 2680 |
| 15 | 22 | Pinjalo lewisi | 300 | 0.014 | 2.970 | FL | 28.42 | 29.64 | 2593 |
| 16 | 94 | Sphyraena forsteri | 500 | | 3.034 | FL | 43.51 | 49.16 | 2359 |
| 17 | 72 | Carangoides coeruleopinnatus | 1000 | 0.032 | 2.902 | FL | 35.35 | 40.12 | 2181 |
| 18 | 39 | Cephalopholis sonnerati | 300 | 0.015 | 3.058 | TL | 25.78 | 25.78 | 2131 |
| 19 | 33 | Paracaesio xanthura | 300 | 0.023 | 3.000 | SL | 23.64 | 27.39 | 1964 |
| 20 | 68 | Lethrinus rubrioperculatus | 300 | | 3.108 | FL | 25.48 | 28.05 | 1798 |
| 21 | 84 | Seriola rivoliana | 2000 | 0.006 | 3.170 | FL | 54.23 | 60.03 | 1563 |
| 22 | 78 | Caranx ignobilis | 2000 | 0.027 | 2.913 | FL | 46.78 | 54.36 | 1412 |
| 23 | 96 | Parascolopsis eriomma | 100 | 0.012 | 2.990 | FL | 20.47 | 21.90 | 1359 |
| 24 | 95 | Sphyraena putnamae | 1500 | | 2.931 | FL | 64.24 | 70.92 | 1288 |
| 25 | 73 | Carangoides fulvoguttatus | 1000 | 0.033 | 2.808 | FL | 39.51 | 43.62 | 873 |
| 26 | 6 | Etelis coruscans | 500 | 0.041 | 2.758 | FL | 30.28 | 37.85 | 854 |
| 27 | 80 | Caranx sexfasciatus | 2000 | | 2.930 | FL | 43.43 | 49.51 | 849 |
| 28 | 29 | Lutjanus rivulatus | 500 | | 3.260 | FL | 29.12 | 29.97 | 832 |
| 29 | 70 | Gymnocranius grandoculis | 500 | | 2.885 | FL | 28.43 | 30.53 | 782 |
| 30 | 15 | Lutjanus argentimaculatus | 500 | | 2.792 | FL | 31.22 | 31.78 | 610 |
| 31 | 85 | Erythrocles schlegelii | 1500 | | 3.040 | FL | 48.55 | 53.60 | 569 |
| 32 | 16 | Lutjanus bohar | 500 | 0.016 | 3.059 | FL | 29.70 | 31.31 | 542 |
| 33 | 4 | Etelis sp. | 500 | | 2.950 | FL | 30.16 | 32.84 | 520 |
| 34 | 55 | Epinephelus epistictus | 1500 | | 3.126 | TL | 47.01 | 47.01 | 502 |
| 35 | 71 | Gymnocranius griseus | 500 | | 2.885 | FL | 28.43 | 30.56 | 476 |
| 36 | 63 | Lethrinus lentjan | 300 | | 2.986 | FL | 25.16 | 26.35 | 456 |
| 37 | 42 | Epinephelus radiatus | 300 | | 2.624 | FL | 25.59 | 25.59 | 312 |
| 38 | 59 | Hyporthodus octofasciatus | 1500 | | 2.560 | TL | 41.82 | 41.82 | 304 |
| 39 | 17 | Lutjanus malabaricus | 500 | | 3.137 | FL | 33.11 | 33.11 | 229 |
| 40 | 21 | Lutjanus erythropterus | 500 | | 2.870 | FL | 31.79 | 31.79 | 217 |
| 41 | 50 | Epinephelus coioides | 1500 | | 3.084 | TL | 46.94 | 46.94 | 186 |
| 42 | 90 | Diagramma pictum | 500 | | 2.988 | FL | 33.08 | 36.71 | 165 |
| 43 | 23 | Pinjalo pinjalo | 300 | | 2.970 | FL | 28.42 | 31.16 | 164 |
| 44 | 79 | Caranx lugubris | 2000 | | 3.001 | FL | 46.51 | 55.35 | 148 |
| 45 | 43 | Epinephelus morrhua | 300 | | 2.624 | FL | 25.59 | 25.59 | 147 |
| 46 | 30 | Lipocheilus carnolabrum | 500 | | 2.488 | FL | 26.13 | 28.32 | 139 |
| 47 | 49 | Epinephelus malabaricus | 1500 | | 3.034 | TL | 46.85 | 46.85 | 131 |
| 48 | 92 | Cookeolus japonicus | 300 | | 3.000 | TL | 27.58 | 27.58 | 128 |
| 49 | 93 | Sphyraena barracuda | 1500 | | 3.011 | FL | 61.48 | 69.47 | 124 |
| 50 | 74 | Carangoides malabaricus | 1000 | 0.023 | 3.020 | FL | 34.20 | 39.74 | 106 |

Table 1.2: Sample sizes over the period 2016 to 2024 for the 50 most abundant species in CODRS samples of deepwater demersal fisheries in WPP 572

| Rank | Species | 2016 | 2017 | 2018 | 2019 | 2020 | 2021 | 2022 | 2023 | 2024 | Total |
|-----------------|--|------|------|------|-------------------|-------------------|------|--------|--------|--------|-------------------|
| 1 | Pristipomoides sieboldii | 0 | 0 | 0 | 5470 | 13889 | 0 | 0 | 0 | 0 | 19359 |
| 2 | Pristipomoides filamentosus | 0 | 0 | 0 | 3323 | 15729 | 0 | 0 | 0 | 0 | 19052 |
| 3 | Pristipomoides typus | 0 | 0 | 0 | 3535 | 6993 | 0 | 0 | 0 | 0 | 10528 |
| 4 | Aphareus rutilans | 0 | 0 | 0 | 4767 | 4585 | 0 | 0 | 0 | 0 | 9352 |
| 5 | Aprion virescens | 0 | 0 | 0 | 6132 | 1998 | 0 | 0 | 0 | 0 | 8130 |
| 6 | Epinephelus areolatus | 0 | 0 | 0 | 3614 | 3677 | 0 | 0 | 0 | 0 | 7291 |
| 7 | Lethrinus olivaceus | 0 | 0 | 0 | 1868 | 2542 | 0 | 0 | 0 | 0 | 4410 |
| 8 | Lutjanus timorensis | 0 | 0 | 0 | 1729 | 2388 | 0 | 0 | 0 | 0 | 4117 |
| 9 | Lutjanus gibbus | 0 | 0 | 0 | 1719 | 1605 | 0 | 0 | 0 | 0 | 3324 |
| 10 | Pristipomoides multidens | 0 | 0 | 0 | 1627 | 1594 | 0 | 0 | 0 | 0 | 3221 |
| 11 | Elagatis bipinnulata | 0 | 0 | 0 | 1919 | 1222 | 0 | 0 | 0 | 0 | 3141 |
| 12 | Etelis radiosus | 0 | 0 | 0 | 505 | 2489 | 0 | 0 | 0 | 0 | 2994 |
| 13 | Variola albimarginata | 0 | 0 | 0 | 1599 | 1364 | 0 | 0 | 0 | 0 | 2963 |
| 14 | Lutjanus boutton | 0 | 0 | 0 | 1540 | 1140 | 0 | 0 | 0 | 0 | 2680 |
| 15 | Pinjalo lewisi | 0 | 0 | 0 | 713 | 1880 | 0 | 0 | 0 | 0 | 2593 |
| 16 | Sphyraena forsteri | 0 | 0 | 0 | 1478 | 881 | 0 | 0 | 0 | 0 | 2359 |
| 17 | Carangoides coeruleopinnatus | 0 | 0 | 0 | 1962 | 219 | 0 | 0 | 0 | 0 | 2181 |
| 18 | Cephalopholis sonnerati | 0 | 0 | 0 | 953 | 1178 | 0 | 0 | 0 | 0 | 2131 |
| 19 | Paracaesio xanthura | 0 | 0 | 0 | 653 | 1311 | 0 | 0 | 0 | 0 | 1964 |
| 20 | Lethrinus rubrioperculatus | 0 | 0 | 0 | 746 | 1052 | 0 | 0 | 0 | 0 | 1798 |
| 21 | Seriola rivoliana | 0 | 0 | 0 | 1370 | 193 | 0 | 0 | 0 | 0 | 1563 |
| 22 | Caranx ignobilis | 0 | 0 | 0 | 678 | 734 | 0 | 0 | 0 | 0 | 1412 |
| 23 | Parascolopsis eriomma | 0 | 0 | 0 | 748 | 611 | 0 | 0 | 0 | 0 | 1359 |
| $\frac{23}{24}$ | Sphyraena putnamae | 0 | 0 | 0 | 422 | 866 | 0 | 0 | 0 | 0 | 1288 |
| 25 | Carangoides fulvoguttatus | 0 | 0 | 0 | 343 | 530 | 0 | 0 | 0 | 0 | 873 |
| 26 | Etelis coruscans | 0 | 0 | 0 | 530 | 324 | 0 | 0 | 0 | 0 | 854 |
| 27 | Caranx sexfasciatus | 0 | 0 | 0 | 482 | 367 | 0 | 0 | 0 | 0 | 849 |
| 28 | Lutjanus rivulatus | 0 | 0 | 0 | 321 | 511 | 0 | 0 | 0 | 0 | 832 |
| 29 | Gymnocranius grandoculis | 0 | 0 | 0 | 314 | 468 | 0 | 0 | 0 | 0 | 782 |
| 30 | Lutjanus argentimaculatus | 0 | 0 | 0 | 322 | 288 | 0 | 0 | 0 | 0 | 610 |
| 31 | Erythrocles schlegelii | 0 | 0 | 0 | $\frac{322}{291}$ | $\frac{268}{278}$ | 0 | 0 | 0 | 0 | 569 |
| 32 | Lutjanus bohar | 0 | 0 | 0 | $\frac{231}{249}$ | 293 | 0 | 0 | 0 | 0 | 542 |
| 33 | Etelis sp. | 0 | 0 | 0 | 254 | $\frac{293}{266}$ | 0 | 0 | 0 | 0 | 520 |
| 34 | Epinephelus epistictus | 0 | 0 | 0 | 94 | 408 | 0 | 0 | 0 | 0 | 502 |
| 35 | Gymnocranius griseus | 0 | 0 | 0 | 240 | 236 | 0 | 0 | 0 | 0 | 476 |
| 36 | Lethrinus lentjan | 0 | 0 | 0 | 151 | $\frac{250}{305}$ | 0 | 0 | 0 | 0 | 456 |
| 37 | Epinephelus radiatus | 0 | 0 | 0 | 104 | 208 | 0 | 0 | 0 | 0 | 312 |
| 38 | Hyporthodus octofasciatus | 0 | 0 | 0 | 86 | 218 | 0 | 0 | 0 | 0 | 304 |
| 39 | Lutjanus malabaricus | 0 | 0 | 0 | 59 | 170 | 0 | 0 | 0 | 0 | 229 |
| 40 | Lutjanus erythropterus | 0 | 0 | 0 | 34 | 183 | 0 | 0 | 0 | 0 | $\frac{229}{217}$ |
| 41 | Epinephelus coioides | 0 | 0 | 0 | 109 | 77 | 0 | 0 | 0 | 0 | 186 |
| 42 | Diagramma pictum | 0 | 0 | 0 | 97 | 68 | 0 | 0 | 0 | 0 | 165 |
| | Pinjalo pinjalo | | | | | | | | | | |
| 43 44 | Caranx lugubris | 0 | 0 | 0 | $\frac{15}{124}$ | $\frac{149}{24}$ | 0 | 0 0 | 0 0 | 0 | 164 148 |
| | | | 0 | 0 | $\frac{124}{47}$ | | | | | | |
| 45 46 | Epinephelus morrhua Lipocheilus carnolabrum | 0 | 0 | 0 | | 100 | 0 | 0 | 0 0 | 0 0 | 147 |
| 46 47 | | | | | 39 67 | 100 | 0 | 0 | | | 139 |
| 47 | Epinephelus malabaricus | 0 | 0 | 0 | 67 | 64 | 0 | 0 | 0 | 0 | 131 |
| 48 | Cookeolus japonicus | 0 | 0 | 0 | 90 | 38 | 0 | 0 | 0 | 0 | 128 |
| 49 | Sphyraena barracuda | 0 | 0 | 0 | 93 | 31 | | 0 | 0 | 0 | 124 |
| 50 | Carangoides malabaricus | 0 | 0 | 0 | 24 | 82 | 0 | 0 | 0 | 0 | 106 |

2 Materials and methods for data collection, analysis and reporting

2.1 Frame Survey

A country-wide frame survey was implemented to obtain complete and detailed information on the deep demersal fishing fleet in Indonesia, using a combination of satellite image analysis and ground truthing visits to all locations where either satellite imagery or other forms of information indicated deep demersal fisheries activity. During the frame survey, data were collected on boat size, gear type, port of registration, licenses for specific FMAs, captain contacts and other details, for all fishing boats in the fleet. Following practices by fisheries managers in Indonesia, we distinguished 4 boat size categories including "nano" (<5 GT), "small" (5-< 10 GT), "medium" (10-30 GT), and "large" (>30 GT). We also distinguished 4 gear types used in these fisheries, including vertical drop lines, bottom set long lines, deep water gillnets and traps. A 5th category of gear classification was needed to record operations using "mixed gear" when 2 or more of the gear types were used on the same trip and catches were not separated.

Frame survey data are continuously updated to keep records of the complete and currently active fishing fleet in the deep demersal fisheries. Fleet information is summarized by registration port and home district (Table 2.14), while actual fishing grounds are determined by placing SPOT Trace units on all fishing boats participating in the program. By late 2019, most (over 80%) of the Indonesian coastline had been surveyed and a majority of the fleet was on record. The total fleet in each WPP is a dynamic number, as boats are leaving and being added to the local fleet all the time, and therefore the fleet survey data need to be updated continuously.

2.2 Vessel Tracking and CODRS

Vessel movement and fishing activity as recorded with SPOT data generates the information on fleet dynamics. When in motion, SPOT Trace units automatically report an hourly location of each fishing boat in the program, and when at rest for more than 24 hours, they relay daily status reports. Data on species and size distributions of catches, as needed for accurate length based stock assessments, are collected via Crew Operated Data Recording Systems or CODRS. This catch data is georeferenced as the CODRS works in tandem with the SPOT Trace vessel tracking system. Captains were recruited for the CODRS program from across the full range of boat size and gear type categories.

The CODRS approach involves fishers taking photographs of the fish in the catch, displayed on measuring boards, while the SPOT tracking system records the positions. Data recording for each CODRS fishing trip begins when the boat leaves port with the GPS recording the vessel tracks while it is steaming out. After reaching the fishing grounds, fishing will start, changing the track of recorded positions into a pattern that shows fishing instead of steaming. During the fishing activity, fish is collected on the deck or in chiller boxes on deck. The captain or crew will then take pictures of the fish, positioned over measuring boards (Figure 2.1), before moving the fish from the deck or from the chiller to the hold (to be stored on ice) or to the freezer. The process is slightly different on some of the "nano" boats (around 1 GT), where some crew take pictures upon landing instead of at sea. In these situations, the timestamps of the photographs are still used as an indication of the fishing day, even though most fishing may have happened on the day before.

At the end of the trip, the storage chip from the camera is handed over for processing of the images by expert staff. Processing includes ID of the species and measurement of the length of the fish (Figure 2.2), double checking by a second expert, and data storage in the IFish data base. Sets of images from fishing trips with unacceptable low quality photographs were not further processed and not included in the dataset. Body weight at length could be calculated for all species using length-weight relationships to enable estimation of total catch weights as well as catch weights per species for individual fishing trips by CODRS vessels. Weight converted catch length frequencies of individual catches could therewith be verified against sales records of landings. These sales receipts or ledgers represent a fairy reliable estimate of the total weight of an individual catch (from a single trip, and including all species) that is independent from CODRS data.

2.3 Data Quality Control

With information from sales records we verified that individual catches were fully represented by CODRS images and we flagged catches when they were incomplete, judging from comparison with the weight converted catch size frequencies. When estimated weights from CODRS where above 90% of landed weights from receipts, they were considered complete and accepted for use in length-based analysis and calculations of CpUE. CpUE is calculated on a day by day basis, in kg/GT/day, using only those days from the trip when images were actually collected. Medium size and larger vessels (10 GT and larger) do trips of at least a week up to over a month. There may be some days on which weather or other conditions are such that no images are collected, but sufficient days with images, within those trips usually remain for daily CpUE estimates and to supply samples for length-based analysis. For boats of 10 GT and above, incomplete data sets with 30% to 90% coverage were still used for analysis, using only those days on which images were collected. For boats below 10 GT (doing day trips or trips of just a few days) only complete data sets are used for CpUE calculations. All data sets on catches with less than 30% coverage were rejected and were not used in any analysis.

2.4 Length-Frequency Distributions, CpUE, and Total Catch

By the end of 2019, more than 400 boats participated in the CODRS program (Figure 2.3) across all fishing grounds in Indonesia, with close to 40 boats enrolled in each WPP (Table 2.1). Recruitment of captains from the overall fleet into the CODRS program was not exactly proportional to composition of the fleet in terms of vessel size, gear type and the FMA where the boat normally operates. Actual fleet composition by boat size and gear type, and activity in terms of numbers of active fishing days per year for each category, are therefore used when CODRS data are used for CpUE and catch calculations. Species composition in the catch is also not exactly the same as species composition in the CODRS samples. Catch information by WPP and by fleet segment from CODRS samples needs to be combined with fleet composition and activity information to obtain accurate annual catch information and species composition for each segment of the fleet.

Converted weights from catch size frequencies on individual fishing days, in combination with activity data from onboard trackers were used to estimate catch per unit of effort (CpUE) by fleet segment (boat size * gear type), by FMA, by species, and over time. Plotted data show clear differences between CpUE values for different gear types and different boat size categories (Figure 2.4) and we therefore work with separated gear types and boat size categories to generate CpUE values for each distinct segment of the fleet (Table 2.2 and Table 2.3). Activity data from onboard trackers on more than 400 fishing boats were used to estimate the number of active fishing days per year for each segment of the fleet (Table 2.4) and the total (hull) Gross Tonnage in each fleet segment was combined with fleet activity to establish a measure of effort. With this information, CpUE could be precisely defined in kg per GT per active fishing day for each type of gear and each category of boat size in each FMA. Annual averages of CpUE by fleet segment were plotted for the top 7 species in each FMA (Figures 2.5 through 2.11), as indicators for stock health, and to compare with indicators from length-based analysis (i.e. Spawning Potential Ratio and percentage of immature fish in the catch).

Information on fleet activity, fleet size by gear type and boat size, and average size frequencies by species (per unit of effort) are used to estimate total catch. Fishing effort in terms of the average number of active fishing days per year for each gear type and boat size category (Table 2.4), was derived from SPOT data looking at movement patterns. Fleet size by gear type and boat size category (Table 2.5) was obtained from field surveys, where each vessel was recorded in a data base with estimated GT. Average size frequency distributions by fleet segment and species for each FMA, in combination with the information on effort by fleet segment, were thus used to estimate CATCH LFD (over the entire fleet) from average CODRS LFD by fleet segment. Only annual sample sizes larger than 200 fish per species and 50 fish per fleet segment were used for further calculations. Numbers per size class for each species in the catch were multiplied with weights per size class from length-weight relationships, to calculate catches by fleet segment (Table 2.7), species distribution in the total catch (Table 2.8), as well as catch by species for each gear type separately (Tables 2.9 through 2.13).

As the CODRS program is still in development, some parts for the fleet ("fleet segments", a combination of WPP, gear type, and boat size category) are not yet represented. For those missing fleet segments, we applied the following approach to estimate annual catch. First, within each WPP, we estimated the total catch and the total effort for all fleet segments where we had representation by CODRS. We expressed annual effort as "tonnage-days", ie, the GT of each vessel times the annual number of fishing days. Then, we calculated the average catch-per-unit-effort, over all fleet segments that have CODRS representation within each WPP (in metric tons per tonnage-day). This resulted in one catch-per-unit-effort estimate for each WPP (CPUE-estimate-per-WPP). Then, we calculated the effort, in tonnage-days, for the fleet segments where we did not have CODRS representation, and we multiplied this effort with CPUE-estimate-per-WPP to get the estimated total annual catch for that fleet segment. This means that, within each WPP, fleet segments that do not have CODRS representation all have the same CPUE estimate-per-WPP, but their total catch estimates vary because effort between those fleet segments vary. We applied this approach for total catch as well as total catch by species.

Trends in CpUE by species and by fleet segment (Figures 2.5 through 2.11) can be used as indicator for year-on-year changes in status of the stocks, for as far as time series are available within each fleet segment. Note, however, that these time series sometimes are incomplete or interrupted. This is due to variations in the presence of fleet segments between years in each WPP, and sometimes the CODRS vessels representing a fleet segment may disappear from one WPP and show up in another WPP. This may happen due to problems with processing permits at local authorities, but also due to the emerging differences in efficiencies between gear types and boat size categories, as well as due to perceptions on opportunities in other WPPs.



Figure 2.1: Fishing crew preparing fish on a measuring board.



Figure 2.2: Fish photographed by fishing crew on board as part of CODRS.

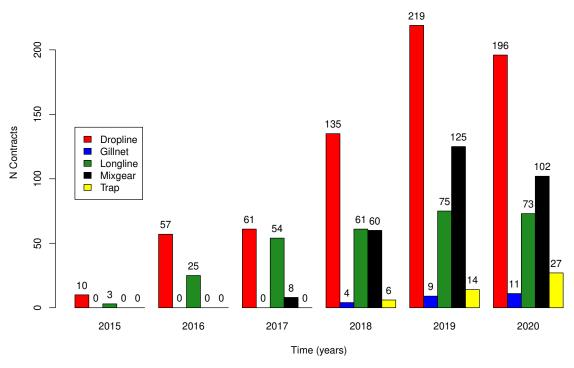


Figure 2.3: Number of CODRS contractors by gear type actively fishing in Indonesian waters.

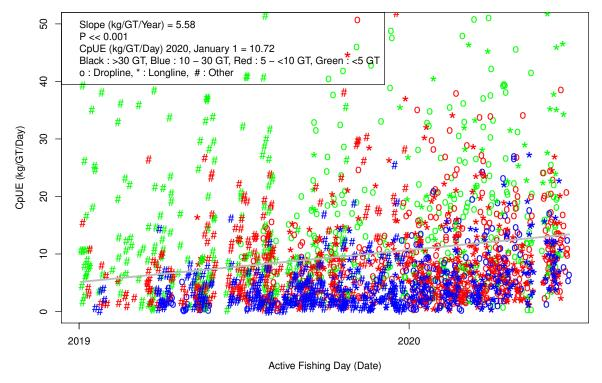


Figure 2.4: Catch per Unit of Effort in WPP 572.

Table 2.1: Number of CODRS deployed by gear type and boat size category in WPP 572

| N | Dropline | Longline | Gillnet | Trap | Mix Gear | Total |
|------------------------|----------|----------|---------|------|----------|-------|
| Nano | 1 | 0 | NA | 0 | 9 | 10 |
| Small | 2 | 2 | 0 | 0 | 12 | 16 |
| Medium | 2 | 1 | 2 | 0 | 5 | 10 |
| Large | 0 | NA | NA | 0 | NA | 0 |
| Total | 5 | 3 | 2 | 0 | 26 | 36 |

Nano less than 5 GT. Small 5 - <10 GT. Medium 10 - 30 GT. Large >30 GT.

Table 2.2: CpUE by fishing gear and boat size category in WPP 572 for the most recent 365 days

| kg/GT/Day | Dropline | Longline | Gillnet | Trap | Mix Gear |
|------------------------|----------|----------|---------|-------|----------|
| Nano | 24.67 | 32.07 | NA | 16.54 | 14.90 |
| Small | 15.45 | 10.44 | 16.54 | 16.54 | 21.00 |
| Medium | 9.06 | 6.68 | 16.54 | 16.54 | 5.94 |
| Large | 16.54 | NA | NA | 16.54 | NA |

Nano less than 5 GT. Small 5 - <10 GT. Medium 10 - 30 GT. Large >30 GT.

Table 2.3: Number of CODRS observations that contribute to CpUE value in WPP 572 for the most recent 365 days

| N | Dropline | Longline | Gillnet | Trap | Mix Gear |
|--------|----------|----------|---------|------|----------|
| Nano | 294 | 80 | NA | 1623 | 15 |
| Small | 347 | 322 | 1623 | 1623 | 41 |
| Medium | 162 | 213 | 1623 | 1623 | 149 |
| Large | 1623 | NA | NA | 1623 | NA |

Nano less than 5 GT. Small 5 - <10 GT. Medium 10 - 30 GT. Large >30 GT.

Table 2.4: Average active-fishing days per year by fishing gear and boat size category in all WPP

| Days / Year | Dropline | Longline | Gillnet | Trap | Mix Gear |
|------------------|----------|----------|---------|------|----------|
| Nano Dedicated | 201 | 235 | 224 | 194 | 265 |
| Nano Seasonal | 100 | 118 | 112 | 97 | 133 |
| Small Dedicated | 213 | 258 | 247 | 277 | 241 |
| Small Seasonal | 107 | 129 | 124 | 139 | 121 |
| Medium Dedicated | 204 | 213 | 258 | 219 | 202 |
| Medium Seasonal | 102 | 107 | 129 | 110 | 101 |
| Large Dedicated | 166 | 237 | 151 | 185 | 185 |
| Large Seasonal | 83 | 119 | 75 | 92 | 92 |

Nano less than 5 GT. Small 5 - <10 GT. Medium 10 - 30 GT. Large >30 GT.

Table 2.5: Current number of boats in the fleet by fishing gear and boat size category in WPP 572

| Number of Boat | Dropline | Longline | Gillnet | Trap | Mix Gear | Total |
|------------------|----------|----------|---------|------|----------|-------|
| Nano Dedicated | 33 | 16 | 0 | 12 | 33 | 94 |
| Nano Seasonal | 0 | 0 | 0 | 0 | 1 | 1 |
| Small Dedicated | 116 | 5 | 1 | 6 | 65 | 193 |
| Small Seasonal | 0 | 0 | 0 | 0 | 0 | 0 |
| Medium Dedicated | 8 | 2 | 7 | 4 | 11 | 32 |
| Medium Seasonal | 0 | 0 | 0 | 0 | 0 | 0 |
| Large Dedicated | 1 | 0 | 0 | 1 | 0 | 2 |
| Large Seasonal | 0 | 0 | 0 | 0 | 0 | 0 |
| Total | 158 | 23 | 8 | 23 | 110 | 322 |

Nano less than 5 GT. Small 5 - <10 GT. Medium 10 - 30 GT. Large >30 GT.

Table 2.6: Current total gross ton nage of all boats in the fleet by fishing gear and boat size category in WPP $572\,$

| Total GT | Dropline | Longline | Gillnet | Trap | Mix Gear | Total |
|------------------|----------|----------|---------|------|----------|-------|
| Nano Dedicated | 89 | 45 | 0 | 47 | 91 | 273 |
| Nano Seasonal | 0 | 0 | 0 | 0 | 4 | 4 |
| Small Dedicated | 726 | 38 | 6 | 35 | 410 | 1215 |
| Small Seasonal | 0 | 0 | 0 | 0 | 0 | 0 |
| Medium Dedicated | 104 | 21 | 153 | 64 | 131 | 473 |
| Medium Seasonal | 0 | 0 | 0 | 0 | 0 | 0 |
| Large Dedicated | 158 | 0 | 0 | 31 | 0 | 189 |
| Large Seasonal | 0 | 0 | 0 | 0 | 0 | 0 |
| Total | 1078 | 104 | 159 | 176 | 636 | 2153 |

Table 2.7: Total catch in metric tons per year by fishing gear and boat size category in WPP 572 for the most recent 365 days

| Total Catch | Dropline | Longline | Gillnet | Trap | Mix Gear | Total |
|------------------|----------|----------|---------|------|----------|-------|
| Nano Dedicated | 443 | 341 | 0 | 150 | 359 | 1294 |
| Nano Seasonal | 0 | 0 | 0 | 0 | 8 | 8 |
| Small Dedicated | 2391 | 102 | 25 | 159 | 2073 | 4749 |
| Small Seasonal | 0 | 0 | 0 | 0 | 0 | 0 |
| Medium Dedicated | 192 | 30 | 653 | 231 | 157 | 1264 |
| Medium Seasonal | 0 | 0 | 0 | 0 | 0 | 0 |
| Large Dedicated | 434 | 0 | 0 | 94 | 0 | 528 |
| Large Seasonal | 0 | 0 | 0 | 0 | 0 | 0 |
| Total | 3460 | 474 | 678 | 635 | 2598 | 7844 |

Nano less than 5 GT. Small 5 - <10 GT. Medium 10 - 30 GT. Large >30 GT.

Table 2.8: Top 20 species by volume in deepwater demersal fisheries with % immature fish in the catch in WPP 572 for the most recent 365 days.

| Species | Weight | Weight | Cumulative | Immature | Immature | Risk |
|-----------------------------|--------|--------|------------|----------|----------|-----------------------|
| | MT | % | % Weight | % Number | % Weight | Immature |
| Aprion virescens | 1914 | 24 | 24 | 94 | 83 | High |
| Pristipomoides filamentosus | 1312 | 17 | 41 | 96 | 89 | High |
| Aphareus rutilans | 572 | 7 | 48 | 87 | 50 | High |
| Pristipomoides sieboldii | 490 | 6 | 55 | 67 | 50 | High |
| Caranx ignobilis | 286 | 4 | 58 | 3 | 1 | Low |
| Pristipomoides typus | 250 | 3 | 62 | 64 | 38 | High |
| Etelis radiosus | 244 | 3 | 65 | 90 | 64 | High |
| Elagatis bipinnulata | 229 | 3 | 68 | 38 | 22 | High |
| Etelis sp. | 208 | 3 | 70 | 41 | 23 | High |
| Lethrinus olivaceus | 201 | 3 | 73 | 6 | 2 | Low |
| Pristipomoides multidens | 170 | 2 | 75 | 63 | 39 | High |
| Carangoides fulvoguttatus | 164 | 2 | 77 | 45 | 20 | High |
| Etelis coruscans | 158 | 2 | 79 | 83 | 60 | High |
| Lutjanus timorensis | 149 | 2 | 81 | 45 | 24 | High |
| Epinephelus areolatus | 148 | 2 | 83 | 5 | 1 | Low |
| Caranx sexfasciatus | 135 | 2 | 85 | 1 | 0 | Low |
| Seriola rivoliana | 130 | 2 | 86 | 98 | 90 | High |
| Lutjanus rivulatus | 108 | 1 | 88 | 35 | 16 | High |
| Cephalopholis sonnerati | 83 | 1 | 89 | 6 | 1 | Low |
| Epinephelus epistictus | 63 | 1 | 89 | 3 | 1 | Low |
| Total Top 20 Species | 7017 | 89 | 89 | 75 | 59 | High |
| Total Top 100 Species | 7844 | 100 | 100 | 71 | 57 | High |

Table 2.9: Top 20 species by volume in Dropline fisheries with % immature fish in the catch in WPP 572 for the most recent 365 days.

| Species | Weight | Weight | Cumulative | Immature | Immature | Risk |
|-----------------------------|--------|--------|------------|----------|----------|----------|
| | MT | % | % Weight | % Number | % Weight | Immature |
| Pristipomoides filamentosus | 640 | 18 | 18 | 95 | 86 | High |
| Aphareus rutilans | 417 | 12 | 31 | 85 | 47 | High |
| Pristipomoides sieboldii | 382 | 11 | 42 | 69 | 52 | High |
| Aprion virescens | 242 | 7 | 49 | 63 | 31 | High |
| Etelis sp. | 170 | 5 | 53 | 41 | 23 | High |
| Etelis radiosus | 166 | 5 | 58 | 90 | 65 | High |
| Pristipomoides typus | 127 | 4 | 62 | 65 | 40 | High |
| Elagatis bipinnulata | 126 | 4 | 66 | 40 | 24 | High |
| Etelis coruscans | 124 | 4 | 69 | 83 | 60 | High |
| Pristipomoides multidens | 108 | 3 | 72 | 64 | 41 | High |
| Lethrinus olivaceus | 94 | 3 | 75 | 8 | 3 | Low |
| Caranx sexfasciatus | 80 | 2 | 77 | 1 | 0 | Low |
| Caranx ignobilis | 78 | 2 | 80 | 6 | 3 | Low |
| Lutjanus timorensis | 66 | 2 | 81 | 47 | 24 | High |
| Epinephelus areolatus | 65 | 2 | 83 | 6 | 1 | Low |
| Pinjalo lewisi | 50 | 1 | 85 | 24 | 11 | Med |
| Erythrocles schlegelii | 47 | 1 | 86 | 63 | 31 | High |
| Cephalopholis sonnerati | 37 | 1 | 87 | 5 | 1 | Low |
| Paracaesio xanthura | 36 | 1 | 88 | 65 | 42 | High |
| Lutjanus rivulatus | 35 | 1 | 89 | 36 | 18 | High |
| Total Top 20 Species | 3089 | 89 | 89 | 68 | 47 | High |
| Total Top 100 Species | 3460 | 100 | 100 | 63 | 46 | High |

Table 2.10: Top 20 species by volume in Longline fisheries with % immature fish in the catch in WPP 572 for the most recent 365 days.

| Species | Weight | Weight | Cumulative | Immature | Immature | Risk |
|---------------------------|--------|--------|------------|----------|----------|----------|
| | MT | % | % Weight | % Number | % Weight | Immature |
| Caranx ignobilis | 145 | 31 | 31 | 1 | 0 | Low |
| Pristipomoides typus | 52 | 11 | 42 | 61 | 34 | High |
| Epinephelus epistictus | 36 | 8 | 49 | 2 | 0 | Low |
| Lethrinus olivaceus | 35 | 7 | 57 | 3 | 1 | Low |
| Aprion virescens | 31 | 7 | 63 | 31 | 14 | High |
| Elagatis bipinnulata | 19 | 4 | 67 | 4 | 2 | Low |
| Aphareus rutilans | 14 | 3 | 70 | 93 | 65 | High |
| Pristipomoides multidens | 14 | 3 | 73 | 58 | 31 | High |
| Caranx sexfasciatus | 14 | 3 | 76 | 2 | 0 | Low |
| Sphyraena putnamae | 10 | 2 | 78 | 84 | 70 | High |
| Carangoides fulvoguttatus | 7 | 1 | 80 | 1 | 0 | Low |
| Lutjanus argentimaculatus | 7 | 1 | 81 | 10 | 4 | Med |
| Lutjanus timorensis | 6 | 1 | 83 | 74 | 43 | High |
| Lutjanus rivulatus | 6 | 1 | 84 | 19 | 6 | Med |
| Hyporthodus octofasciatus | 5 | 1 | 85 | 100 | 100 | High |
| Lutjanus bohar | 5 | 1 | 86 | 22 | 6 | Med |
| Sphyraena forsteri | 5 | 1 | 87 | 1 | 0 | Low |
| Epinephelus areolatus | 5 | 1 | 88 | 5 | 1 | Low |
| Lutjanus malabaricus | 4 | 1 | 89 | 93 | 61 | High |
| Etelis radiosus | 4 | 1 | 90 | 93 | 42 | High |
| Total Top 20 Species | 426 | 90 | 90 | 46 | 14 | High |
| Total Top 100 Species | 474 | 100 | 100 | 43 | 14 | High |

Table 2.11: Top 20 species by volume in Gillnet fisheries with % immature fish in the catch in WPP 572 for the most recent 365 days.

| Species | Weight | Weight | Cumulative | Immature | Immature | Risk |
|-----------------------------|--------|--------|------------|----------|----------|------------------|
| | MT | % | % Weight | % Number | % Weight | ${\bf Immature}$ |
| Aprion virescens | 165 | 24 | 24 | NA | NA | |
| Pristipomoides filamentosus | 113 | 17 | 41 | NA | NA | |
| Aphareus rutilans | 49 | 7 | 48 | NA | NA | |
| Pristipomoides sieboldii | 42 | 6 | 55 | NA | NA | |
| Caranx ignobilis | 25 | 4 | 58 | NA | NA | |
| Pristipomoides typus | 22 | 3 | 62 | NA | NA | |
| Etelis radiosus | 21 | 3 | 65 | NA | NA | |
| Elagatis bipinnulata | 20 | 3 | 68 | NA | NA | |
| Etelis sp. | 18 | 3 | 70 | NA | NA | |
| Lethrinus olivaceus | 17 | 3 | 73 | NA | NA | |
| Pristipomoides multidens | 15 | 2 | 75 | NA | NA | |
| Carangoides fulvoguttatus | 14 | 2 | 77 | NA | NA | |
| Etelis coruscans | 14 | 2 | 79 | NA | NA | |
| Lutjanus timorensis | 13 | 2 | 81 | NA | NA | |
| Epinephelus areolatus | 13 | 2 | 83 | NA | NA | |
| Caranx sexfasciatus | 12 | 2 | 85 | NA | NA | |
| Seriola rivoliana | 11 | 2 | 86 | NA | NA | |
| Lutjanus rivulatus | 9 | 1 | 88 | NA | NA | |
| Cephalopholis sonnerati | 7 | 1 | 89 | NA | NA | |
| Epinephelus epistictus | 5 | 1 | 89 | NA | NA | |
| Total Top 20 Species | 606 | 89 | 89 | NA | NA | NA |
| Total Top 100 Species | 678 | 100 | 100 | NA | NA | NA |

Table 2.12: Top 20 species by volume in Trap fisheries with % immature fish in the catch in WPP 572 for the most recent 365 days.

| Species | Weight | Weight | Cumulative | Immature | Immature | Risk |
|-----------------------------|--------|--------|------------|----------|----------|----------|
| | MT | % | % Weight | % Number | % Weight | Immature |
| Aprion virescens | 155 | 24 | 24 | NA | NA | |
| Pristipomoides filamentosus | 106 | 17 | 41 | NA | NA | |
| Aphareus rutilans | 46 | 7 | 48 | NA | NA | |
| Pristipomoides sieboldii | 40 | 6 | 55 | NA | NA | |
| Caranx ignobilis | 23 | 4 | 58 | NA | NA | |
| Pristipomoides typus | 20 | 3 | 62 | NA | NA | |
| Etelis radiosus | 20 | 3 | 65 | NA | NA | |
| Elagatis bipinnulata | 19 | 3 | 68 | NA | NA | |
| Etelis sp. | 17 | 3 | 70 | NA | NA | |
| Lethrinus olivaceus | 16 | 3 | 73 | NA | NA | |
| Pristipomoides multidens | 14 | 2 | 75 | NA | NA | |
| Carangoides fulvoguttatus | 13 | 2 | 77 | NA | NA | |
| Etelis coruscans | 13 | 2 | 79 | NA | NA | |
| Lutjanus timorensis | 12 | 2 | 81 | NA | NA | |
| Epinephelus areolatus | 12 | 2 | 83 | NA | NA | |
| Caranx sexfasciatus | 11 | 2 | 85 | NA | NA | |
| Seriola rivoliana | 11 | 2 | 86 | NA | NA | |
| Lutjanus rivulatus | 9 | 1 | 88 | NA | NA | |
| Cephalopholis sonnerati | 7 | 1 | 89 | NA | NA | |
| Epinephelus epistictus | 5 | 1 | 89 | NA | NA | |
| Total Top 20 Species | 568 | 89 | 89 | NA | NA | NA |
| Total Top 100 Species | 635 | 100 | 100 | NA | NA | NA |

Table 2.13: Top 20 species by volume in Mixgears fisheries with % immature fish in the catch in WPP 572 for the most recent 365 days.

| Species | Weight | Weight | Cumulative | Immature | Immature | Risk |
|------------------------------|--------|--------|------------|----------|----------|----------|
| | MT | % | % Weight | % Number | % Weight | Immature |
| Aprion virescens | 1321 | 51 | 51 | 96 | 90 | High |
| Pristipomoides filamentosus | 452 | 17 | 68 | 97 | 93 | High |
| Carangoides fulvoguttatus | 113 | 4 | 73 | 46 | 21 | High |
| Seriola rivoliana | 84 | 3 | 76 | 99 | 97 | High |
| Epinephelus areolatus | 53 | 2 | 78 | 3 | 1 | Low |
| Lutjanus timorensis | 52 | 2 | 80 | 38 | 21 | High |
| Lutjanus rivulatus | 50 | 2 | 82 | NA | NA | |
| Elagatis bipinnulata | 46 | 2 | 84 | 52 | 43 | High |
| Aphareus rutilans | 46 | 2 | 85 | 95 | 76 | High |
| Lethrinus olivaceus | 38 | 1 | 87 | 0 | 0 | Low |
| Etelis radiosus | 33 | 1 | 88 | 83 | 56 | High |
| Pristipomoides typus | 30 | 1 | 89 | NA | NA | |
| Cephalopholis sonnerati | 29 | 1 | 90 | 8 | 1 | Low |
| Carangoides coeruleopinnatus | 27 | 1 | 91 | 77 | 62 | High |
| Pristipomoides sieboldii | 25 | 1 | 92 | 27 | 14 | Med |
| Seriola dumerili | 21 | 1 | 93 | NA | NA | |
| Pristipomoides multidens | 19 | 1 | 94 | 52 | 26 | High |
| Caranx sexfasciatus | 19 | 1 | 95 | NA | NA | |
| Caranx ignobilis | 15 | 1 | 95 | NA | NA | |
| Variola albimarginata | 15 | 1 | 96 | 2 | 0 | Low |
| Total Top 20 Species | 2488 | 96 | 96 | 85 | 81 | High |
| Total Top 100 Species | 2598 | 100 | 100 | 83 | 80 | High |

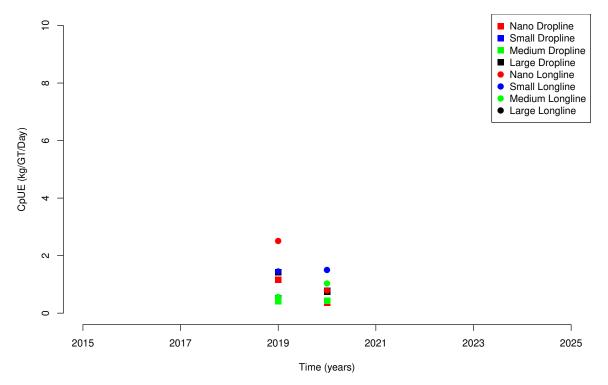


Figure 2.5: Catch per Unit of Effort per calendar year for Aprion virescens in WPP 572 for Dropline and Longline catches by fleet segment. Solid lines and dashed lines for trends in Dropline CpUE and Longline CpUE respectively.

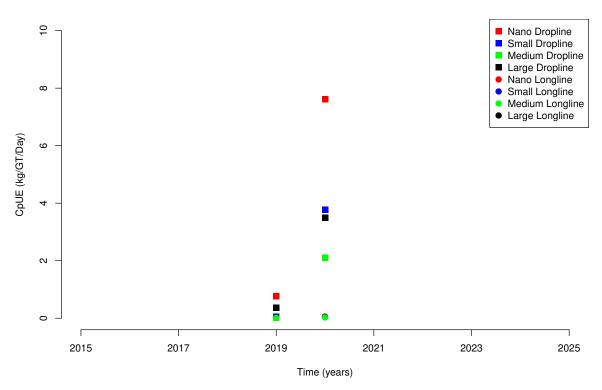


Figure 2.6: Catch per Unit of Effort per calendar year for Pristipomoides filamentosus in WPP 572 for Dropline and Longline catches by fleet segment. Solid lines and dashed lines for trends in Dropline CpUE and Longline CpUE respectively.

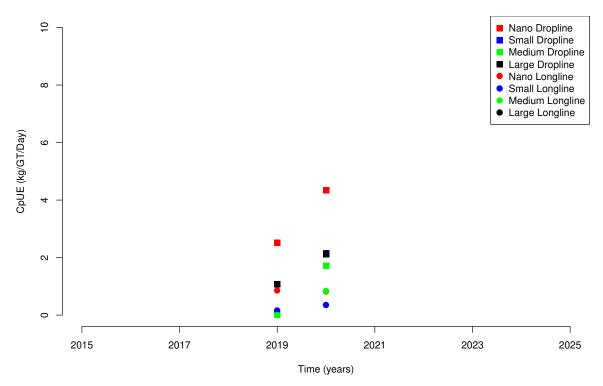


Figure 2.7: Catch per Unit of Effort per calendar year for Aphareus rutilans in WPP 572 for Dropline and Longline catches by fleet segment. Solid lines and dashed lines for trends in Dropline CpUE and Longline CpUE respectively.

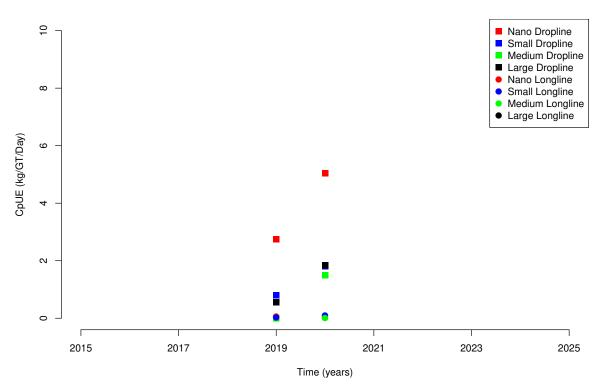


Figure 2.8: Catch per Unit of Effort per calendar year for Pristipomoides sieboldii in WPP 572 for Dropline and Longline catches by fleet segment. Solid lines and dashed lines for trends in Dropline CpUE and Longline CpUE respectively.

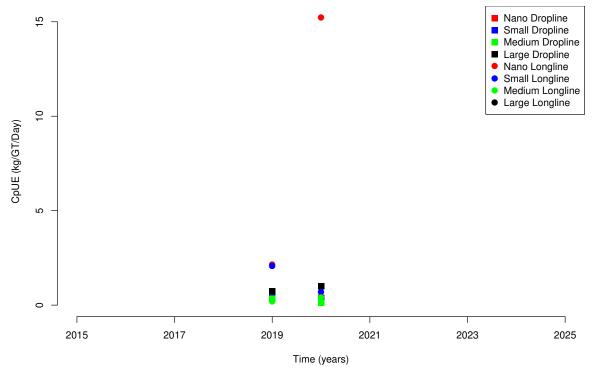


Figure 2.9: Catch per Unit of Effort per calendar year for Caranx ignobilis in WPP 572 for Dropline and Longline catches by fleet segment. Solid lines and dashed lines for trends in Dropline CpUE and Longline CpUE respectively.

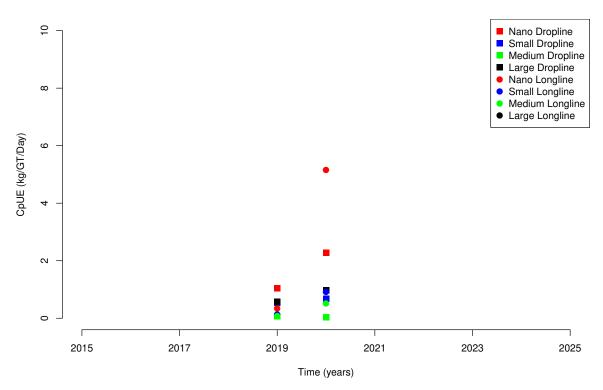


Figure 2.10: Catch per Unit of Effort per calendar year for Pristipomoides typus in WPP 572 for Dropline and Longline catches by fleet segment. Solid lines and dashed lines for trends in Dropline CpUE and Longline CpUE respectively.

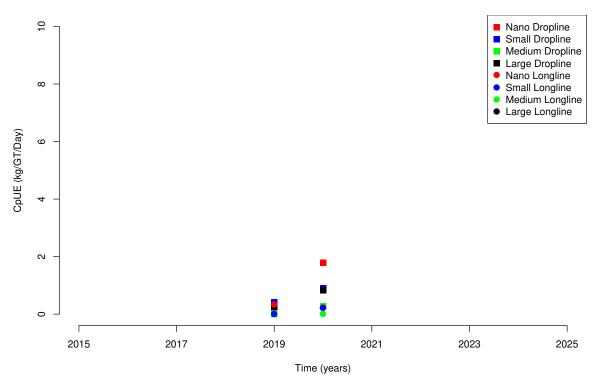


Figure 2.11: Catch per Unit of Effort per calendar year for Etelis radiosus in WPP 572 for Dropline and Longline catches by fleet segment. Solid lines and dashed lines for trends in Dropline CpUE and Longline CpUE respectively.

Table 2.14: Total Number and Gross Tonnage of Snapper Fishing Boats by Main Target WPP, Registration Port, Home District (Kabupaten), Boat Size Category and Type of Fishing Gear. (Nano < 5 GT, Small 5-< 10 GT, Medium 10-30 GT, Large > 30 GT)

| Row | | Registration Port | Home District | Boat Size | Gear | N | Total GT |
|-----------------|--------------|-----------------------------------|------------------------------|------------------------|----------------------|-------------------|-----------------|
| 1 | 571 | Desa Sungai Kuruk III | Aceh Tamiang | Nano | Mixgears | 2 | 6 |
| 2 | 571 | Desa Sungai Kuruk III | Aceh Tamiang | Small | Mixgears | 6 | 34 |
| 3 | 571 | PP. Kuala Cangkoi | Aceh Utara | Nano | Dropline | 1 | 2 |
| 4 | 571 | PP. Kuala Cangkoi | Aceh Utara | Nano | Trap | 5 | 10 |
| 5 | 571 | PP. Pasiran | Kota Sabang | Nano | Dropline | 3 | 4 |
| 6 | 571 | Pangkalan Susu | Langkat | Nano | Mixgears | 38 | 114 |
| 7 | 571 | Pelabuhan Ujung Kampung | Langkat | Medium | Mixgears | 3 | 39 |
| 8 | 571 | Pelabuhan Ujung Kampung | Langkat | Nano | Mixgears | 5 | 23 |
| 9 | 571 | Pelabuhan Ujung Kampung | Langkat | Nano | Trap | 1 | 4 |
| 10 | 571 | Pelabuhan Ujung Kampung | Langkat | Small | Mixgears | 2 | 15 |
| 11 | 571 | PPI. Pangkalan Brandan | Langkat | Medium | Mixgears | 1 | 10 |
| 12 | 571 | PPI. Pangkalan Brandan | Langkat | Nano | Mixgears | 33 | 135 |
| 13 | 571 | PPI. Pangkalan Brandan | Langkat | Small | Mixgears | 7 | 42 |
| 14 | 571 | PP. Ujung Blang | Lhokseumawe | Nano | Longline | 7 | 11 |
| 15 | 571 | Belawan | Medan | Small | Mixgears | 10 | 50 |
| 16 | 571 | Teluk Mengkudu | Serdang Bedagai | Small | Longline | 5 | 48 |
| 17 | 571 | TPI. Sialang Buah | Serdang Bedagai | Small | Longline | 5 | 48 |
| 18 | 572 | Kuala Bubon | Aceh Barat | Medium | Mixgears | 2 | 21 |
| 19 | 572 | Kuala Bubon | Aceh Barat | Small | Mixgears | 2 | 14 |
| 20 | 572 | PP. Meulaboh | Aceh Barat | Nano | Mixgears | 5 | 17 |
| 21 | 572 | PP. Ujoeng Baroh | Aceh Barat | Medium | Mixgears | 1 | 10 |
| 22 | 572 | PP. Ujoeng Baroh | Aceh Barat | Nano | Mixgears | 1 | 3 |
| 23 | 572 | PP. Ujong Baroeh | Aceh Barat | Nano | Mixgears | 3 | 10 |
| 24 | 572 | PP. Ujong Baroeh | Aceh Barat | Small | Dropline | 2 | 13 |
| $\frac{25}{26}$ | 572 | PP. Ujong Baroeh | Aceh Barat | Small | Mixgears | 18 | 107 |
| 26 | 572 | Susoh | Aceh Barat Daya | Medium | Dropline | 1 | 11 |
| 27 | 572 | Susoh | Aceh Barat Daya | Small | Dropline | 2 | $\frac{12}{22}$ |
| 28 | $572 \\ 572$ | Desa Lampuyang | Aceh Besar Aceh Selatan | Nano Nano | Dropline | 15 | 36 |
| 29 30 | 572 | PP. Lhok Bengkuang | Aceh Selatan Aceh Selatan | Small | Mixgears | $\frac{10}{37}$ | 30 236 |
| 30 31 | $572 \\ 572$ | PP. Lhok Bengkuang PP. Lampulo | Banda Aceh | Nano | Mixgears Dropline | 1 | 250 4 |
| $\frac{31}{32}$ | $572 \\ 572$ | PP. Lampulo | Banda Aceh | Nano | Longline | 2 | 6 |
| 33 | 572 | PP. Lampulo | Banda Aceh | Small | Dropline | 8 | 49 |
| 34 | 572 | PP. Lampulo | Banda Aceh | Small | Longline | 1 | 6 |
| 35 | 572 | PPS Lampulo | Banda Aceh | Small | Dropline | 9 | 63 |
| 36 | 572 | PP. Pulau Baai | Bengkulu | Large | Trap | 1 | 31 |
| 37 | 572 | PP. Pulau Baai | Bengkulu | Medium | Dropline | 2 | 34 |
| 38 | 572 | PP. Pulau Baai | Bengkulu | Medium | Gillnet | 7 | 153 |
| 39 | 572 | PP. Pulau Baai | Bengkulu | Medium | Mixgears | 5 | 61 |
| 40 | 572 | PP. Pulau Baai | Bengkulu | Nano | Dropline | 5 | 21 |
| 41 | 572 | PP. Pulau Baai | Bengkulu | Nano | Mixgears | $\frac{\circ}{2}$ | 8 |
| 42 | 572 | PP. Pulau Baai | Bengkulu | Small | Dropline | 23 | 130 |
| 43 | 572 | PP. Pulau Baai | Bengkulu | Small | Gillnet | 1 | 6 |
| 44 | 572 | PP. Pulau Baai | Bengkulu | Small | Mixgears | 2 | 12 |
| 45 | 572 | PP. Muara Angke | Jakarta | Large | Dropline | 1 | 158 |
| 46 | 572 | PP. Sikakap | Kepulauan Mentawai | Nano | Dropline | 1 | 3 |
| 47 | 572 | PP. Tuapejat | Kepulauan Mentawai | Medium | Dropline | 2 | 24 |
| 48 | 572 | PP. Tuapejat | Kepulauan Mentawai | Small | Dropline | 2 | 18 |
| 49 | 572 | PP. Muara Piluk Bakauheni | Lampung | Nano | Longline | 14 | 39 |
| 50 | 572 | PP. Muara Piluk Bakauheni | Lampung | Small | Longline | 1 | 5 |
| 51 | 572 | Botolakha | Nias | Small | Dropline | 25 | 197 |
| 52 | 572 | Helera | Nias | Nano | Mixgears | 13 | 21 |
| 53 | 572 | Helera | Nias | Small | Mixgears | 2 | 11 |
| 54 | 572 | Teluk Dalam | Nias | Nano | Dropline | 5 | 18 |
| 55 | 572 | Muara Padang | Padang | Medium | Dropline | 1 | 12 |
| 56 | 572 | Muara Padang | Padang | Medium | Longline | 1 | 11 |
| 57 | 572 | Muara Padang | Padang | Nano | Dropline | 2 | 7 |
| 58 | 572 | Muara Padang | Padang | Small | Dropline | 12 | 70 |

Table 2.14: Total Number and Gross Tonnage of Snapper Fishing Boats by Main Target WPP, Registration Port, Home District (Kabupaten), Boat Size Category and Type of Fishing Gear. (Nano < 5 GT, Small 5-< 10 GT, Medium 10-30 GT, Large > 30 GT)

| 59 F. Bungus | Row | WPP | Registration Port | Home District | Boat Size | Gear | N | Total GT |
|--|-----|-----|-------------------|---------------|-----------|----------|----|----------|
| 61 572 P.P. Muaro Padang Medium Dropline 2 23 63 572 P.P. Muaro Padang Medium Misgears 2 24 64 572 P.P. Muaro Padang Small Dropline 1 5 65 572 P.P. Muaro Padang Small Mropline 2 19 66 572 P.P. Labuan Pandeglang Small Mropline 2 19 68 572 P.P. Sibolga Sibolga Medium Trap 4 64 70 572 P.P. Sibolga Sibolga Nano Trap 4 64 71 572 P.P. Sibolga Sibolga Small Tropline 2 3 18 72 P.P. Sibolga Sibolga Small Tropline 6 35 18 18 18 18 18 18 18 18 18 18 18 18 | | | PP. Bungus | Padang | Medium | Mixgears | 1 | |
| 62 572 PP. Muaro Padang Medium Mixgears 2 24 63 572 PP. Muaro Padang Small Dropline 1 5 64 572 PP. Muaro Padang Small Longline 2 19 66 572 PP. Muaro Padang Small Longline 2 19 67 572 PP. Labuun Padang Small Mixgears 4 29 68 572 PP. Sibolga Sibolga Nano Dropline 4 14 69 572 PP. Sibolga Sibolga Nano Dropline 4 14 71 572 PP. Sibolga Sibolga Small Dropline 3 18 71 573 Desa Alor Keel Alor Nano Dropline 25 17 4 573 Actoo Akang Nano Dropline 25 17 573 Del Sano <t< td=""><td></td><td></td><td>_</td><td></td><td></td><td></td><td></td><td></td></t<> | | | _ | | | | | |
| 63 572 PP. Musaro Padang Medium Misgears 2 24 65 572 PP. Musaro Padang Small Longline 2 19 66 572 PP. Musaro Padang Small Longline 2 19 67 572 PP. Bubuan Padang Small Dropline 2 29 68 572 PP. Sibolsa Sibolga Mano Dropline 4 64 70 572 PP. Sibolga Sibolga Nano Dropline 1 4 14 70 572 PP. Sibolga Sibolga Small Dropline 3 18 71 573 Desa Alor Kecil Alor Nano Dropline 6 5 573 S73 Desa Alor Kecil Alor Nano Dropline 5 6 6 573 Atapupu Belu Nano Dropline 5 6 75 </td <td></td> <td></td> <td></td> <td>_</td> <td></td> <td></td> <td></td> <td></td> | | | | _ | | | | |
| 64 572 PP. Muaro Padang Small Longline 1 5 66 572 PP. Muaro Padang Small Longline 2 19 66 572 PP. Muaro Padang Small Mixgears 4 29 67 572 PP. Sibolga Sibolga Mano Trap 4 64 69 372 PP. Sibolga Sibolga Nano Dropline 4 14 70 572 PP. Sibolga Sibolga Small Dropline 3 18 71 572 PP. Sibolga Sibolga Small Dropline 3 18 71 573 Desa Alor Keell Alor Nano Dropline 25 57 573 De-Pancer Baryuwangi Nano Dropline 25 57 573 PP. Pancer Baryuwangi Nano Dropline 25 50 75 573 PP. Bape Bima< | | | | <u> </u> | | _ | | |
| 65 572 PP. Muaro Padang Small Mixgears 2 19 66 572 PP. Labuan Padeglang Small Dropline 29 152 67 572 PP. Sibologa Sibolga Mano Dropline 4 64 68 572 PP. Sibologa Sibolga Nano Dropline 4 64 70 572 PP. Sibologa Sibolga Small Dropline 2 47 71 572 PP. Sibologa Sibolga Small Dropline 25 17 74 573 Sra Desa Alor Kecil Alor Nano Dropline 6 53 75 373 PP. Fancer Banyuwanj Nano Dropline 6 6 75 373 PP. Sape Bima Nano Dropline 5 6 753 374 Alexin Dropline 10 20 2 753 375 | | | | | | | | |
| 66 572 PP. Labuan Padang Small Misgears 4 29 68 572 PP. Sibolga Sibolga Medium Trap 4 64 69 572 PP. Sibolga Sibolga Nano Dropline 4 14 69 572 PP. Sibolga Sibolga Small Dropline 3 18 71 572 PP. Sibolga Sibolga Small Dropline 3 18 71 572 PP. Sibolga Sibolga Small Trap 6 35 73 573 Desa Alor Kecil Alor Nano Dropline 25 17 74 573 Belance Badung Nano Dropline 20 56 75 573 PP. Rompo Bima Nano Dropline 30 56 75 573 PP. Rompo Bima Nano Dropline 10 50 50 78 | | | | | | | | |
| 67 572 PP. Labuan Pandeglang Small Dropline 29 152 68 572 PP. Sibolga Sibolga Medium Trap 4 64 69 572 PP. Sibolga Sibolga Nano Trap 12 47 71 572 PP. Sibolga Sibolga Small Dropline 3 18 72 572 PP. Sibolga Sibolga Small Dropline 3 18 72 572 PP. Sibolga Sibolga Small Dropline 25 17 74 573 SrA Developmen Badung Nano Dropline 25 16 75 573 Atapupu Belu Nano Dropline 5 6 76 573 Atapupu Belu Nano Dropline 5 6 77 573 PP. Sape Bima Nano Dropline 5 6 8573 | | | | | | | | |
| 68 572 PP. Sibolga Sibolga Medium Trap 4 14 70 572 PP. Sibolga Sibolga Nano Dropline 4 14 70 572 PP. Sibolga Sibolga Small Dropline 3 18 72 572 PP. Sibolga Sibolga Small Dropline 3 18 73 573 Desa Alor Kecil Alor Nano Dropline 25 17 74 573 Redonganan Badung Nano Dropline 20 306 75 573 PP. Pancer Banyuwangi Nano Dropline 50 30 306 76 573 Arpupu Belu Nano Dropline 50 50 78 573 PP. Rompo Bima Nano Dropline 50 50 80 573 Jetis Gra Alexange Bima Nano Longline 1 <td< td=""><td></td><td></td><td></td><td>_</td><td></td><td></td><td></td><td></td></td<> | | | | _ | | | | |
| 69 572 PP. Shologa Sibolga Nano Dropline 4 14 70 572 PP. Sibolga Sibolga Small Dropline 3 18 71 572 PP. Sibolga Sibolga Small Dropline 3 18 72 572 PP. Sibolga Sibolga Small Trap 6 35 73 573 Desa Alor Kecil Alor Nano Dropline 25 17 74 573 Kedonganan Badung Nano Dropline 30 36 76 573 Atapupu Belu Nano Dropline 50 50 78 573 PP. Rope Bima Nano Dropline 50 50 78 573 PP. Sape Bima Nano Dropline 103 170 79 573 PP. Sape Bima Nano Dropline 10 26 81 573 PP. Sape Bima Nano Longine 12 268 2 573 PP. Sape | | | | | | | | |
| 70 5722 PP. Sibolga Sibolga Nano Trap 12 47 71 572 PP. Sibolga Sibolga Small Dropline 3 18 72 572 PP. Sibolga Sibolga Small Trap 6 35 73 373 Desa Alor Kecil Alor Nano Dropline 26 17 74 573 Desa Alor Kecil Alor Nano Dropline 30 56 75 573 PP. Panere Bandung Nano Dropline 50 50 76 573 Atapupu Beln Nano Dropline 50 50 78 573 PP. Sape Bima Nano Dropline 10 26 80 573 Jetis Gual Medium Dropline 12 268 81 573 Pelabuhan Benoa Denpasar Medium Dropline 12 268 82 | | | | | | | | |
| 71 572 PP. Sibolga Sibolga Small Trap 3 73 573 Desa Alor Kecil Alor Nano Dropline 25 17 74 573 Kedonganan Badung Nano Dropline 25 17 75 573 PP. Pencer Banyuwangi Nano Dropline 50 56 75 573 PP. Rompo Bima Nano Dropline 50 50 78 573 PP. Sape Bima Nano Dropline 50 50 78 573 PP. Sape Bima Nano Dropline 10 20 26 81 573 PP. Sape Bima Nano Longtine 30 26 81 573 Pelabuhan Benoa Denpasar Medium Dropline 12 22 84 573 PP. Scroadu Dompu Nano Longtine 1 22 85 573 </td <td></td> <td></td> <td></td> <td></td> <td></td> <td>_</td> <td></td> <td></td> | | | | | | _ | | |
| 72 572 PP. Sibolga Sibolga Small Trap 6 35 73 573 Desa Alor Kecil Alor Nano Dropline 25 17 74 573 Kedonganan Badung Nano Dropline 30 36 75 573 PP. Panece Banyuwangi Nano Dropline 50 50 76 573 PP. Rompo Bima Nano Dropline 50 50 78 573 PP. Sape Bima Nano Dropline 10 267 80 573 Jetis Cilacap Nano Longline 30 26 81 573 Jelabuhan Benoa Denpasar Medium Dropline 12 226 82 573 Pelabuhan Benoa Denpasar Medium Dropline 1 27 83 573 PP. Soroadu Dompu Nano Longline 11 6 85 | | | | | | _ | | |
| 73 573 Desa Alor Kecil Alor Nano Dropline 25 17 74 573 P.P. Pancer Banyuwangi Nano Dropline 30 56 75 573 P.P. Pancer Banyuwangi Nano Dropline 50 50 76 573 P.P. Sape Bima Nano Dropline 50 50 78 573 P.P. Sape Bima Nano Dropline 10 26 80 573 P.P. Sape Bima Nano Longline 20 26 81 573 P.P. Sape Bima Nano Longline 20 26 81 573 Pelabuhan Benoa Denpasar Medium Dropline 1 27 15 5 573 P.P. Soroadu Dompu Nano Longline 2 27 83 573 P.P. Soroadu Dompu Nano Longline 1 22 26 85 573 | | | | | | | | |
| 74 573 Kedonganan Baduug Nano Mixgears 30 36 75 573 P.P. Pancer Banyuwangi Nano Dropline 5 6 76 573 Atapupu Belu Nano Dropline 5 6 77 573 P.P. Rompo Bima Nano Dropline 50 50 78 573 P.P. Sape Bima Nano Mropline 12 26 80 573 Jetis Cilacap Nano Longline 30 26 81 573 Pelabuhan Benoa Denpasar Medium Longline 1 27 84 573 P.P. Soroadu Dompu Nano Dropline 1 22 84 573 P.P. Soroadu Dompu Nano Longline 1 2 85 573 P.P. Soroadu Dompu Nano Longline 1 2 85 573 | | | = | _ | | | | |
| 75 573 PP. Pancer Banyuwangi Nano Dropline 300 306 76 573 Atapupu Belu Nano Dropline 5 6 77 573 PP. Sape Bima Nano Dropline 103 170 80 573 PP. Sape Bima Nano Dropline 102 267 80 573 Jets Cilacap Nano Mixgears 109 267 81 573 Pelabuhan Benoa Denpasar Medium Dropline 12 268 81 573 Pelabuhan Benoa Denpasar Medium Dropline 27 15 84 573 PP. Soroadu Dompu Nano Longline 21 22 84 573 PP. Soroadu Dompu Nano Longline 21 46 86 573 PP. Soroadu Dompu Nano Longline 12 42 87 | | | | | | | | |
| 76 573 Atapupu Belu Nano Dropline 5 6 77 573 PP. Sape Bima Nano Dropline 13 170 79 573 PP. Sape Bima Nano Longline 30 26 81 573 PP. Sape Bima Nano Longline 30 26 81 573 Pelabuhan Benoa Denpasar Medium Dropline 12 268 82 573 PP. Soroadu Dompu Mano Longline 1 27 84 573 PP. Soroadu Dompu Nano Longline 1 27 15 85 573 PP. Soroadu Dompu Nano Longline 20 40 85 573 PP. Soroadu Dompu Nano Longline 20 40 85 573 PP. Soroadu Dompu Nano Longline 12 20 85 | | | | | | _ | | |
| 77 573 PP. Sape Bima Nano Dropline 50 50 78 573 PP. Sape Bima Nano Dropline 103 170 79 573 PP. Sape Bima Nano Longline 30 26 80 573 Pelabuhan Benoa Denpasar Medium Dropline 12 268 82 573 Pelabuhan Benoa Denpasar Medium Dropline 1 27 83 573 PP. Fenau Kupang Denpasar Medium Dropline 1 27 84 573 PP. Soroadu Dompu Nano Longline 1 6 85 573 PP. Soroadu Dompu Nano Longline 15 16 86 573 PP. Soroadu Dompu Nano Longline 15 16 85 573 PP. Mayangan Medium Dropline 1 27 15 89 | | | | | | | | |
| 78 573 PP. Sape Bima Nano Dropline 103 170 79 573 PP. Sape Bima Nano Mixgears 109 267 80 573 Jetis Cilacap Nano Mixgears 109 268 81 573 Pelabuhan Benoa Denpasar Medium Dropline 12 268 82 573 PP. Tenau Kupang Denpasar Medium Longline 1 27 84 573 PP. Soroadu Dompu Nano Longline 27 15 85 573 PP. Soroadu Dompu Nano Longline 21 40 86 573 Pengambengan Jembrana Nano Longline 15 16 87 573 Pen Kuning Jembrana Nano Longline 1 27 88 573 Pelabuhan Benoa Kupang Medium Dropline 1 27 <td< td=""><td></td><td></td><td></td><td></td><td></td><td></td><td></td><td></td></td<> | | | | | | | | |
| 79 573 P.Sape Bima Nano Mixgears 109 267 80 573 Jetis Cilacap Nano Longline 30 26 81 573 Pelabuhan Benoa Denpasar Medium Longline 1 27 83 573 PP. Tenau Kupang Denpasar Medium Dropline 1 27 84 573 PP. Soroadu Dompu Nano Longline 1 6 85 573 PP. Soroadu Dompu Nano Longline 1 6 86 573 Pengambenga Jembrana Nano Longline 15 16 85 573 Penkuning Jembrana Nano Longline 1 27 86 573 Penkuning Kupang Medium Dropline 1 27 88 573 PP. Oeba Kupang Kupang Medium Dropline 1 29 95 | | | | | | | | |
| 80 573 Jetis Cilacap Nano Longline 30 26 81 573 Pelabuhan Benoa Denpasar Medium Dropline 12 268 82 573 PP. Tenau Kupang Denpasar Medium Dropline 1 22 83 573 PP. Soroadu Dompu Nano Dropline 27 15 84 573 PP. Soroadu Dompu Nano Longline 10 6 85 573 PP. Soroadu Dompu Nano Longline 11 6 86 573 Pengambengan Jembrana Nano Longline 10 126 86 573 Pengambengan Jembrana Nano Longline 15 126 40 87 573 Pek Kuning Jembrana Nano Longline 15 126 42 42 12 12 12 12 12 12 12 12 | | | • | | | | | |
| 81 573 Pelabuhan Benoa Denpasar Medium Dropline 12 268 82 573 Pelabuhan Benoa Denpasar Medium Longline 1 27 84 573 PP. Soroadu Dompu Nano Dropline 27 15 85 573 PP. Soroadu Dompu Nano Longline 20 40 87 573 PP. Soroadu Dompu Nano Longline 21 6 86 573 Pengambengan Jembrana Nano Longline 11 6 88 573 Pelabuhan Benoa Kupang Medium Dropline 1 27 88 573 PP. Abauhan Benoa Kupang Medium Longline 1 29 90 573 PP. Oeba Kupang Kupang Medium Longline 1 29 90 573 PP. Tenau Kupang Kupang Medium Dropline 2 48 <td></td> <td></td> <td>_</td> <td></td> <td></td> <td></td> <td></td> <td></td> | | | _ | | | | | |
| 82 573 Pelabuhan Benoa Denpasar Medium Medium Dropline 1 27 83 573 PP. Tenau Kupang Denpasar Medium Dropline 1 22 84 573 PP. Soroadu Dompu Nano Longline 20 40 85 573 PP. Soroadu Dompu Nano Longline 20 40 86 573 PP. Soroadu Jembrana Nano Longline 10 40 87 573 Yeh Kuning Jembrana Nano Longline 10 126 88 573 Pelabuhan Benoa Kupang Medium Dropline 1 27 89 573 PP. Mayangan Kupang Medium Dropline 1 29 95 573 PP. Tenau Kupang Kupang Medium Dropline 2 48 92 573 PP. Tenau Kupang Kupang Medium Dropline 6 22 94 </td <td></td> <td></td> <td></td> <td></td> <td></td> <td>_</td> <td></td> <td></td> | | | | | | _ | | |
| 83 573 PP. Tenau Kupang Denpasar Medium Dropline 1 22 84 573 PP. Soroadu Dompu Nano Dropline 27 15 85 573 PP. Soroadu Dompu Nano Longline 10 40 86 573 Pengambengan Jembrana Nano Longline 150 40 87 573 Pela Kuning Jembrana Nano Longline 12 27 89 573 Pelabuhan Benoa Kupang Medium Dropline 1 29 90 573 PP. Mayangan Kupang Medium Dropline 1 29 90 573 PP. Deba Kupang Kupang Medium Dropline 2 48 93 573 PP. Tenau Kupang Kupang Medium Longline 2 48 93 573 PP. Tenau Kupang Kupang Small Dropline 6 22 | | | | | | | | |
| 84 573 PP. Soroadu Dompu Nano Dropline 27 15 85 573 PP. Soroadu Dompu Nano Longline 11 6 86 573 Pengambengan Jembrana Nano Longline 150 126 88 573 Pelabuhan Benoa Kupang Medium Dropline 1 27 89 573 PP. Mayangan Kupang Medium Longline 1 29 90 573 PP. Mayangan Kupang Medium Dropline 5 5 91 573 PP. Tenau Kupang Kupang Medium Dropline 2 48 92 573 PP. Tenau Kupang Kupang Medium Dropline 2 48 92 573 PP. Tenau Kupang Kupang Mano Dropline 6 22 94 573 PP. Tenau Kupang Kupang Nano Dropline 1 29 | | | | | | | | |
| 85 573 PP. Soroadu Dompu Nano Longline 11 6 86 573 Pengambengan Jembrana Nano Longline 150 126 87 573 Yeh Kuning Jembrana Nano Longline 150 126 88 573 Pelabuhan Benoa Kupang Medium Longline 1 27 89 573 PP. Mayangan Kupang Medium Longline 1 29 90 573 PP. Oeba Kupang Kupang Medium Dropline 2 48 91 573 PP. Tenau Kupang Kupang Medium Longline 2 48 93 573 PP. Tenau Kupang Kupang Medium Longline 2 48 93 573 PP. Tenau Kupang Kupang Mano Dropline 2 14 95 573 PP. Tenau Kupang Kupang Nano Dropline 2 174 < | | | | - | | - | | |
| 86 573 Pengambengan Jembrana Nano Longline 20 40 87 573 Yeh Kuning Jembrana Nano Longline 150 126 88 573 Pelabuhan Benoa Kupang Medium Dropline 1 27 89 573 PP. Mayangan Kupang Medium Dropline 1 29 90 573 PP. Oeba Kupang Kupang Medium Dropline 5 5 91 573 PP. Tenau Kupang Kupang Medium Dropline 21 365 92 573 PP. Tenau Kupang Kupang Medium Longline 2 48 93 573 PP. Tenau Kupang Kupang Nano Dropline 6 22 94 573 PP. Tenau Kupang Kupang Nano Dropline 21 174 95 573 Desa waijarang Lembata Nano Dropline 21 2 | | | | - | | | | |
| 87 573 Yeh Kuning Jembrana Nano Longline 150 126 88 573 Pelabuhan Benoa Kupang Medium Dropline 1 27 89 573 PP. Mayangan Kupang Medium Longline 1 29 90 573 PP. Oeba Kupang Kupang Nano Dropline 5 5 91 573 PP. Tenau Kupang Kupang Medium Dropline 21 365 92 573 PP. Tenau Kupang Kupang Nano Dropline 2 48 93 573 PP. Tenau Kupang Kupang Nano Dropline 6 22 94 573 PP. Tenau Kupang Kupang Nano Dropline 20 14 95 573 Tablolong Kupang Kupang Nano Dropline 20 14 96 573 Desa waijarang Lembata Nano Dropline 20 14 | | | | | | | | |
| 88 573 Pelabuhan Benoa Kupang Medium Longline 1 27 89 573 PP. Mayangan Kupang Medium Longline 1 29 90 573 PP. Oeba Kupang Kupang Nano Dropline 5 5 91 573 PP. Tenau Kupang Kupang Medium Longline 2 48 93 573 PP. Tenau Kupang Kupang Nano Dropline 6 22 94 573 PP. Tenau Kupang Kupang Nano Dropline 6 22 174 95 573 Tablolong Kupang Kupang Nano Dropline 20 14 97 573 Tabolango Lembata Nano Dropline 20 14 98 573 PP. Tanjung Luar Lombok Timur Nano Dropline 30 30 99 573 PP. Tanjung Luar Lombok Timur Small Dropline 1 9 | | | | | | | | |
| 89 573 PP. Mayangan Kupang Medium Longline 1 29 90 573 PP. Oeba Kupang Kupang Nano Dropline 5 5 91 573 PP. Tenau Kupang Kupang Medium Dropline 21 365 92 573 PP. Tenau Kupang Kupang Medium Longline 2 48 93 573 PP. Tenau Kupang Kupang Nano Dropline 6 22 94 573 PP. Tenau Kupang Kupang Nano Dropline 6 22 94 573 PP. Tenau Kupang Kupang Nano Dropline 22 174 95 573 Tablolong Kupang Kupang Nano Dropline 20 14 95 573 Tablolong Kupang Lembata Nano Dropline 20 14 95 573 TPAnjung Luar Lombok Timur Nano Dropline 30 3 | | | 9 | | | _ | | |
| 90 573 PP. Oeba Kupang Kupang Nano Dropline 5 5 91 573 PP. Tenau Kupang Kupang Medium Dropline 21 365 92 573 PP. Tenau Kupang Kupang Medium Longline 2 48 93 573 PP. Tenau Kupang Kupang Nano Dropline 6 22 94 573 PP. Tenau Kupang Kupang Nano Dropline 22 174 95 573 PP. Tenau Kupang Kupang Nano Dropline 20 14 95 573 Posa waijarang Lembata Nano Dropline 20 14 97 573 Tapolango Lembata Nano Dropline 20 14 98 573 PP. Tanjung Luar Lombok Timur Nano Dropline 30 30 100 573 PP. Tanjung Luar Lombok Timur Small Dropline 11 | | | | | | | | |
| 91 573 PP. Tenau Kupang Kupang Medium Dropline 21 365 92 573 PP. Tenau Kupang Kupang Medium Longline 2 48 93 573 PP. Tenau Kupang Kupang Nano Dropline 62 22 94 573 PP. Tenau Kupang Kupang Small Dropline 62 174 95 573 Tablolong Kupang Kupang Nano Dropline 11 22 96 573 Desa waijarang Lembata Nano Dropline 20 14 97 573 Tapolango Lembata Nano Dropline 20 14 98 573 PP. Tanjung Luar Lombok Timur Nano Dropline 30 30 99 573 PP. Tanjung Luar Lombok Timur Nano Dropline 1 9 101 573 PP. Tanjung Luar Lombok Timur Small Dropline 1 <td></td> <td></td> <td></td> <td></td> <td></td> <td></td> <td></td> <td></td> | | | | | | | | |
| 92 573 PP. Tenau Kupang Kupang Medium Longline 2 48 93 573 PP. Tenau Kupang Kupang Nano Dropline 6 22 94 573 PP. Tenau Kupang Kupang Small Dropline 22 174 95 573 Tablolong Kupang Kupang Nano Dropline 22 174 96 573 Desa waijarang Lembata Nano Dropline 20 14 97 573 Tapolango Lembata Nano Dropline 20 14 98 573 PP. Tanjung Luar Lombok Timur Nano Dropline 30 30 99 573 PP. Tanjung Luar Lombok Timur Nano Longline 50 70 100 573 PP. Tanjung Luar Lombok Timur Small Dropline 1 9 101 573 PP. Lanjung Luar Lombok Timur Small Dropline | | | | | | | | |
| 93 573 PP. Tenau Kupang Kupang Nano Dropline 6 22 94 573 PP. Tenau Kupang Kupang Small Dropline 22 174 95 573 Tablolong Kupang Kupang Nano Dropline 11 22 96 573 Desa waijarang Lembata Nano Dropline 20 14 98 573 Tapolango Lembata Nano Mixgears 20 14 98 573 PP. Tanjung Luar Lombok Timur Nano Dropline 30 30 99 573 PP. Tanjung Luar Lombok Timur Small Dropline 1 9 101 573 PP. Tanjung Luar Lombok Timur Small Dropline 1 9 101 573 PP. Tanjung Luar Lombok Timur Small Dropline 1 9 101 573 PP. Canjung Luar Lombok Timur Small Dropline < | | | | | | | | |
| 94 573 PP. Tenau Kupang Kupang Small Dropline 22 174 95 573 Tablolong Kupang Kupang Nano Dropline 11 22 96 573 Desa waijarang Lembata Nano Dropline 20 14 97 573 Tapolango Lembata Nano Mixgears 20 14 98 573 PP. Tanjung Luar Lombok Timur Nano Dropline 30 30 99 573 PP. Tanjung Luar Lombok Timur Small Dropline 1 9 101 573 PP. Tanjung Luar Lombok Timur Small Dropline 1 9 101 573 PP. Tanjung Luar Lombok Timur Small Dropline 1 9 101 573 PP. Tanjung Luar Lombok Timur Small Dropline 1 9 101 573 PP. Cikidang Pangandara Nano Dropline < | | | | | | | | |
| 95 573 Tablolong Kupang Kupang Nano Dropline 11 22 96 573 Desa waijarang Lembata Nano Dropline 20 14 97 573 Tapolango Lembata Nano Mixgears 20 14 98 573 PP. Tanjung Luar Lombok Timur Nano Dropline 30 30 99 573 PP. Tanjung Luar Lombok Timur Nano Longline 50 70 100 573 PP. Tanjung Luar Lombok Timur Small Dropline 1 9 101 573 PP. Tanjung Luar Lombok Timur Small Dropline 1 9 101 573 PP. Tanjung Luar Lombok Timur Small Dropline 1 9 101 573 PP. Tanjung Luar Lombok Timur Small Dropline 1 9 101 573 PP. Cikidang Pangandaran Nano Dropline | | | | | | | | |
| 96 573 Desa waijarang Lembata Nano Dropline 20 14 97 573 Tapolango Lembata Nano Mixgears 20 14 98 573 PP. Tanjung Luar Lombok Timur Nano Dropline 30 30 99 573 PP. Tanjung Luar Lombok Timur Small Dropline 1 9 101 573 PP. Tanjung Luar Lombok Timur Small Dropline 1 9 101 573 PP. Tanjung Luar Lombok Timur Small Dropline 1 9 101 573 PP. Tanjung Luar Lombok Timur Small Dropline 1 9 101 573 PP. Ianjung Luar Lombok Timur Small Dropline 1 9 102 573 TPI Kampung Ujung Manggarai Barat Nano Dropline 60 74 103 573 PP. Cikidang Pangandaran Nano Droplin | | | | | | | | |
| 97573TapolangoLembataNanoMixgears201498573PP. Tanjung LuarLombok TimurNanoDropline303099573PP. Tanjung LuarLombok TimurNanoLongline5070100573PP. Tanjung LuarLombok TimurSmallDropline19101573Pulau MaringkikLombok TimurSmallDropline1193102573TPI Kampung UjungManggarai BaratNanoDropline6074103573PP CikidangPangandaranSmallGillnet850104573PP. CikidangPangandaranNanoGillnet313105573Batutua RoteRoteNanoDropline88106573Oesely RoteRoteNanoDropline11107573Papela DaratRoteNanoDropline99108573Papela TanjungRoteNanoDropline99109573RoteRoteNanoDropline47100573SukabumiSukabumiNanoDropline5050111573WiniTimor Tengah UtaraNanoDropline712112711PP Baturusa Pangkal BatamBangkaSmallDropline16114711PP. SungailiatBangka< | | | | | | | | |
| 98573PP. Tanjung LuarLombok TimurNanoDropline303099573PP. Tanjung LuarLombok TimurNanoLongline5070100573PP. Tanjung LuarLombok TimurSmallDropline19101573Pulau MaringkikLombok TimurSmallDropline1193102573TPI Kampung UjungManggarai BaratNanoDropline6074103573PP CikidangPangandaranSmallGillnet850104573PP. CikidangPangandaranNanoGillnet313105573Batutua RoteRoteNanoDropline88106573Oesely RoteRoteNanoDropline11107573Papela DaratRoteNanoDropline99108573Papela TanjungRoteNanoDropline99109573RoteRoteNanoDropline99109573RoteRoteNanoDropline47110573SukabumiSukabumiNanoDropline712111573WiniTimor Tengah UtaraNanoDropline712112711PP Baturusa Pangkal BatamBangkaSmallDropline16114711PP. SungailiatBangkaSm | | | | | | | | |
| 99 573 PP. Tanjung Luar Lombok Timur Nano Longline 50 70 100 573 PP. Tanjung Luar Lombok Timur Small Dropline 1 9 101 573 Pulau Maringkik Lombok Timur Small Dropline 11 93 102 573 TPI Kampung Ujung Manggarai Barat Nano Dropline 60 74 103 573 PP. Cikidang Pangandaran Small Gillnet 8 50 104 573 PP. Cikidang Pangandaran Nano Gillnet 3 13 105 573 Batutua Rote Rote Nano Dropline 8 8 106 573 Oesely Rote Rote Nano Dropline 1 1 107 573 Papela Darat Rote Nano Dropline 9 9 108 573 Papela Tanjung Rote Nano Dropline 9 9 109 573 Rote Rote Nano Dropline 9 9 109 573 Rote Rote Nano Dropline 4 7 110 573 Sukabumi Sukabumi Nano Dropline 50 50 111 573 Wini Timor Tengah Utara Nano Dropline 7 12 112 711 PP Baturusa Pangkal Batam Bangka Small Trap 4 24 113 711 PP. Sungailiat Bangka Small Dropline 1 6 114 711 PP. Sungailiat Bangka Small Gillnet 11 67 115 711 PP. Sungailiat Bangka Small Mixgears 2 12 | | | | | | | | |
| 100573PP. Tanjung LuarLombok TimurSmallDropline19101573Pulau MaringkikLombok TimurSmallDropline1193102573TPI Kampung UjungManggarai BaratNanoDropline6074103573PP CikidangPangandaranSmallGillnet850104573PP. CikidangPangandaranNanoGillnet313105573Batutua RoteRoteNanoDropline88106573Oesely RoteRoteNanoDropline99108573Papela DaratRoteNanoDropline99108573Papela TanjungRoteNanoDropline99109573RoteRoteNanoDropline47110573SukabumiSukabumiNanoDropline5050111573WiniTimor Tengah UtaraNanoDropline712112711PP Baturusa Pangkal BatamBangkaSmallTrap424113711PP. SungailiatBangkaSmallGillnet1167115711PP. SungailiatBangkaSmallMixgears212 | | | | | | | | |
| 101573Pulau MaringkikLombok TimurSmallDropline1193102573TPI Kampung UjungManggarai BaratNanoDropline6074103573PP CikidangPangandaranSmallGillnet850104573PP. CikidangPangandaranNanoGillnet313105573Batutua RoteRoteNanoDropline88106573Oesely RoteRoteNanoDropline11107573Papela DaratRoteNanoDropline99108573Papela TanjungRoteNanoDropline99109573RoteRoteNanoDropline47110573SukabumiSukabumiNanoDropline5050111573WiniTimor Tengah UtaraNanoDropline712112711PP Baturusa Pangkal BatamBangkaSmallTrap424113711PP. SungailiatBangkaSmallGillnet1167115711PP. SungailiatBangkaSmallMixgears212 | | | | | | | | |
| 102573TPI Kampung UjungManggarai BaratNanoDropline6074103573PP CikidangPangandaranSmallGillnet850104573PP. CikidangPangandaranNanoGillnet313105573Batutua RoteRoteNanoDropline88106573Oesely RoteRoteNanoDropline11107573Papela DaratRoteNanoDropline99108573Papela TanjungRoteNanoDropline99109573RoteRoteNanoDropline47110573SukabumiSukabumiNanoDropline5050111573WiniTimor Tengah UtaraNanoDropline712112711PP Baturusa Pangkal BatamBangkaSmallTrap424113711PP. SungailiatBangkaSmallDropline16114711PP. SungailiatBangkaSmallGillnet1167115711PP. SungailiatBangkaSmallMixgears212 | | | | | | | | |
| 103573PP CikidangPangandaranSmallGillnet850104573PP. CikidangPangandaranNanoGillnet313105573Batutua RoteRoteNanoDropline88106573Oesely RoteRoteNanoDropline11107573Papela DaratRoteNanoDropline99108573Papela TanjungRoteNanoDropline99109573RoteRoteNanoDropline47110573SukabumiSukabumiNanoDropline5050111573WiniTimor Tengah UtaraNanoDropline712112711PP Baturusa Pangkal BatamBangkaSmallTrap424113711PP. SungailiatBangkaSmallDropline16114711PP. SungailiatBangkaSmallGillnet1167115711PP. SungailiatBangkaSmallMixgears212 | | | | | | | | |
| 104573PP. CikidangPangandaranNanoGillnet313105573Batutua RoteRoteNanoDropline88106573Oesely RoteRoteNanoDropline11107573Papela DaratRoteNanoDropline99108573Papela TanjungRoteNanoDropline99109573RoteRoteNanoDropline47110573SukabumiSukabumiNanoDropline5050111573WiniTimor Tengah UtaraNanoDropline712112711PP Baturusa Pangkal BatamBangkaSmallTrap424113711PP. SungailiatBangkaSmallDropline16114711PP. SungailiatBangkaSmallGillnet1167115711PP. SungailiatBangkaSmallMixgears212 | | | | | | | | |
| 105573Batutua RoteRoteNanoDropline88106573Oesely RoteRoteNanoDropline11107573Papela DaratRoteNanoDropline99108573Papela TanjungRoteNanoDropline99109573RoteRoteNanoDropline47110573SukabumiSukabumiNanoDropline5050111573WiniTimor Tengah UtaraNanoDropline712112711PP Baturusa Pangkal BatamBangkaSmallTrap424113711PP. SungailiatBangkaSmallDropline16114711PP. SungailiatBangkaSmallGillnet1167115711PP. SungailiatBangkaSmallMixgears212 | | | | 9 | | | | |
| 106573Oesely RoteRoteNanoDropline11107573Papela DaratRoteNanoDropline99108573Papela TanjungRoteNanoDropline99109573RoteRoteNanoDropline47110573SukabumiSukabumiNanoDropline5050111573WiniTimor Tengah UtaraNanoDropline712112711PP Baturusa Pangkal BatamBangkaSmallTrap424113711PP. SungailiatBangkaSmallDropline16114711PP. SungailiatBangkaSmallGillnet1167115711PP. SungailiatBangkaSmallMixgears212 | | | | _ | | | | |
| 107573Papela DaratRoteNanoDropline99108573Papela TanjungRoteNanoDropline99109573RoteRoteNanoDropline47110573SukabumiSukabumiNanoDropline5050111573WiniTimor Tengah UtaraNanoDropline712112711PP Baturusa Pangkal BatamBangkaSmallTrap424113711PP. SungailiatBangkaSmallDropline16114711PP. SungailiatBangkaSmallGillnet1167115711PP. SungailiatBangkaSmallMixgears212 | | | | | | | | |
| 108573Papela TanjungRoteNanoDropline99109573RoteRoteNanoDropline47110573SukabumiSukabumiNanoDropline5050111573WiniTimor Tengah UtaraNanoDropline712112711PP Baturusa Pangkal BatamBangkaSmallTrap424113711PP. SungailiatBangkaSmallDropline16114711PP. SungailiatBangkaSmallGillnet1167115711PP. SungailiatBangkaSmallMixgears212 | | | | | | | | |
| 109573RoteRoteNanoDropline47110573SukabumiSukabumiNanoDropline5050111573WiniTimor Tengah UtaraNanoDropline712112711PP Baturusa Pangkal BatamBangkaSmallTrap424113711PP. SungailiatBangkaSmallDropline16114711PP. SungailiatBangkaSmallGillnet1167115711PP. SungailiatBangkaSmallMixgears212 | | | = | | | | | |
| 110573SukabumiSukabumiNanoDropline5050111573WiniTimor Tengah UtaraNanoDropline712112711PP Baturusa Pangkal BatamBangkaSmallTrap424113711PP. SungailiatBangkaSmallDropline16114711PP. SungailiatBangkaSmallGillnet1167115711PP. SungailiatBangkaSmallMixgears212 | | | | | | _ | | |
| 111573WiniTimor Tengah UtaraNanoDropline712112711PP Baturusa Pangkal BatamBangkaSmallTrap424113711PP. SungailiatBangkaSmallDropline16114711PP. SungailiatBangkaSmallGillnet1167115711PP. SungailiatBangkaSmallMixgears212 | | | | | | | | |
| 112711PP Baturusa Pangkal BatamBangkaSmallTrap424113711PP. SungailiatBangkaSmallDropline16114711PP. SungailiatBangkaSmallGillnet1167115711PP. SungailiatBangkaSmallMixgears212 | | | | | | Dropline | 50 | |
| 113711PP. SungailiatBangkaSmallDropline16114711PP. SungailiatBangkaSmallGillnet1167115711PP. SungailiatBangkaSmallMixgears212 | | | | | | | | |
| 114711PP. SungailiatBangkaSmallGillnet1167115711PP. SungailiatBangkaSmallMixgears212 | | | _ | _ | | _ | 4 | |
| 115 711 PP. Sungailiat Bangka Small Mixgears 2 12 | | | | | | _ | | |
| | | | | | | | | |
| 116 711 PP. Sungailiat Bangka Small Trap 1 6 | | | | | | _ | | |
| | 116 | 711 | PP. Sungailiat | Bangka | Small | Trap | 1 | 6 |

Table 2.14: Total Number and Gross Tonnage of Snapper Fishing Boats by Main Target WPP, Registration Port, Home District (Kabupaten), Boat Size Category and Type of Fishing Gear. (Nano < 5 GT, Small 5-< 10 GT, Medium 10-30 GT, Large > 30 GT)

| Row | WPP | Registration Port | Home District | Boat Size | | N | Total GT |
|-------------------|--------------|------------------------------|-------------------|------------------------|----------------------|---------|------------|
| 117 | 711 | Batam | Batam | Large | Trap | 1 | 34 |
| 118 | 711 | Batam | Batam | Medium | Trap | 2 | 56 |
| 119 | 711 | Batam | Batam | Small | Dropline | 2 | 12 |
| 120 | 711 | Batam | Batam | Small | Trap | 2 | 13 |
| 121 | 711 | PP. Tanjung Pandan | Belitung | Medium | Mixgears | 2 | 36 |
| 122 | 711 | PP. Tanjung Pandan | Belitung | Medium | Trap | 3 | 63 |
| 123 | 711 | PP. Tanjung Pandan | Belitung | Nano | Dropline | 77 | 157 |
| 124 | 711 | PP. Tanjung Pandan | Belitung | Nano | Mixgears | 75 | 225 |
| 125 | 711 | PP. Tanjung Pandan | Belitung | Nano | Trap | 20 | 71 |
| 126 | 711 | PP. Tanjung Pandan | Belitung | Small | Dropline | 5 | 27 |
| 127 | 711 | PP. Tanjung Pandan | Belitung | Small | Gillnet | 3 | 16 |
| 128 | 711 | PP. Tanjung Pandan | Belitung | Small | Longline | 2 | 11 |
| 129 | 711 | PP. Tanjung Pandan | Belitung | Small | Mixgears | 10 | 65 |
| 130 | 711 | PP. Tanjung Pandan | Belitung | Small | Trap | 46 | 248 |
| 131 | 711 | PP. Manggar Belitung Timur | Belitung Timur | Medium | Dropline | 2 | 21 |
| 132 | 711 | PP. Manggar Belitung Timur | Belitung Timur | Medium | Mixgears | 1 | 20 |
| 133 | 711 | PP. Manggar Belitung Timur | Belitung Timur | Nano | Dropline | 3 | 11 |
| 134 | 711 | PP. Manggar Belitung Timur | Belitung Timur | Nano | Mixgears | 1 | 4 |
| 135 | 711 | PP. Manggar Belitung Timur | Belitung Timur | Small | Dropline | 4 | 22 |
| 136 | 711 | PP. Manggar Belitung Timur | Belitung Timur | Small | Mixgears | 87 | 481 |
| 137 | 711 | PP. Kijang | Bintan | Large | Longline | 2 | 69 |
| 138 | 711 | PP. Kijang | Bintan Bintan | Medium Medium | Dropline | 3 | 47 |
| 139 | 711 | PP. Kijang | | | Longline | 4 | 78 4700 |
| 140 | 711 | PP. Kijang | Bintan Bintan | Medium Nano | Trap | 245 | 4709 |
| 141 | 711 | PP. Kijang | | | Mixgears | 2 | 8 |
| $\frac{142}{143}$ | $711 \\ 711$ | PP. Kijang | Bintan Bintan | Nano Small | Trap | 7 | 29 66 |
| 143 144 | 711 | PP. Kijang | Bintan | Small | Dropline Longline | 10 5 | 36 |
| $144 \\ 145$ | 711 | PP. Kijang PP. Kijang | Bintan | Small | Mixgears | 9 | 58 |
| 146 | 711 | PP. Kijang | Bintan | Small | Trap | 210 | 1425 |
| $140 \\ 147$ | 711 | Moro | Karimun | Small | Trap | 1 | 7 |
| 148 | 711 | Tanjung Balai Karimun | Karimun | Medium | Longline | 7 | 163 |
| 149 | 711 | PP. Tarempa | Kepulauan Anambas | Nano | Dropline | 202 | 298 |
| 150 | 711 | PP. Tarempa | Kepulauan Anambas | Nano | Trap | 19 | 24 |
| 151 | 711 | PP. Tarempa | Kepulauan Anambas | Small | Dropline | 11 | 63 |
| 152 | 711 | PPI Ladan | Kepulauan Anambas | Nano | Dropline | 73 | 182 |
| 153 | 711 | PPI Ladan | Kepulauan Anambas | Small | Dropline | 1 | 5 |
| 154 | 711 | Bunguran | Natuna | Nano | Dropline | 22 | 79 |
| 155 | 711 | Dermaga Kayu Sededap | Natuna | Nano | Dropline | 1 | 5 |
| 156 | 711 | Lagong | Natuna | Nano | Dropline | 23 | 69 |
| 157 | 711 | Natuna | Natuna | Large | Longline | 3 | 94 |
| 158 | 711 | Natuna | Natuna | Medium | Longline | 1 | 28 |
| 159 | 711 | Pelabuhan Midai | Natuna | Medium | Mixgears | 4 | 48 |
| 160 | 711 | Pelabuhan Midai | Natuna | Small | Mixgears | 1 | 6 |
| 161 | 711 | Pelabuhan Pasir Putih | Natuna | Nano | Dropline | 1 | 2 |
| 162 | 711 | Pelabuhan Pering | Natuna | Medium | Dropline | 2 | 30 |
| 163 | 711 | Pelabuhan Pering | Natuna | Nano | Dropline | 21 | 78 |
| 164 | 711 | Pelabuhan Pering | Natuna | Small | Dropline | 1 | 8 |
| 165 | 711 | Pelabuhan Sabang Barat-Midai | Natuna | Medium | Mixgears | 1 | 12 |
| 166 | 711 | Pelabuhan Sabang Barat-Midai | Natuna | Small | Mixgears | 2 | 12 |
| 167 | 711 | Pelabuhan Tanjung | Natuna | Nano | Dropline | 30 | 59 |
| 168 | 711 | Pering | Natuna | Nano | Dropline | 1 | 4 |
| 169 | 711 | PP. Pering | Natuna | Small | Dropline | 1 | 5 |
| 170 | 711 | PP. Tarempa | Natuna | Medium | Longline | 1 | 18 |
| 171 | 711 | Pulau Tiga Natuna | Natuna | Small | Dropline | 28 | 170 |
| 172 | 711 | Sepempang | Natuna | Small | Dropline | 22 | 132 |
| 173 | 711 | Subi-besar | Natuna | Nano | Dropline | 23 | 69 |
| 174 | 711 | Tanjung Balai Karimun | Natuna | Medium | Longline | 57 | 1579 |

Table 2.14: Total Number and Gross Tonnage of Snapper Fishing Boats by Main Target WPP, Registration Port, Home District (Kabupaten), Boat Size Category and Type of Fishing Gear. (Nano < 5 GT, Small 5-< 10 GT, Medium 10-30 GT, Large > 30 GT)

| 176 | Row | WPP | Registration Port | Home District | Boat Size | Gear | N | Total GT |
|--|-----|-----|--------------------|----------------|------------------------|----------|-----|----------|
| 177 711 | 175 | 711 | Teluk Buton | Natuna | Nano | Dropline | 26 | 78 |
| 178 711 | 176 | 711 | Pangkal Balam | Pangkal Pinang | Nano | Dropline | 2 | 7 |
| | 177 | 711 | Pangkal Balam | Pangkal Pinang | Nano | Mixgears | 3 | 12 |
| 180 711 Pangkal Balam Pangkal Pinang Small Mixgears 5 27 | 178 | 711 | Pangkal Balam | Pangkal Pinang | Nano | Trap | 1 | 4 |
| 181 711 | 179 | 711 | Pangkal Balam | | Small | Gillnet | 1 | 6 |
| 182 711 P.P. Bajomulyo | 180 | 711 | Pangkal Balam | Pangkal Pinang | Small | Mixgears | 5 | 27 |
| 188 711 P.P. Kuala Mempawah Pontianak Small Trap 2 20 | 181 | 711 | Pangkal Balam | Pangkal Pinang | Small | Trap | 12 | 67 |
| 184 711 P.P. Kuala Mempawah Pontianak Small Trap 3 9 185 712 P.P. Tanjung Pandan Belitung Small Trap 12 63 187 712 P.P. Karangsong Indramayu Medium Longline 11 165 188 712 P.P. Karangsong Indramayu Small Longline 1 9 189 712 P.P. Karangsong Indramayu Small Longline 1 9 189 712 P.P. Karangsong Indramayu Small Longline 1 9 189 712 Spera Jepara Medium Mixgears 4 55 191 712 Jepara Jepara Medium Mixgears 4 55 191 712 Jepara Jepara Medium Mixgears 28 395 193 712 P.P. Karimun Jawa Jepara Medium Mixgears 6 21 194 712 P.P. Karimun Jawa Jepara Small Mixgears 6 21 195 712 P.P. Karimun Jawa Jepara Medium Mixgears 6 21 197 712 P.P. Karimun Jawa Jepara Medium Mixgears 5 99 196 712 Pulau Parang Jepara Medium Mixgears 5 99 196 712 P.P. Brondong Lamongan Medium Dropline 43 575 198 712 P.P. Brondong Lamongan Medium Dropline 43 575 198 712 P.P. Brondong Lamongan Medium Dropline 8 32 200 712 P.P. Brondong Lamongan Small Dropline 8 32 201 712 P.P. Brondong Lamongan Medium Dropline 8 32 202 712 P.P. Brondong Lamongan Medium Dropline 8 32 203 712 P.P. Brondong Lamongan Medium Dropline 8 32 204 712 P.P. Brondong Lamongan Medium Dropline 8 32 205 712 P.P. Bajomulyo Pati Medium Dropline 1 16 207 712 P.P. Bajomulyo Pati Medium Dropline 1 16 208 712 P.P. Bajomulyo Pati Medium Dropline 2 343 204 712 P.P. Bajomulyo Pati Medium Dropline 2 343 205 712 P.P. Bajomulyo Pati Situbondo Nano Dropline 2 60 207 712 P.P. Bajomulyo Pati Situbondo Nano Dropline 2 60 208 712 P.P. Bajomulyo Pati Situbondo Nano Dropline 4 22 217 712 | 182 | 711 | PP. Bajomulyo | Pati | Large | Longline | 2 | 125 |
| 186 712 P.P. Tanjung Pandan Belitung Small Trap 2 63 | 183 | 711 | PP. Kuala Mempawah | Pontianak | Medium | Trap | 2 | 20 |
| 186 712 P.P. Karangsong Indramayu Medium Longline 11 165 187 712 P.P. Karangsong Indramayu Small Longline 11 9 188 712 P.P. Karangsong Indramayu Small Longline 11 9 189 712 P.P. Cituis Jakarta Nano Mixgears 8 32 190 712 Jepara Jepara Medium Mixgears 4 55 191 712 Jepara Jepara Medium Mixgears 4 55 191 712 Jepara Jepara Medium Mixgears 2 305 193 712 P.P. Karimun Jawa Jepara Medium Mixgears 2 305 193 712 P.P. Karimun Jawa Jepara Medium Mixgears 5 99 195 712 P.P. Karimun Jawa Jepara Medium Mixgears 5 99 196 712 P.P. Barimun Jawa Jepara Medium Mixgears 5 99 196 712 P.P. Brondong Lamongan Medium Mixgears 5 75 198 712 P.P. Brondong Lamongan Medium Mixgears 18 314 197 712 P.P. Brondong Lamongan Medium Mixgears 18 314 197 712 P.P. Brondong Lamongan Medium Mixgears 18 314 200 712 P.P. Brondong Lamongan Small Dropline 11 6 201 712 P.P. Brondong Lamongan Small Mixgears 2 14 202 712 P.P. Brondong Lamongan Medium Mixgears 2 14 203 712 P.P. Brairan Lamongan Medium Mixgears 2 14 204 712 P.P. Bajomulyo Pati Large Longline 2 16 205 712 P.P. Bajomulyo Pati Medium Longline 3 6 206 712 P.P. Bajomulyo Pati Medium Longline 2 16 207 712 P.P. Bajomulyo Pati Medium Longline 1 29 207 712 P.P. Bajomulyo Pati Medium Longline 1 29 207 712 P.P. Bajomulyo Pati Medium Longline 1 29 208 712 P.P. Bajomulyo Pati Medium Dropline 20 60 211 712 Situbondo Situbondo Nano Dropline 20 60 212 712 Desa Masalima Sumenep Small Dropline 1 29 213 712 Desa Masalima Sumenep Small Dropline 1 2 214 712 Dungkek Sumenep Small Dropline 1 | 184 | | PP. Kuala Mempawah | Pontianak | Small | Trap | 3 | 19 |
| 187 712 P.P. Karangsong Indramayu Medium Longline 11 165 188 712 P.P. Karangsong Indramayu Small Longline 11 9 189 712 P.P. Cituis Jakarta Nano Mixgears 8 32 190 712 Jepara Jepara Medium Mixgears 1 6 191 712 Jepara Jepara Small Mixgears 1 6 192 712 P.P. Karimun Jawa Jepara Medium Mixgears 28 395 193 712 P.P. Karimun Jawa Jepara Medium Mixgears 6 21 195 712 P.P. Karimun Jawa Jepara Small Mixgears 68 491 195 712 P.P. Harimun Jawa Jepara Medium Mixgears 68 491 195 712 P.P. Brondong Jepara Small Mixgears 68 99 196 712 P.P. Brondong Lamongan Medium Mixgears 68 314 199 712 P.P. Brondong Lamongan Medium Mixgears 18 314 199 712 P.P. Brondong Lamongan Medium Mixgears 18 314 199 712 P.P. Brondong Lamongan Small Dropline 18 32 200 712 P.P. Brondong Lamongan Small Dropline 18 902 211 712 P.P. Brondong Lamongan Medium Dropline 18 902 211 712 P.P. Brondong Lamongan Medium Dropline 1 16 202 712 P.P. Broindong Lamongan Medium Dropline 1 16 203 712 P.P. Broindong Lamongan Medium Dropline 1 16 204 712 P.P. Bajomulyo Pati Large Longline 42 2117 205 712 P.P. Bajomulyo Pati Large Longline 42 2117 206 712 P.P. Bajomulyo Pati Small Longline 2 16 207 712 P.P. Bajomulyo Pati Small Longline 2 16 207 712 P.P. Bajomulyo Pati Small Longline 2 16 207 712 P.P. Bajomulyo Pati Small Longline 2 16 207 712 P.P. Bajomulyo Pati Small Longline 2 16 207 712 P.P. Bajomulyo Pati Small Longline 2 16 207 712 P.P. Bajomulyo Pati Small Longline 2 16 207 712 P.P. Bajomulyo Pati Small Longline 1 29 211 712 P.P. Bajomulyo Situbondo Nano | 185 | 712 | PP. Tanjung Pandan | Belitung | Nano | Trap | 2 | 7 |
| 188 712 P.P. Karangsong Indramayu Small Longline 1 9 | 186 | 712 | PP. Tanjung Pandan | Belitung | Small | Trap | 12 | 63 |
| 189 712 P.P. Cituis Jakarta Nano Mixgears 8 32 190 712 Jepara Jepara Medium Mixgears 1 6 191 712 Jepara Jepara Small Mixgears 1 6 192 712 P.P. Karimun Jawa Jepara Nano Mixgears 6 21 193 712 P.P. Karimun Jawa Jepara Nano Mixgears 6 21 194 712 P.P. Karimun Jawa Jepara Nano Mixgears 6 21 195 712 P. Lau Prang Jepara Medium Mixgears 6 491 195 712 P. Lau Prang Jepara Medium Mixgears 6 491 196 712 P.P. Brondong Lamongan Medium Dropline 43 575 197 712 P.P. Brondong Lamongan Medium Dropline 43 575 198 712 P.P. Brondong Lamongan Medium Mixgears 18 314 199 712 P.P. Brondong Lamongan Nano Dropline 8 32 200 712 P.P. Brondong Lamongan Small Dropline 18 902 101 2 P.P. Brondong Lamongan Medium Dropline 18 902 101 2 P.P. Brondong Lamongan Medium Dropline 1 16 202 712 P.P. Brondong Lamongan Medium Dropline 1 16 203 712 P.P. Broiran Lamongan Medium Dropline 1 16 203 712 P.P. Bajomulyo Pati Large Longline 42 2117 205 712 P.P. Bajomulyo Pati Medium Longline 2 16 207 712 P.P. Bajomulyo Pati Medium Longline 2 16 207 712 P.P. Bajomulyo Pati Small Longline 2 16 207 712 P.P. Bajomulyo Pati Medium Longline 2 29 208 712 P.P. Bajomulyo Pati Small Dropline 1 85 210 712 P.P. Bagomulyo Pati Small Dropline 1 85 211 712 Situbondo Situbondo Nano Dropline 2 16 212 712 Desa Masalima Sumenep Small Dropline 1 85 213 712 Desa Masalima Sumenep Small Dropline 1 4 214 712 Dungkek Sumenep Small Dropline 1 4 215 712 Sumenep Sumenep Small Dropline 2 28 216 712 Sumenep Sumenep Small Dropline 2 28 217 Sumenep Sumenep Sma | 187 | | PP. Karangsong | Indramayu | Medium | Longline | 11 | 165 |
| 191 712 Jepara Jepara Jepara Small Mixgears 1 6 5 191 712 P.P. Karimun Jawa Jepara Medium Mixgears 28 395 | 188 | 712 | PP. Karangsong | Indramayu | Small | Longline | 1 | 9 |
| 191 712 | 189 | 712 | PP. Cituis | Jakarta | Nano | Mixgears | 8 | 32 |
| 192 712 P.P. Karimun Jawa Jepara Nano Mixgears 28 395 193 712 P.P. Karimun Jawa Jepara Nano Mixgears 68 491 194 712 P.P. Karimun Jawa Jepara Simall Mixgears 68 491 195 712 Pulau Parang Jepara Simall Mixgears 5 99 196 712 Pulau Parang Jepara Simall Trap 1 7 197 712 P.P. Brondong Lamongan Medium Mixgears 18 314 195 712 P.P. Brondong Lamongan Medium Mixgears 18 314 197 712 P.P. Brondong Lamongan Medium Mixgears 18 314 197 712 P.P. Brondong Lamongan Nano Dropline 18 32 200 712 P.P. Brondong Lamongan Simall Dropline 118 902 201 712 P.P. Brondong Lamongan Simall Mixgears 2 14 203 712 P.P. Brondong Lamongan Medium Dropline 1 16 203 712 P.P. Paciran Lamongan Medium Mixgears 2 343 204 712 P.P. Bajomulyo Pati Large Longline 42 2117 205 712 P.P. Bajomulyo Pati Large Longline 42 2117 207 712 P.P. Bajomulyo Pati Medium Longline 36 956 207 712 P.P. Bajomulyo Pati Medium Longline 2 16 208 712 P.P. Asem Doyong Pemalang Simall Longline 2 16 209 712 P.P. Mayangan Probolinggo Medium Longline 1 29 210 712 Situbondo Situbondo Nano Dropline 20 60 211 712 Situbondo Situbondo Nano Longline 20 60 211 712 Situbondo Situbondo Nano Longline 20 60 212 712 Desa Masalima Sumenep Simall Dropline 1 4 213 712 Desa Masalima Sumenep Simall Dropline 2 16 214 712 Dungkek Sumenep Simall Dropline 2 16 215 712 Sumenep Sumenep Simall Dropline 2 16 216 712 Situbondo Sumenep Simall Dropline 2 16 217 212 Sumenep Sumenep Simall Dropline 2 16 213 712 Sumenep Sumenep Simall Dropline 2 16 224 712 Sumenep Sumenep Simall Dropline 2 1 | 190 | 712 | Jepara | Jepara | Medium | Mixgears | 4 | 55 |
| 194 712 PP. Karimun Jawa Jepara Small Mixgears 68 491 195 712 Pulau Parang Jepara Small Mixgears 68 491 196 712 Pulau Parang Jepara Small Mixgears 5 99 196 712 Pulau Parang Jepara Small Trap 1 7 197 712 PP. Brondong Lamongan Medium Dropline 43 575 198 712 PP. Brondong Lamongan Medium Mixgears 18 314 199 712 PP. Brondong Lamongan Nano Dropline 8 32 200 712 PP. Brondong Lamongan Small Dropline 118 902 201 712 PP. Brondong Lamongan Small Dropline 1 16 202 712 PP. Brondong Lamongan Medium Dropline 1 16 203 712 PP. Bajomulyo Pati Large Longline 2 343 204 712 PP. Bajomulyo Pati Medium Longline 36 956 205 712 PP. Bajomulyo Pati Medium Longline 36 956 206 712 PP. Bajomulyo Pati Small Dropline 1 12 207 712 PP. Asem Doyong Pemalang Small Dropline 1 29 208 712 PP. Mayangan Probolinggo Medium Longline 2 16 209 712 PP. Mayangan Probolinggo Large Longline 1 29 211 712 Situbondo Situbondo Nano Dropline 1 85 210 712 Situbondo Situbondo Nano Dropline 10 68 213 712 Desa Masalima Sumenep Small Dropline 1 12 215 712 Dungkek Sumenep Small Dropline 7 51 712 Pagerungan Besar Sumenep Small Dropline 7 51 712 Pagerungan Besar Sumenep Small Dropline 1 4 221 712 Sumenep Sumenep Small Dropline 2 28 226 713 PP. Klandasan Balikpapan Small Dropline 2 8 226 713 PP. Klandasan Balikpapan Small Dropline 3 31 227 713 PP. Klandasan Balikpapan Small Dropline 3 31 228 713 PP. Mangar Baru Balikpapan Small Dropline 3 31 231 713 PP. Mangar Baru Balikpapan Small Dropline 1 5 300 713 PP. Mangar Baru Balikpapan Small Dropline 1 5 | 191 | 712 | Jepara | Jepara | Small | Mixgears | 1 | 6 |
| 194 712 P.P. Karimun Jawa Jepara Small Mixgears 68 99 195 712 Pulau Parang Jepara Medium Mixgears 5 99 196 712 Pulau Parang Jepara Small Trap 1 7 197 712 P.P. Brondong Lamongan Medium Dropline 43 575 198 712 P.P. Brondong Lamongan Medium Mixgears 18 314 199 712 P.P. Brondong Lamongan Madium Mixgears 18 314 190 712 P.P. Brondong Lamongan Mano Dropline 118 902 200 712 P.P. Brondong Lamongan Small Dropline 118 902 201 712 P.P. Brondong Lamongan Medium Mixgears 2 14 202 712 P.P. Barian Lamongan Medium Mixgears 2 343 204 712 P.P. Bajomulyo Pati Large Longline 42 2117 205 712 P.P. Bajomulyo Pati Medium Mixgears 22 343 206 712 P.P. Bajomulyo Pati Medium Longline 36 956 207 712 P.P. Bajomulyo Pati Small Longline 2 16 208 712 P.P. Bajomulyo Pati Small Longline 2 16 209 712 P.P. Sam Doyong Pemalang Small Dropline 2 132 208 712 P.P. Mayangan Probolinggo Medium Longline 1 29 209 712 P. Sam Doyong Probolinggo Large Longline 1 29 210 712 Situbondo Situbondo Nano Dropline 20 60 211 712 Situbondo Situbondo Nano Dropline 1 85 213 712 Desa Masalima Sumenep Small Dropline 1 12 215 712 Dungkek Sumenep Small Dropline 3 22 216 712 Pagerungan Besar Sumenep Small Dropline 3 22 217 218 Sumenep Small Dropline 4 25 219 712 Sumenep Sumenep Small Longline 4 25 220 712 Sumenep Sumenep Small Longline 4 25 221 712 Sumenep Sumenep Small Longline 4 25 222 713 P.P. Haightan Balikpapan Small Dropline 2 10 223 713 P.P. Manggar Baru Balikpapan Medium Dropline 3 21 224 713 P.P. Manggar Baru Balikpapan Medium Dropline 1 5 | 192 | 712 | PP. Karimun Jawa | Jepara | Medium | Mixgears | 28 | 395 |
| 195 712 Pulau Parang Jepara Medium Mixgears 5 99 196 712 Pulau Parang Jepara Small Trap 1 7 197 712 PP. Brondong Lamongan Medium Mixgears 18 314 199 712 PP. Brondong Lamongan Nano Dropline 8 32 200 712 PP. Brondong Lamongan Small Dropline 11 8 902 201 712 PP. Brondong Lamongan Small Dropline 1 16 1 1 16 1 <t< td=""><td>193</td><td>712</td><td>PP. Karimun Jawa</td><td>Jepara</td><td>Nano</td><td>Mixgears</td><td>6</td><td>21</td></t<> | 193 | 712 | PP. Karimun Jawa | Jepara | Nano | Mixgears | 6 | 21 |
| 196 712 Pulau Parang Jepara Small Trap 1 7 197 712 PP. Brondong Lamongan Medium Mixgears 18 314 199 712 PP. Brondong Lamongan Medium Mixgears 18 314 199 712 PP. Brondong Lamongan Medium Mixgears 18 314 199 712 PP. Brondong Lamongan Small Dropline 18 902 190 712 PP. Brondong Lamongan Small Mixgears 2 14 200 712 PP. Brondong Lamongan Small Mixgears 2 14 201 712 PP. Paciran Lamongan Medium Mixgears 2 343 201 712 PP. Paciran Lamongan Medium Mixgears 2 343 201 712 PP. Bajomulyo Pati Large Longline 42 2117 205 712 PP. Bajomulyo Pati Medium Longline 36 956 206 712 PP. Bajomulyo Pati Small Longline 2 16 207 712 PP. Bajomulyo Pati Small Longline 2 16 208 712 PP. Mayangan Probolinggo Medium Longline 1 29 209 712 Pr. Dollingso Probolingso Large Longline 1 85 210 712 Situbondo Situbondo Nano Dropline 20 60 211 712 Situbondo Situbondo Nano Longline 20 60 212 712 Desa Masalima Sumenep Small Dropline 1 68 214 712 Dungkek Sumenep Small Dropline 1 12 215 712 Dungkek Sumenep Small Dropline 1 12 216 712 Gili Iyang Sumenep Small Dropline 7 51 217 712 Pagerungan Besar Sumenep Small Dropline 1 4 218 712 Sumenep Sumenep Small Dropline 1 4 221 712 Sumenep Sumenep Small Dropline 2 28 220 712 Sumenep Sumenep Small Dropline 2 28 221 712 Sumenep Sumenep Small Dropline 2 28 222 713 P. Filial Klandasan Balikpapan Small Dropline 3 21 223 713 P. Manggar Baru Balikpapan Small Dropline 1 3 224 713 P. Manggar Baru Balikpapan Small Dropline 1 3 225 713 P. Manggar Baru Balikpapan Small Dropline 1 3 226 713 P. Ta | 194 | 712 | PP. Karimun Jawa | Jepara | Small | Mixgears | 68 | 491 |
| 198 712 PP. Brondong | 195 | 712 | Pulau Parang | Jepara | Medium | Mixgears | 5 | 99 |
| 198 712 P.P. Brondong Lamongan Medium Mixgears 18 314 199 712 P.P. Brondong Lamongan Nano Dropline 18 32 200 712 P.P. Brondong Lamongan Small Dropline 11 902 201 712 P.P. Paciran Lamongan Medium Propline 1 16 202 712 P.P. Paciran Lamongan Medium Dropline 1 16 203 712 P.P. Bajomulyo Pati Large Longline 42 2117 205 712 P.P. Bajomulyo Pati Medium Longline 2 2117 205 712 P.P. Bajomulyo Pati Medium Longline 2 16 207 712 P.P. Asem Doyong Pemalang Small Dropline 24 132 208 712 P.P. Mayangan Probolinggo Medium Longline 1 | 196 | 712 | Pulau Parang | Jepara | Small | Trap | 1 | 7 |
| 199 712 PP. Brondong Lamongan Nano Dropline 8 32 200 712 PP. Brondong Lamongan Small Dropline 118 902 201 712 PP. Brondong Lamongan Medium Misgears 2 14 202 712 PP. Paciran Lamongan Medium Dropline 1 16 203 712 PP. Paciran Lamongan Medium Misgears 22 343 204 712 PP. Bajomulyo Pati Medium Longline 42 2117 205 712 PP. Bajomulyo Pati Small Longline 2 16 206 712 PP. Asem Doyong Pemalang Small Dropline 24 132 208 712 PP. Asem Doyong Pemalang Small Dropline 1 29 209 712 PP. Asem Doyong Pemalang Small Dropline 1 <t< td=""><td>197</td><td>712</td><td>PP. Brondong</td><td>Lamongan</td><td>Medium</td><td>Dropline</td><td>43</td><td>575</td></t<> | 197 | 712 | PP. Brondong | Lamongan | Medium | Dropline | 43 | 575 |
| 200 712 PP. Brondong Lamongan Small Dropline 118 902 201 712 PP. Brondong Lamongan Small Mixgears 2 14 202 712 PP. Paciran Lamongan Medium Dropline 1 16 203 712 PP. Paciran Lamongan Medium Mropline 22 343 204 712 PP. Bajomulyo Pati Large Longline 42 2117 205 712 PP. Bajomulyo Pati Medium Longline 2 16 207 712 PP. Bajomulyo Pati Medium Longline 2 16 207 712 PP. Asem Doyong Pemalang Small Dropline 24 132 208 712 PP. Mayangan Probolinggo Medium Longline 1 29 209 712 Probolinggo Probolinggo Large Longline 1 | 198 | 712 | PP. Brondong | Lamongan | Medium | Mixgears | 18 | 314 |
| 201 712 PP. Brondong Lamongan Small Mixgears 2 14 202 712 PP. Paciran Lamongan Medium Dropline 1 16 203 712 PP. Paciran Lamongan Medium Mixgears 22 343 204 712 PP. Bajomulyo Pati Medium Longline 36 956 206 712 PP. Bajomulyo Pati Medium Longline 2 16 207 712 PP. Bajomulyo Pati Small Longline 2 16 207 712 PP. Saem Doyong Pemalang Small Dropline 24 132 208 712 PP. Mayangan Probolinggo Medium Longline 1 29 209 712 Probolinggo Probolinggo Medium Longline 1 29 210 712 Situbondo Situbondo Nano Dropline 10 68 211 712 Situbondo | 199 | 712 | PP. Brondong | Lamongan | Nano | Dropline | 8 | 32 |
| 202 712 PP. Paciran Lamongan Medium Mixgears 22 343 203 712 PP. Paciran Lamongan Medium Mixgears 22 343 204 712 PP. Bajomulyo Pati Large Longline 42 2117 205 712 PP. Bajomulyo Pati Medium Longline 2 16 206 712 PP. Bajomulyo Pati Small Longline 2 16 207 712 PP. Asem Doyong Pemalang Small Dropline 24 132 208 712 PP. Asem Doyong Pemalang Small Dropline 24 132 208 712 PP. Mayangan Probolinggo Medium Longline 1 29 209 712 Probolinggo Probolinggo Large Longline 1 38 210 712 Situbondo Situbondo Nano Lorgline 1 66 | 200 | 712 | PP. Brondong | Lamongan | Small | Dropline | 118 | 902 |
| 203 712 PP. Paciran Lamongan Medium Mixgears 22 343 204 712 PP. Bajomulyo Pati Large Longline 42 2117 205 712 PP. Bajomulyo Pati Medium Longline 2 16 206 712 PP. Bajomulyo Pati Small Longline 2 16 207 712 PP. Asem Doyong Pemalang Small Dropline 24 132 208 712 PP. Mayangan Probolinggo Medium Longline 1 29 209 712 Probolinggo Probolinggo Large Longline 1 29 209 712 Probolinggo Probolinggo Large Longline 1 29 209 712 Probolinggo Probolinggo Large Longline 1 20 60 210 712 Situbondo Situbondo Nano Dropline 1< | 201 | 712 | PP. Brondong | Lamongan | Small | Mixgears | 2 | 14 |
| 204 712 PP. Bajomulyo Pati Large Longline 42 2117 205 712 PP. Bajomulyo Pati Medium Longline 26 956 206 712 PP. Bajomulyo Pati Small Longline 2 16 207 712 PP. Asem Doyong Pemalang Small Dropline 24 132 208 712 PP. Mayangan Probolinggo Medium Longline 1 29 209 712 Probolinggo Probolinggo Large Longline 1 29 209 712 Probolinggo Probolinggo Large Longline 1 29 209 712 Probolinggo Probolinggo Medium Longline 1 29 209 712 Probolinggo Probolinggo Large Longline 1 30 60 211 712 Situbondo Situbondo Nano Longline <td< td=""><td>202</td><td>712</td><td>PP. Paciran</td><td>Lamongan</td><td>Medium</td><td>Dropline</td><td>1</td><td>16</td></td<> | 202 | 712 | PP. Paciran | Lamongan | Medium | Dropline | 1 | 16 |
| 205 712 PP. Bajomulyo Pati Medium Longline 36 956 206 712 PP. Bajomulyo Pati Small Longline 2 16 207 712 PP. Asem Doyong Pemalang Small Dropline 24 132 208 712 PP. Mayangan Probolinggo Medium Longline 1 29 209 712 Probolinggo Probolinggo Large Longline 1 85 210 712 Situbondo Situbondo Nano Dropline 20 60 211 712 Situbondo Situbondo Nano Longline 20 60 211 712 Desa Masalima Sumenep Small Dropline 10 68 213 712 Desa Masalima Sumenep Small Dropline 1 12 215 712 Dungkek Sumenep Small Dropline 1 1 | 203 | 712 | PP. Paciran | Lamongan | Medium | Mixgears | 22 | 343 |
| 206 712 PP. Bajomulyo Pati Small Longline 2 16 207 712 PP. Asem Doyong Pemalang Small Dropline 24 132 208 712 PP. Mayangan Probolinggo Medium Longline 1 29 209 712 Probolinggo Probolinggo Large Longline 1 85 210 712 Situbondo Situbondo Nano Dropline 20 60 211 712 Situbondo Situbondo Nano Longline 20 60 211 712 Desa Masalima Sumenep Small Dropline 10 68 213 712 Desa Masalima Sumenep Small Mixgears 2 16 214 712 Desa Masalima Sumenep Small Dropline 10 68 213 712 Desa Masalima Sumenep Small Dropline 1 12 215 712 Dungkek Sumenep Small Dropline 3 22 216 712 Sugerungan Besar Sumenep Small Dropline 7 51 | 204 | 712 | PP. Bajomulyo | Pati | Large | Longline | 42 | 2117 |
| 207 712 PP. Asem Doyong Pemalang Small Dropline 24 132 208 712 PP. Mayangan Probolinggo Medium Longline 1 29 209 712 Probolinggo Large Longline 1 29 209 712 Probolinggo Large Longline 1 29 210 712 Situbondo Situbondo Nano Dropline 20 60 211 712 Situbondo Situbondo Nano Longline 20 60 211 712 Desa Masalima Sumenep Small Dropline 10 68 213 712 Desa Masalima Sumenep Small Dropline 10 68 213 712 Desa Masalima Sumenep Small Dropline 1 12 215 712 Dungkek Sumenep Small Dropline 1 2 2 22 216 <td>205</td> <td>712</td> <td>PP. Bajomulyo</td> <td>Pati</td> <td>Medium</td> <td>Longline</td> <td>36</td> <td>956</td> | 205 | 712 | PP. Bajomulyo | Pati | Medium | Longline | 36 | 956 |
| 208 712 PP. Mayangan Probolinggo Medium Longline 1 29 209 712 Probolinggo Large Longline 1 85 210 712 Situbondo Situbondo Nano Dropline 20 60 211 712 Situbondo Situbondo Nano Longline 20 60 211 712 Disa Masalima Sumenep Small Dropline 10 68 213 712 Desa Masalima Sumenep Small Dropline 10 68 213 712 Desa Masalima Sumenep Small Dropline 1 12 214 712 Dungkek Sumenep Small Dropline 1 12 215 712 Dungkek Sumenep Small Dropline 7 51 217 712 Pagerungan Besar Sumenep Small Dropline 7 51 218 <td>206</td> <td>712</td> <td>PP. Bajomulyo</td> <td>Pati</td> <td>Small</td> <td>Longline</td> <td>2</td> <td>16</td> | 206 | 712 | PP. Bajomulyo | Pati | Small | Longline | 2 | 16 |
| 209 712 Probolinggo Probolinggo Large Longline 1 85 210 712 Situbondo Situbondo Nano Dropline 20 60 211 712 Situbondo Situbondo Nano Longline 20 60 212 712 Desa Masalima Sumenep Small Dropline 10 68 213 712 Desa Masalima Sumenep Small Dropline 1 12 214 712 Dungkek Sumenep Small Dropline 1 12 215 712 Dungkek Sumenep Small Dropline 3 22 216 712 Dungkek Sumenep Small Dropline 7 51 217 712 Pagerungan Besar Sumenep Small Dropline 7 51 218 712 Pagerungan Besar Sumenep Small Longline 4 25 <tr< td=""><td>207</td><td>712</td><td>PP. Asem Doyong</td><td>Pemalang</td><td>Small</td><td>Dropline</td><td>24</td><td>132</td></tr<> | 207 | 712 | PP. Asem Doyong | Pemalang | Small | Dropline | 24 | 132 |
| 210 712 Situbondo Situbondo Nano Dropline 20 60 211 712 Situbondo Situbondo Nano Longline 20 60 212 712 Desa Masalima Sumenep Small Dropline 10 68 213 712 Desa Masalima Sumenep Small Mixgears 2 16 214 712 Dungkek Sumenep Small Dropline 1 12 215 712 Dungkek Sumenep Small Dropline 3 22 216 712 Gili Iyang Sumenep Small Dropline 7 51 217 712 Pagerungan Besar Sumenep Nano Longline 1 4 218 712 Pagerungan Besar Sumenep Medium Dropline 2 28 220 712 Sumenep Sumenep Medium Dropline 2 28 | 208 | 712 | PP. Mayangan | Probolinggo | Medium | Longline | 1 | 29 |
| 211 712 Situbondo Situbondo Nano Longline 20 60 212 712 Desa Masalima Sumenep Small Dropline 10 68 213 712 Desa Masalima Sumenep Small Mixgears 2 16 214 712 Dungkek Sumenep Medium Dropline 1 12 215 712 Dungkek Sumenep Small Dropline 3 22 216 712 Gili Iyang Sumenep Small Dropline 3 22 216 712 Gili Iyang Sumenep Small Dropline 7 51 217 712 Pagerungan Besar Sumenep Small Longline 4 25 219 712 Sumenep Sumenep Medium Dropline 2 28 220 712 Sumenep Sumenep Nano Longline 1 4 2 | 209 | 712 | Probolinggo | Probolinggo | Large | Longline | 1 | 85 |
| 212 712 Desa Masalima Sumenep Small Dropline 10 68 213 712 Desa Masalima Sumenep Small Mixgears 2 16 214 712 Dungkek Sumenep Medium Dropline 1 12 215 712 Dungkek Sumenep Small Dropline 3 22 216 712 Gili Iyang Sumenep Small Dropline 7 51 217 712 Pagerungan Besar Sumenep Nano Longline 1 4 218 712 Pagerungan Besar Sumenep Small Longline 4 25 219 712 Sumenep Sumenep Medium Dropline 2 28 220 712 Sumenep Sumenep Nano Longline 1 3 222 712 Sumenep Small Dropline 1 3 222 712 <td>210</td> <td>712</td> <td>Situbondo</td> <td>Situbondo</td> <td>Nano</td> <td>Dropline</td> <td>20</td> <td>60</td> | 210 | 712 | Situbondo | Situbondo | Nano | Dropline | 20 | 60 |
| 213 712 Desa Masalima Sumenep Small Mixgears 2 16 214 712 Dungkek Sumenep Medium Dropline 1 12 215 712 Dungkek Sumenep Small Dropline 3 22 216 712 Gili Iyang Sumenep Small Dropline 7 51 217 712 Pagerungan Besar Sumenep Nano Longline 1 4 218 712 Pagerungan Besar Sumenep Small Longline 4 25 219 712 Sumenep Small Longline 4 25 219 712 Sumenep Sumenep Nano Dropline 2 28 220 712 Sumenep Sumenep Nano Dropline 1 4 221 712 Sumenep Small Dropline 1 3 322 21 712 <td< td=""><td>211</td><td>712</td><td>Situbondo</td><td>Situbondo</td><td>Nano</td><td>Longline</td><td>20</td><td>60</td></td<> | 211 | 712 | Situbondo | Situbondo | Nano | Longline | 20 | 60 |
| 214 712 Dungkek Sumenep Medium Dropline 1 12 215 712 Dungkek Sumenep Small Dropline 3 22 216 712 Gili Iyang Sumenep Small Dropline 7 51 217 712 Pagerungan Besar Sumenep Nano Longline 1 4 218 712 Pagerungan Besar Sumenep Small Longline 4 25 219 712 Sumenep Sumell Longline 4 25 219 712 Sumenep Medium Dropline 2 28 220 712 Sumenep Sumenep Nano Dropline 1 4 221 712 Sumenep Sumenep Nano Longline 1 3 222 712 Sumenep Small Dropline 40 3398 223 712 Sumenep Small < | 212 | 712 | Desa Masalima | Sumenep | Small | Dropline | 10 | 68 |
| 215 712 Dungkek Sumenep Small Dropline 3 22 216 712 Gili Iyang Sumenep Small Dropline 7 51 217 712 Pagerungan Besar Sumenep Nano Longline 1 4 218 712 Pagerungan Besar Sumenep Small Longline 4 25 219 712 Sumenep Sumeli Dropline 2 28 220 712 Sumenep Sumenep Nano Dropline 1 4 221 712 Sumenep Sumenep Nano Longline 1 3 221 712 Sumenep Sumenep Small Dropline 1 3 222 712 Sumenep Sumenep Small Dropline 401 3398 223 712 Sumenep Sumenep Small Dropline 2 10 224 712 < | 213 | 712 | Desa Masalima | Sumenep | Small | Mixgears | 2 | 16 |
| 216 712 Gili İyang Sumenep Small Dropline 7 51 217 712 Pagerungan Besar Sumenep Nano Longline 1 4 218 712 Pagerungan Besar Sumenep Small Longline 4 25 219 712 Sumenep Medium Dropline 2 28 220 712 Sumenep Nano Dropline 1 4 221 712 Sumenep Sumenep Nano Longline 1 3 222 712 Sumenep Sumenep Small Dropline 1 3 222 712 Sumenep Small Dropline 401 3398 223 712 Sumenep Small Dropline 49 392 224 712 Pagatan Tanah Bumbu Small Dropline 2 10 225 713 PP. Filial Klandasan Balikpapan | 214 | 712 | Dungkek | Sumenep | Medium | Dropline | 1 | 12 |
| 217712Pagerungan BesarSumenepNanoLongline14218712Pagerungan BesarSumenepSmallLongline425219712SumenepSumenepMediumDropline228220712SumenepSumenepNanoDropline14221712SumenepSumenepNanoLongline13222712SumenepSumenepSmallDropline4013398223712SumenepSumenepSmallLongline49392224712PagatanTanah BumbuSmallDropline210225713PP. Filial KlandasanBalikpapanNanoDropline28226713PP. Filial KlandasanBalikpapanSmallDropline23132227713PP. KlandasanBalikpapanSmallDropline321228713PP. Manggar BaruBalikpapanMediumDropline17303229713PP. Manggar BaruBalikpapanSmallLongline844230713PP. Tanjung PandanBelitungNanoTrap13231713PP. Tanjung PandanBelitungSmallDropline15 | 215 | 712 | Dungkek | Sumenep | Small | Dropline | 3 | 22 |
| 218 712 Pagerungan Besar Sumenep Small Longline 4 25 219 712 Sumenep Medium Dropline 2 28 220 712 Sumenep Sumenep Nano Dropline 1 4 221 712 Sumenep Sumenep Nano Longline 1 3 222 712 Sumenep Sumenep Small Dropline 401 3398 223 712 Sumenep Sumenep Small Longline 49 392 224 712 Pagatan Tanah Bumbu Small Dropline 2 10 225 713 PP. Filial Klandasan Balikpapan Nano Dropline 2 8 226 713 PP. Klandasan Balikpapan Small Dropline 3 21 228 713 PP. Manggar Baru Balikpapan Medium Dropline 17 303 229< | 216 | 712 | | Sumenep | Small | Dropline | 7 | 51 |
| 219 712 Sumenep Medium Dropline 2 28 220 712 Sumenep Sumenep Nano Dropline 1 4 221 712 Sumenep Sumenep Nano Longline 1 3 222 712 Sumenep Sumenep Small Dropline 401 3398 223 712 Sumenep Sumenep Small Longline 49 392 224 712 Pagatan Tanah Bumbu Small Dropline 2 10 225 713 PP. Filial Klandasan Balikpapan Nano Dropline 2 8 226 713 PP. Filial Klandasan Balikpapan Small Dropline 23 132 227 713 PP. Klandasan Balikpapan Small Dropline 3 21 228 713 PP. Manggar Baru Balikpapan Small Longline 8 44 <t< td=""><td>217</td><td>712</td><td>Pagerungan Besar</td><td></td><td>Nano</td><td>Longline</td><td>1</td><td>4</td></t<> | 217 | 712 | Pagerungan Besar | | Nano | Longline | 1 | 4 |
| 220 712 Sumenep Nano Dropline 1 4 221 712 Sumenep Sumenep Nano Longline 1 3 222 712 Sumenep Sumenep Small Dropline 401 3398 223 712 Sumenep Small Longline 49 392 224 712 Pagatan Tanah Bumbu Small Dropline 2 10 225 713 PP. Filial Klandasan Balikpapan Nano Dropline 2 8 226 713 PP. Filial Klandasan Balikpapan Small Dropline 23 132 227 713 PP. Klandasan Balikpapan Small Dropline 3 21 228 713 PP. Manggar Baru Balikpapan Medium Dropline 17 303 229 713 PP. Tanjung Pandan Belitung Nano Trap 1 3 231 | 218 | 712 | Pagerungan Besar | Sumenep | Small | Longline | 4 | 25 |
| 221 712 Sumenep Sumenep Nano Longline 1 3 222 712 Sumenep Sumenep Small Dropline 401 3398 223 712 Sumenep Sumenep Small Longline 49 392 224 712 Pagatan Tanah Bumbu Small Dropline 2 10 225 713 PP. Filial Klandasan Balikpapan Nano Dropline 2 8 226 713 PP. Filial Klandasan Balikpapan Small Dropline 23 132 227 713 PP. Klandasan Balikpapan Small Dropline 3 21 228 713 PP. Manggar Baru Balikpapan Medium Dropline 17 303 229 713 PP. Manggar Baru Balikpapan Small Longline 8 44 230 713 PP. Tanjung Pandan Belitung Nano Trap 1 | 219 | 712 | Sumenep | Sumenep | Medium | Dropline | 2 | 28 |
| 222 712 Sumenep Sumenep Small Dropline 401 3398 223 712 Sumenep Small Longline 49 392 224 712 Pagatan Tanah Bumbu Small Dropline 2 10 225 713 PP. Filial Klandasan Balikpapan Nano Dropline 2 8 226 713 PP. Filial Klandasan Balikpapan Small Dropline 23 132 227 713 PP. Klandasan Balikpapan Small Dropline 3 21 228 713 PP. Manggar Baru Balikpapan Medium Dropline 17 303 229 713 PP. Manggar Baru Balikpapan Small Longline 8 44 230 713 PP. Tanjung Pandan Belitung Nano Trap 1 3 231 713 PP. Tanjung Pandan Belitung Small Dropline 1 5 | 220 | 712 | Sumenep | Sumenep | Nano | Dropline | 1 | 4 |
| 222 712 Sumenep Sumenep Small Dropline 401 3398 223 712 Sumenep Small Longline 49 392 224 712 Pagatan Tanah Bumbu Small Dropline 2 10 225 713 PP. Filial Klandasan Balikpapan Nano Dropline 2 8 226 713 PP. Filial Klandasan Balikpapan Small Dropline 23 132 227 713 PP. Klandasan Balikpapan Small Dropline 3 21 228 713 PP. Manggar Baru Balikpapan Medium Dropline 17 303 229 713 PP. Manggar Baru Balikpapan Small Longline 8 44 230 713 PP. Tanjung Pandan Belitung Nano Trap 1 3 231 713 PP. Tanjung Pandan Belitung Small Dropline 1 5 | 221 | 712 | Sumenep | Sumenep | Nano | Longline | 1 | 3 |
| 223712SumenepSumenepSmallLongline49392224712PagatanTanah BumbuSmallDropline210225713PP. Filial KlandasanBalikpapanNanoDropline28226713PP. Filial KlandasanBalikpapanSmallDropline23132227713PP. KlandasanBalikpapanSmallDropline321228713PP. Manggar BaruBalikpapanMediumDropline17303229713PP. Manggar BaruBalikpapanSmallLongline844230713PP. Tanjung PandanBelitungNanoTrap13231713PP. Tanjung PandanBelitungSmallDropline15 | | | | | | | 401 | 3398 |
| 224712PagatanTanah BumbuSmallDropline210225713PP. Filial KlandasanBalikpapanNanoDropline28226713PP. Filial KlandasanBalikpapanSmallDropline23132227713PP. KlandasanBalikpapanSmallDropline321228713PP. Manggar BaruBalikpapanMediumDropline17303229713PP. Manggar BaruBalikpapanSmallLongline844230713PP. Tanjung PandanBelitungNanoTrap13231713PP. Tanjung PandanBelitungSmallDropline15 | 223 | 712 | Sumenep | = | Small | | 49 | 392 |
| 226713PP. Filial KlandasanBalikpapanSmallDropline23132227713PP. KlandasanBalikpapanSmallDropline321228713PP. Manggar BaruBalikpapanMediumDropline17303229713PP. Manggar BaruBalikpapanSmallLongline844230713PP. Tanjung PandanBelitungNanoTrap13231713PP. Tanjung PandanBelitungSmallDropline15 | 224 | 712 | | Tanah Bumbu | Small | Dropline | 2 | 10 |
| 226713PP. Filial KlandasanBalikpapanSmallDropline23132227713PP. KlandasanBalikpapanSmallDropline321228713PP. Manggar BaruBalikpapanMediumDropline17303229713PP. Manggar BaruBalikpapanSmallLongline844230713PP. Tanjung PandanBelitungNanoTrap13231713PP. Tanjung PandanBelitungSmallDropline15 | | | 9 | | Nano | | | |
| 227713PP. KlandasanBalikpapanSmallDropline321228713PP. Manggar BaruBalikpapanMediumDropline17303229713PP. Manggar BaruBalikpapanSmallLongline844230713PP. Tanjung PandanBelitungNanoTrap13231713PP. Tanjung PandanBelitungSmallDropline15 | | | | | | | | |
| 228713PP. Manggar BaruBalikpapanMediumDropline17303229713PP. Manggar BaruBalikpapanSmallLongline844230713PP. Tanjung PandanBelitungNanoTrap13231713PP. Tanjung PandanBelitungSmallDropline15 | | | | | | | | |
| 229713PP. Manggar BaruBalikpapanSmallLongline844230713PP. Tanjung PandanBelitungNanoTrap13231713PP. Tanjung PandanBelitungSmallDropline15 | | | | | | | | |
| 230713PP. Tanjung PandanBelitungNanoTrap13231713PP. Tanjung PandanBelitungSmallDropline15 | | | | | | | | |
| 231 713 PP. Tanjung Pandan Belitung Small Dropline 1 5 | | | | | | | | |
| | | | | | | | | |
| | | | | | Small | | 4 | 21 |

Table 2.14: Total Number and Gross Tonnage of Snapper Fishing Boats by Main Target WPP, Registration Port, Home District (Kabupaten), Boat Size Category and Type of Fishing Gear. (Nano < 5 GT, Small 5-< 10 GT, Medium 10-30 GT, Large > 30 GT)

| Row | WPP | Registration Port | Home District | Boat Size | Gear | N | Total GT |
|-------------------|--------------|----------------------------|---------------------|------------------------|----------|---------|----------|
| 233 | 713 | Lok Tuan | Bontang | Nano | Dropline | 1 | 1 |
| 234 | 713 | Lok Tuan | Bontang | Nano | Mixgears | 3 | 12 |
| 235 | 713 | PP. Tanjung Limau | Bontang | Nano | Dropline | 5 | 11 |
| 236 | 713 | PP. Tanjung Limau | Bontang | Small | Dropline | 4 | 24 |
| 237 | 713 | Tanjung Laut | Bontang | Nano | Dropline | 1 | 1 |
| 238 | 713 | Dannuang | Bulukumba | Nano | Mixgears | 20 | 20 |
| 239 | 713 | Kalumeme | Bulukumba | Nano | Mixgears | 20 | 20 |
| 240 | 713 | Kota Bulukumba | Bulukumba | Nano | Mixgears | 300 | 300 |
| 241 | 713 | Para-para | Bulukumba | Small | Dropline | 20 | 120 |
| 242 | 713 | PP. Soro Kempo | Dompu | Nano | Longline | 300 | 300 |
| 243 | 713 | PP. Labean | Donggala | Nano | Dropline | 27 | 24 |
| 244 | 713 | Anawoi | Kolaka | Medium | Trap | 5 | 64 |
| 245 | 713 | Gang Kakap, Muara Jawa | Kutai Kartanegara | Nano | Longline | 20 | 60 |
| 246 | 713 | Kampung Terusan | Kutai Kartanegara | Small | Longline | 10 | 85 |
| 247 | 713 | Kuala Samboja | Kutai Kartanegara | Small | Longline | 3 | 15 |
| 248 | 713 | Pantai Biru Kersik | Kutai Kartanegara | Nano | Dropline | 16 | 48 |
| 249 | 713 | Semangkok | Kutai Kartanegara | Nano | Dropline | 10 | 31 |
| 250 | 713 | Gang Mulia, Kampung Kajang | Kutai Timur | Small | Dropline | 1 | 5 |
| 250 | 713 | Maloy | Kutai Timur | Small | Dropline | 1 | 5 |
| 252 | 713 | Muara Selangkau | Kutai Timur | Nano | Dropline | 40 | 120 |
| 252 | 713 | Majene | Majene | Nano | Mixgears | 52 | 156 |
| 254 | 713 | Majene | Majene | Small | Dropline | 1 | 7 |
| 255 | 713 | Majene | Majene | Small | Longline | 12 | 84 |
| 256 | 713 | Mamuju | Mamuju | Nano | Dropline | 31 | 93 |
| 257 | 713 | Mamuju | Mamuju | Small | Dropline | 4 | 20 |
| 258 | 713 | PP. Labuhan Bajo | Manggarai Barat | Nano | Dropline | 40 | 15 |
| $\frac{258}{259}$ | 713 | PP. Konge | Nagekeo | Nano | Dropline | 50 | 16 |
| $\frac{259}{260}$ | 713 | Muara Pasir | Paser | Nano | Longline | 10 | 20 |
| 261 | 713 | PP. Bajomulyo | Pati | Large | Longline | 3 | 130 |
| 262 | 713 | Kampung Pejala | | Small | _ | 3 17 | 85 |
| 263 | 713 | Logpond CV. Alas | Penajam Paser Utara | Nano | Mixgears | 26 | 78 |
| | | | Penajam Paser Utara | Small | Dropline | | 20 |
| 264 | $713 \\ 713$ | Logpond CV. Alas | Penajam Paser Utara | Nano | Dropline | 4 | 42 |
| 265 | | Logpond SDR | Penajam Paser Utara | | Dropline | 14 | |
| 266 | 713 | Muara Tunan | Penajam Paser Utara | Nano | Dropline | 40 | 120 |
| 267 | 713 | Nenang | Penajam Paser Utara | Small | Trap | 50 | 253 |
| 268 | 713 | PP. Mayangan | Probolinggo | Medium | Longline | 1 | 27 |
| 269 | 713 | PP. Kenyamukan | Sangatta | Medium | Dropline | 3 | 32 |
| 270 | 713 | PP. Kenyamukan | Sangatta | Nano | Dropline | 40 | 40 |
| 271 | 713 | PP. Kenyamukan | Sangatta | Small | Dropline | 11 | 75 10 |
| 272 | 713 | PP. Sangatta | Sangatta | Medium | Dropline | 1 | 10 |
| 273 | 713 | PP. Sangatta | Sangatta | Small | Dropline | 5 | 31 |
| 274 | 713 | Labuan Sangoro | Sumbawa | Nano | Longline | 20 | 37 |
| 275 | 713 | Labuan Sumbawa | Sumbawa | Large | Dropline | 1 | 34 |
| 276 | 713 | Labuan Terata | Sumbawa | Nano | Dropline | 4 | 7 |
| 277 | 713 | Labuhan Sumbawa | Sumbawa | Medium | Dropline | 1 | 12 |
| 278 | 713 | Labuhan Sumbawa | Sumbawa | Small | Dropline | 7 | 36 |
| 279 | 713 | Sumbawa | Sumbawa | Nano | Longline | 50 | 50 |
| 280 | 713 | PP. Beba | Takalar | Medium | Dropline | 26 | 362 |
| 281 | 713 | PP. Beba | Takalar | Medium | Gillnet | 14 | 215 |
| 282 | 713 | PP. Beba | Takalar | Medium | Longline | 82 | 1003 |
| 283 | 713 | PP. Beba | Takalar | Nano | Longline | 1 | 3 |
| 284 | 713 | PP. Paotere | Takalar | Medium | Dropline | 1 | 12 |
| 285 | 713 | PP. Paotere | Takalar | Small | Dropline | 1 | 8 |
| 286 | 713 | PP. Paotere | Takalar | Small | Longline | 3 | 24 |
| 287 | 714 | Kabola | Alor | Nano | Dropline | 15 | 10 |
| 288 | 714 | Kokar | Alor | Nano | Dropline | 100 | 88 |
| 289 | 714 | Banggai Kepulauan | Banggai Kepulauan | Nano | Dropline | 10 | 10 |
| 290 | 714 | Banggai Laut | Banggai Laut | Nano | Dropline | 50 | 50 |

Table 2.14: Total Number and Gross Tonnage of Snapper Fishing Boats by Main Target WPP, Registration Port, Home District (Kabupaten), Boat Size Category and Type of Fishing Gear. (Nano < 5 GT, Small 5-< 10 GT, Medium 10-30 GT, Large > 30 GT)

| Row | WPP | Registration Port | Home District | Boat Size | Gear | N | Total GT |
|--------------|-----|---------------------------|-----------------------|------------------------|----------|--------|----------|
| 291 | 714 | Bontosi | Banggai Laut | Nano | Dropline | 2 | 5 |
| 292 | 714 | Kasuari | Banggai Laut | Nano | Longline | 18 | 21 |
| 293 | 714 | Matanga | Banggai Laut | Nano | Longline | 5 | 4 |
| 294 | 714 | Sonit | Banggai Laut | Nano | Longline | 3 | 9 |
| 295 | 714 | Tinakin | Banggai Laut | Nano | Dropline | 1 | 1 |
| 296 | 714 | PP. Tanjung Pandan | Belitung | Small | Dropline | 1 | 6 |
| 297 | 714 | PPI Soropia | Konawe | Medium | Trap | 1 | 12 |
| 298 | 714 | PPI Soropia | Konawe | Nano | Trap | 2 | 1 |
| 299 | 714 | Labengki | Konawe Utara | Nano | Dropline | 4 | 5 |
| 300 | 714 | Labengki | Konawe Utara | Nano | Longline | 1 | 1 |
| 301 | 714 | Labengki | Konawe Utara | Nano | Mixgears | 5 | 5 |
| 302 | 714 | Batu Lubang | Kota Ambon | Nano | Dropline | 30 | 53 |
| 303 | 714 | Asilulu | Maluku Tengah | Nano | Dropline | 30 | 56 |
| 304 | 714 | PP. Tulehu | Maluku Tengah | Large | Dropline | 1 | 34 |
| 305 | 714 | Kampung Barbar | Maluku Tenggara Barat | Nano | Dropline | 6 | 12 |
| 306 | 714 | Pasar Baru Omele Saumlaki | Maluku Tenggara Barat | Nano | Dropline | 6 | 13 |
| 307 | 714 | Pasar Baru Omele Saumlaki | Maluku Tenggara Barat | Nano | Longline | 1 | 3 |
| 308 | 714 | Pasar Lama Saumlaki | Maluku Tenggara Barat | Nano | Dropline | 1 | 2 |
| 309 | 714 | Saumlaki | Maluku Tenggara Barat | Nano | Dropline | 3 | 8 |
| 310 | 714 | PP. Kema | Minahasa Utara | Large | Dropline | 1 | 30 |
| 311 | 714 | Desa Bahonsuai | Morowali | Nano | Dropline | 2 | 2 |
| 312 | 714 | Desa Umbele | Morowali | Nano | Dropline | 2 | 2 |
| 313 | 714 | Desa Umbele | Morowali | Nano | Longline | 1 | 1 |
| 314 | 714 | Limbo | Pulau Taliabu | Nano | Mixgears | 30 | 18 |
| 315 | 714 | Dusun Anauni | Seram Bagian Barat | Nano | Dropline | 15 | 15 |
| 316 | 714 | Dusun Anauni | Seram Bagian Barat | Nano | Longline | 35 | 44 |
| 317 | 714 | Dusun Huaroa | Seram Bagian Barat | Nano | Dropline | 50 | 74 |
| 318 | 714 | Dusun Huhua | Seram Bagian Barat | Nano | Mixgears | 20 | 27 |
| 319 | 714 | Dusun Naeselan | Seram Bagian Barat | Nano | Mixgears | 20 | 33 |
| 320 | 714 | Dusun Pattinea | Seram Bagian Barat | Nano | Mixgears | 50 | 67 |
| 321 | 714 | Dusun Pohon Batu | Seram Bagian Barat | Nano | Dropline | 30 | 43 |
| 322 | 714 | Dusun Waisela | Seram Bagian Barat | Nano | Dropline | 5 | 7 |
| 323 | 714 | Dusun Waisela | Seram Bagian Barat | Nano | Longline | 10 | 14 |
| 324 | 714 | Dusun Wayohong | Seram Bagian Barat | Nano | Dropline | 10 | 12 |
| 325 | 714 | Langgur Tual | Tual | Medium | Longline | 1 | 15 |
| 326 | 714 | Langgur Tual | Tual | Small | Longline | 2 | 13 |
| 327 | 714 | Mangon Tual | Tual | Small | Dropline | 1 | 7 |
| 328 | 714 | PP. Tual | Tual | Large | Dropline | 1 | 36 |
| 329 | 714 | PP. Tual | Tual | Medium | Dropline | 2 | 47 |
| 330 | 714 | PP. Tual | Tual | Medium | Longline | 3 | 62 |
| 331 | 714 | PP. Tual | Tual | Nano | Dropline | 1 | 2 |
| 332 | 714 | PP. Tual | Tual | Nano | Longline | 1 | 4 |
| 333 | 714 | PP. Tual | Tual | Small | Dropline | 2 | 13 |
| 334 | 714 | PP. Tual | Tual | Small | Longline | 3 | 18 |
| 335 | 714 | Watdek | Tual | Small | Mixgears | 5 | 32 |
| 336 | 714 | Binongko | Wakatobi | Medium | Dropline | 1 | 13 |
| 337 | 714 | Binongko | Wakatobi | Nano | Dropline | 28 | 16 |
| 338 | 714 | Dermaga Desa Wali | Wakatobi | Small | Dropline | 1 | 5 |
| 339 | 714 | Desa Lagongga | Wakatobi | Nano | Dropline | 7 | 26 |
| 340 | 714 | Desa Lagongga | Wakatobi | Small | Dropline | 1 | 6 |
| 341 | 714 | Desa Wali | Wakatobi | Nano | Dropline | 2 | 8 |
| 342 | 714 | Pelabuhan Lagelewa | Wakatobi | Nano | Dropline | 1 | 3 |
| 343 | 715 | Pagimana | Banggai | Nano | Dropline | 3 | 4 |
| 344 | 715 | Pagimana | Banggai | Nano | Mixgears | 60 | 48 |
| 345 | 715 | Pangkalaseang | Banggai | Nano | Dropline | 10 | 10 |
| 346 | 715 | Kampung Sekar | Fakfak | Nano | Dropline | 7 | 7 |
| $340 \\ 347$ | 715 | Kampung Sosar, Kokas | Fakfak | Nano | Dropline | 7 | 7 |
| 348 | 715 | Kampung Ugar | Fakfak | Nano | Dropline | 17 | 11 |
| 940 | 110 | rampung Ogai | ranian | rano | оторине | Τ (| 11 |

Table 2.14: Total Number and Gross Tonnage of Snapper Fishing Boats by Main Target WPP, Registration Port, Home District (Kabupaten), Boat Size Category and Type of Fishing Gear. (Nano < 5 GT, Small 5-< 10 GT, Medium 10-30 GT, Large > 30 GT)

| 149 1715 Pasar Sorpeha Fakfak Nano Dropline 7 17 206 | Row | WPP | Registration Port | Home District | Boat Size | Gear | N | Total GT |
|--|-----|-----|-----------------------|--------------------|-----------|----------|------|----------|
| 1515 P.P. Fakfak Fakfak Medium Longline 3 46 152 Ti5 P.P. Fakfak Fakfak Small Longline 3 19 153 Ti5 Bacan Halmahera Selatan Nano Dropline 30 18 154 Ti5 Bacan Halmahera Selatan Nano Dropline 6 2 155 Ti5 Bacan Barat Halmahera Selatan Nano Dropline 6 2 156 Ti5 Bacan Engah Halmahera Selatan Nano Dropline 6 2 157 Ti5 Bacan Tengah Halmahera Selatan Nano Dropline 6 2 158 Ti5 Bacan Utara Halmahera Selatan Nano Dropline 5 2 158 Ti5 Bacan Utara Halmahera Selatan Nano Dropline 5 2 150 Ti5 Gane Barat Halmahera Selatan Nano Dropline 5 2 150 Ti5 Gane Barat Halmahera Selatan Nano Dropline 6 2 150 Ti5 Gane Barat Halmahera Selatan Nano Dropline 6 2 150 Ti5 Gane Barat Halmahera Selatan Nano Dropline 6 2 151 Ti5 Gane Barat Halmahera Selatan Nano Dropline 6 2 151 Ti5 Gane Barat Halmahera Selatan Nano Dropline 6 2 151 Ti5 Gane Barat Halmahera Selatan Nano Dropline 6 2 152 Ti5 Kep. Batang Lomang Halmahera Selatan Nano Dropline 10 13 152 Ti5 Mandioli Selatan Halmahera Selatan Nano Dropline 12 4 153 Ti5 Mandioli Selatan Halmahera Selatan Nano Dropline 13 4 154 Ti5 Pulau Oblata Halmahera Selatan Nano Dropline 13 4 155 Ti5 Pulau Oblata Halmahera Selatan Nano Dropline 10 3 157 Ti5 Pulau Oblata Halmahera Selatan Nano Dropline 10 3 157 Ti5 Pulau Oblata Halmahera Selatan Nano Dropline 10 3 157 Ti5 Pulau Oblata Halmahera Selatan Nano Dropline 10 3 157 Ti5 Pulau Oblata Halmahera Selatan Nano Dropline 10 3 157 Ti5 Pulau Oblata Halmahera Selatan Nano Dropline 10 3 157 Ti5 Pulau Oblata Halmahera Selatan Nano Dropline 10 3 157 Ti5 Pulau Parama Kaimana Large Longline 10 10 157 Ti5 Pulau Parama Seram Ba | 349 | 715 | Pasar Sorpeha | Fakfak | Nano | Dropline | 7 | 17 |
| P. Fafafak Fafafak Fafafak Small Longline 2 19 | 350 | 715 | PP. Dulan Pokpok | Fakfak | Nano | Dropline | 215 | 206 |
| 153 | 351 | 715 | PP. Fakfak | Fakfak | Medium | Longline | 3 | 46 |
| 155 | 352 | 715 | PP. Fakfak | Fakfak | Small | Longline | 2 | 19 |
| 155 | 353 | 715 | Bacan | Halmahera Selatan | Nano | Dropline | 39 | 18 |
| 356 715 Bacan Tengah Hahmahera Selatan Nano Dropline 35 11 357 715 Bacan Utara Hahmahera Selatan Nano Dropline 5 2 358 715 Bacan Utara Halmahera Selatan Nano Dropline 5 2 360 715 Gane Barat Halmahera Selatan Nano Dropline 40 15 361 715 Gane Burat Halmahera Selatan Nano Dropline 40 13 362 715 Kep Batang Lomang Halmahera Selatan Nano Dropline 7 2 4 363 715 Kepulauan Joronga Halmahera Selatan Nano Dropline 17 4 4 365 715 Mandioli Utara Halmahera Selatan Nano Dropline 17 4 4 368 715 Pulau Obi Halmahera Selatan Nano Dropline 13 4 4 4 4 4 | 354 | 715 | Bacan | Halmahera Selatan | Nano | Mixgears | 1 | 0 |
| 157 1715 Bacan Utura | 355 | 715 | Bacan Barat | Halmahera Selatan | Nano | Dropline | 6 | 2 |
| 158 | 356 | 715 | Bacan Tengah | | Nano | Dropline | 35 | 11 |
| 359 715 Dess Lalei Halmahera Selatan Nano Dropline 29 17 360 715 Gane Barat Halmahera Selatan Nano Dropline 10 13 362 715 Kep. Batang Lomang Halmahera Selatan Nano Dropline 7 2 364 715 Mandioli Selatan Halmahera Selatan Nano Dropline 13 4 365 715 Mandioli Utara Halmahera Selatan Nano Dropline 17 5 366 715 Puau Obilatu Halmahera Selatan Nano Dropline 17 5 367 715 Pulau Obi Halmahera Selatan Nano Dropline 13 4 368 715 Pulau Obi Halmahera Timur Nano Dropline 17 7 7 369 715 Kaimana Kaimana Kaimana Nano Dropline 8 78 370 715 Kaimana Kaimana </td <td>357</td> <td></td> <td>Bacan Timur</td> <td>Halmahera Selatan</td> <td>Nano</td> <td>Dropline</td> <td>4</td> <td>1</td> | 357 | | Bacan Timur | Halmahera Selatan | Nano | Dropline | 4 | 1 |
| 360 715 Gane Barat Halmahera Selatan Nano Dropline 40 13 361 715 Kep. Batang Lomang Halmahera Selatan Nano Dropline 12 4 363 715 Kep. Batang Lomang Halmahera Selatan Nano Dropline 7 2 364 715 Mandioli Selatan Halmahera Selatan Nano Dropline 13 4 365 715 Mandioli Utara Halmahera Selatan Nano Dropline 10 3 367 715 Pulau Obi Halmahera Selatan Nano Dropline 17 7 368 715 Buli Halmahera Timur Nano Dropline 27 7 368 715 Balmahera Timur Nano Dropline 48 78 370 715 Kaimana Kaimana Large Dropline 2 61 371 715 PU. Kaimana Kaimana Large Longthee 6 </td <td>358</td> <td></td> <td>Bacan Utara</td> <td>Halmahera Selatan</td> <td>Nano</td> <td>Dropline</td> <td>5</td> <td>2</td> | 358 | | Bacan Utara | Halmahera Selatan | Nano | Dropline | 5 | 2 |
| 361 715 Gane Timur Selatan Halmahera Selatan Nano Dropline 40 13 362 715 Kep. Batang Lomang Halmahera Selatan Nano Dropline 7 2 364 715 Mandioli Selatan Halmahera Selatan Nano Dropline 1 2 366 715 Mandioli Utara Halmahera Selatan Nano Dropline 10 3 367 715 Pulau Obilatu Halmahera Selatan Nano Dropline 10 3 367 715 Pulau Obi Halmahera Timur Nano Dropline 13 44 368 715 Buli Halmahera Timur Nano Dropline 48 78 369 715 Bula Obi Halmahera Timur Nano Dropline 48 78 368 715 Dulau Almaha Kaimana Large Longline 6 101 377 715 PU. Kaimana Kaimana Large | 359 | | Desa Lalei | Halmahera Selatan | Nano | Dropline | 29 | 17 |
| 362 715 Kep, Batang Lomang Halmahera Selatan Nano Dropline 12 4 363 715 Mandioli Selatan Halmahera Selatan Nano Dropline 13 4 365 715 Mandioli Utara Halmahera Selatan Nano Dropline 17 5 366 715 Pulau Obi Halmahera Selatan Nano Dropline 13 44 368 715 Pulau Obi Halmahera Timur Nano Dropline 13 44 368 715 Buli Halmahera Timur Nano Dropline 13 75 369 715 Halmahera Timur Nano Dropline 48 78 370 715 Kaimana Kaimana Nano Dropline 53 53 371 715 PU. Kaimana Kaimana Medium Longline 6 101 372 715 PP. Kema Minahasa Utara Medium Dropline 8 | 360 | 715 | Gane Barat | Halmahera Selatan | Nano | | | 5 |
| 363 715 Kepulanan Joronga Halmahera Selatan Nano Dropline 7 2 364 715 Mandioli Selatan Halmahera Selatan Nano Dropline 17 5 366 715 Puau Obilatu Halmahera Selatan Nano Dropline 10 3 367 715 Pulau Obi Halmahera Selatan Nano Dropline 13 4 368 715 Pulau Obi Halmahera Timur Nano Dropline 18 4 368 715 Buli Halmahera Timur Nano Dropline 48 78 367 715 Kaimana Kaimana Dropline 48 78 371 715 Kaimana Kaimana Large Longline 2 61 372 715 Pu. Kaimana Kaimana Large Dropline 8 339 372 715 Desa Pantai Pos, Bula Seram Bagian Timur Nano Dropline 10 | | | Gane Timur Selatan | Halmahera Selatan | Nano | Dropline | 40 | 13 |
| 364 715 Mandioli Selatan Halmahera Selatan Nano Dropline 13 4 365 715 Mandioli Utara Halmahera Selatan Nano Dropline 10 3 367 715 Pulau Obi Halmahera Fimur Nano Dropline 13 44 367 715 Bulu Obi Halmahera Fimur Nano Dropline 7 7 369 715 Halmahera Timur Halmahera Timur Nano Dropline 53 53 370 715 Kaimana Kaimana Large Longline 6 61 372 715 PU. Kaimana Kaimana Medium Longline 6 101 372 715 PP. Kema Minahasa Utara Medium Dropline 8 339 374 715 PP. Kema Minahasa Utara Medium Dropline 10 3 375 715 Desa Sears, Bula Seram Bagian Timur Nano Dropli | 362 | 715 | Kep. Batang Lomang | Halmahera Selatan | Nano | Dropline | 12 | 4 |
| Separation | 363 | | Kepulauan Joronga | Halmahera Selatan | Nano | Dropline | | 2 |
| 366 715 Puan Obilatu Halmahera Selatan Nano Dropline 10 3 367 715 Pulau Obi Halmahera Selatan Nano Dropline 7 7 368 715 Buli Halmahera Timur Nano Dropline 7 7 369 715 Halmahera Timur Nano Dropline 48 78 370 715 Kaimana Kaimana Nano Dropline 53 53 371 715 PU. Kaimana Kaimana Large Longline 6 101 372 715 PU. Kaimana Kaimana Large Longline 6 101 372 715 PP. Kema Minahasa Utara Large Dropline 6 101 373 715 Desa Pantai Pos, Bula Seram Bagian Timur Nano Dropline 10 20 377 715 Desa Waru Seram Bagian Timur Nano Dropline 50 90 <td>364</td> <td>715</td> <td>Mandioli Selatan</td> <td>Halmahera Selatan</td> <td>Nano</td> <td></td> <td>13</td> <td>4</td> | 364 | 715 | Mandioli Selatan | Halmahera Selatan | Nano | | 13 | 4 |
| 367 715 Pulau Obi Halmahera Selatan Nano Dropline 7 7 368 715 Buli Halmahera Timur Nano Dropline 7 7 369 715 Halmahera Timur Nano Dropline 48 78 370 715 Kaimana Kaimana Nano Dropline 53 53 371 715 PU. Kaimana Kaimana Large Longline 6 101 372 715 PV. Kaimana Minahasa Utara Large Dropline 8 339 373 715 PP. Kema Minahasa Utara Medium Dropline 8 339 375 715 Desa Pantai Pos, Bula Seram Bagian Timur Nano Dropline 10 20 376 715 Desa Sesar, Bula Seram Bagian Timur Nano Dropline 50 90 377 715 Sofifi Sofifi Nano Dropline 50 92 <td>365</td> <td>715</td> <td>Mandioli Utara</td> <td></td> <td>Nano</td> <td>Dropline</td> <td>17</td> <td>5</td> | 365 | 715 | Mandioli Utara | | Nano | Dropline | 17 | 5 |
| 368 715 Buli Halmahera Timur Nano Dropline 7 7 369 715 Halmahera Timur Nano Dropline 48 78 370 715 Kaimana Kaimana Nano Dropline 2 61 371 715 PU. Kaimana Kaimana Medium Longline 6 101 372 715 PP. Kema Minahasa Utara Large Dropline 8 339 374 715 PP. Kema Minahasa Utara Large Dropline 12 349 375 715 Desa Pantai Pos, Bula Seram Bagian Timur Nano Dropline 10 20 376 715 Desa Sesar, Bula Seram Bagian Timur Nano Dropline 50 90 377 715 Desa Waru Seram Bagian Timur Nano Dropline 50 90 378 715 Senabatan Puri Sorong Sorong Medium Dropline 50 | 366 | 715 | Puau Obilatu | Halmahera Selatan | Nano | Dropline | 10 | 3 |
| 369 715 Halmahera Timur Halmahera Timur Nano Dropline 48 78 370 715 Kaimana Kaimana Nano Dropline 53 53 371 715 PU. Kaimana Kaimana Large Longline 2 61 372 715 PP. Kema Minahasa Utara Large Dropline 8 339 374 715 PP. Kema Minahasa Utara Medium Dropline 12 349 375 715 Desa Pantai Pos, Bula Seram Bagian Timur Nano Dropline 10 20 376 715 Desa Sesar, Bula Seram Bagian Timur Nano Dropline 50 90 377 715 Desa Waru Seram Bagian Timur Nano Dropline 50 90 378 715 Soffi Soffi Nano Dropline 50 92 378 715 Soffi Soffi Nano Dropline 10 | 367 | 715 | Pulau Obi | Halmahera Selatan | Nano | Dropline | 137 | 44 |
| 370 715 Kaimana Kaimana Nano Dropline 53 53 371 715 PU. Kaimana Kaimana Large Longline 2 61 372 715 PV. Kaimana Kaimana Medium Longline 6 101 373 715 PP. Kema Minahasa Utara Medium Dropline 8 339 374 715 PP. Kema Minahasa Utara Medium Dropline 12 349 375 715 Desa Pantai Pos, Bula Seram Bagian Timur Nano Dropline 10 20 376 715 Desa Sesar, Bula Seram Bagian Timur Nano Dropline 50 90 377 715 Desa Waru Seram Bagian Timur Nano Dropline 50 90 379 715 Sofifi Sofifi Nano Dropline 50 90 380 715 Jembatan Puri Sorong Sorong Medium Dropline | 368 | 715 | Buli | Halmahera Timur | Nano | Dropline | 7 | 7 |
| 371 715 PU. Kaimana Kaimana Large Longline 2 61 372 715 PU. Kaimana Kaimana Medium Longline 6 101 373 715 PP. Kema Minahasa Utara Medium Dropline 12 349 375 715 Desa Pantai Pos, Bula Seram Bagian Timur Nano Dropline 10 20 376 715 Desa Saer, Bula Seram Bagian Timur Nano Dropline 50 90 376 715 Desa Waru Seram Bagian Timur Nano Dropline 50 90 378 715 Pulau Parang Seram Bagian Timur Nano Dropline 50 90 378 715 Sofifi Sofifi Nano Dropline 50 92 381 715 Jembatan Puri Sorong Sorong Medium Dropline 5 94 381 715 P. Sorong Sorong Medium Miscears </td <td>369</td> <td>715</td> <td>Halmahera Timur</td> <td>Halmahera Timur</td> <td>Nano</td> <td>Dropline</td> <td>48</td> <td>78</td> | 369 | 715 | Halmahera Timur | Halmahera Timur | Nano | Dropline | 48 | 78 |
| 372 715 PU. Kaimana Kaimana Medium Longline 6 101 373 715 PP. Kema Minahasa Utara Large Dropline 8 339 374 715 PP. Kema Minahasa Utara Medium Dropline 12 349 375 715 Desa Pantai Pos, Bula Seram Bagian Timur Nano Dropline 50 50 376 715 Desa Sesar, Bula Seram Bagian Timur Nano Dropline 50 90 377 715 Desa Sesar, Bula Seram Bagian Timur Nano Dropline 50 90 378 715 Pulau Parang Seram Bagian Timur Nano Dropline 50 92 379 715 Jembatan Puri Sorong Sorong Medium Dropline 50 92 381 715 Jembatan Puri Sorong Sorong Medium Dropline 8 145 382 715 P.P. Sorong Sorong Me | 370 | 715 | Kaimana | Kaimana | Nano | Dropline | 53 | 53 |
| 373 715 PP. Kema Minahasa Utara Large Dropline 8 339 374 715 PP. Kema Minahasa Utara Medium Dropline 12 349 375 715 Desa Pantai Pos, Bula Seram Bagian Timur Nano Dropline 30 50 376 715 Desa Sesar, Bula Seram Bagian Timur Nano Dropline 50 90 377 715 Desa Waru Seram Bagian Timur Nano Dropline 50 90 378 715 Pulau Parang Seram Bagian Timur Nano Dropline 50 92 379 715 Sofifi Sofifi Nano Dropline 50 92 379 T15 Penbatan Puri Sorong Sorong Medium Dropline 5 94 381 715 Jembatan Puri Sorong Sorong Medium Dropline 8 145 382 715 PP. Sorong Sorong Medium | 371 | 715 | PU. Kaimana | Kaimana | Large | Longline | 2 | 61 |
| 374 715 PP. Kema Minahasa Utara Medium Dropline 12 349 375 715 Desa Pantai Pos, Bula Seram Bagian Timur Nano Dropline 10 20 376 715 Desa Sesar, Bula Seram Bagian Timur Nano Dropline 50 90 377 715 Desa Waru Seram Bagian Timur Nano Dropline 50 90 378 715 Pulau Parang Seram Bagian Timur Nano Dropline 50 92 379 715 Sofifi Sofifi Nano Dropline 50 92 380 715 Jembatan Puri Sorong Sorong Medium Dropline 5 94 381 715 Jembatan Puri Sorong Sorong Medium Dropline 8 145 382 715 P.P. Sorong Sorong Medium Dropline 1 17 384 715 P.P. Sorong Sorong Nano D | 372 | 715 | PU. Kaimana | Kaimana | Medium | Longline | 6 | 101 |
| 375 715 Desa Pantai Pos, Bula Seram Bagian Timur Nano Dropline 30 50 376 715 Desa Sesar, Bula Seram Bagian Timur Nano Dropline 50 90 377 715 Desa Waru Seram Bagian Timur Nano Dropline 50 90 379 715 Desa Sesar, Bula Seram Bagian Timur Nano Dropline 50 92 379 715 Posofif Sofif Nano Dropline 10 10 380 715 Jembatan Puri Sorong Sorong Medium Dropline 5 94 381 715 Jembatan Puri Sorong Sorong Medium Dropline 8 145 382 715 PP. Sorong Sorong Medium Dropline 8 145 383 715 PP. Sorong Sorong Medium Dropline 1 1 384 715 PP. Sorong Sorong Nano Droplin | 373 | 715 | PP. Kema | Minahasa Utara | Large | Dropline | 8 | 339 |
| 376 715 Desa Sesar, Bula Seram Bagian Timur Nano Dropline 10 20 377 715 Desa Waru Seram Bagian Timur Nano Dropline 50 90 378 715 Pulau Parang Seram Bagian Timur Nano Dropline 50 92 379 715 Sofifi Sofifi Nano Dropline 50 92 380 715 Jembatan Puri Sorong Sorong Medium Dropline 5 94 381 715 Jembatan Puri Sorong Sorong Medium Dropline 5 94 381 715 PP. Sorong Sorong Medium Dropline 8 145 382 715 PP. Sorong Sorong Medium Trap 9 136 385 715 PP. Sorong Sorong Nano Dropline 7 22 386 715 PP. Sorong Sorong Small Dropline 4 | 374 | 715 | PP. Kema | Minahasa Utara | Medium | Dropline | 12 | 349 |
| 377 715 Desa Waru Seram Bagian Timur Nano Dropline 50 90 378 715 Pulau Parang Seram Bagian Timur Nano Dropline 50 92 379 715 Sofifi Sofifi Nano Dropline 50 92 380 715 Jembatan Puri Sorong Sorong Medium Dropline 5 94 381 715 Jembatan Puri Sorong Sorong Medium Dropline 8 145 382 715 PP. Sorong Sorong Medium Dropline 8 145 383 715 PP. Sorong Sorong Medium Trap 9 136 385 715 PP. Sorong Sorong Medium Trap 9 136 385 715 PP. Sorong Sorong Mano Mixgears 2 6 387 715 PP. Sorong Sorong Small Dropline 4 26 | 375 | 715 | Desa Pantai Pos, Bula | Seram Bagian Timur | Nano | Dropline | 30 | 50 |
| 378 715 Pulau Parang Seram Bagian Timur Nano Dropline 50 92 379 715 Sofifi Nano Dropline 10 10 380 715 Jembatan Puri Sorong Sorong Medium Dropline 5 94 381 715 Jembatan Puri Sorong Sorong Medium Mixgears 2 26 382 715 PP. Sorong Sorong Medium Dropline 1 17 384 715 PP. Sorong Sorong Medium Trap 9 136 385 715 PP. Sorong Sorong Nano Dropline 7 22 386 715 PP. Sorong Sorong Nano Dropline 7 22 387 715 PP. Sorong Sorong Small Dropline 4 26 388 715 PP. Sorong Sorong Small Trap 2 18 389 | 376 | 715 | Desa Sesar, Bula | Seram Bagian Timur | Nano | Dropline | 10 | 20 |
| 379 715 Sofifi Sofifi Nano Dropline 10 10 380 715 Jembatan Puri Sorong Sorong Medium Dropline 5 94 381 715 Jembatan Puri Sorong Sorong Medium Dropline 8 145 382 715 PP. Sorong Sorong Medium Dropline 1 17 384 715 PP. Sorong Sorong Medium Longline 1 17 384 715 PP. Sorong Sorong Medium Trap 9 136 385 715 PP. Sorong Sorong Nano Dropline 7 22 386 715 PP. Sorong Sorong Small Dropline 4 26 387 715 PP. Sorong Sorong Small Dropline 4 26 388 715 PP. Sorong Sorong Small Trap 2 18 <td< td=""><td>377</td><td>715</td><td>Desa Waru</td><td></td><td>Nano</td><td>Dropline</td><td>50</td><td>90</td></td<> | 377 | 715 | Desa Waru | | Nano | Dropline | 50 | 90 |
| 380 715 Jembatan Puri Sorong Sorong Medium Dropline 5 94 381 715 Jembatan Puri Sorong Sorong Medium Mixgears 2 26 382 715 PP. Sorong Sorong Medium Dropline 8 145 383 715 PP. Sorong Sorong Medium Trap 9 136 385 715 PP. Sorong Sorong Mano Dropline 7 22 386 715 PP. Sorong Sorong Nano Mixgears 2 6 387 715 PP. Sorong Sorong Small Dropline 4 26 388 715 PP. Sorong Sorong Small Dropline 4 26 388 715 PP. Sorong Sorong Small Trap 2 18 389 716 Biduk-biduk Berau Medium Dropline 1 22 < | 378 | 715 | Pulau Parang | Seram Bagian Timur | Nano | Dropline | 50 | 92 |
| 381 715 Jembatan Puri Sorong Sorong Medium Mixgears 2 26 382 715 PP. Sorong Sorong Medium Dropline 8 145 383 715 PP. Sorong Sorong Medium Longline 1 17 384 715 PP. Sorong Sorong Medium Trap 9 136 385 715 PP. Sorong Sorong Nano Dropline 7 22 386 715 PP. Sorong Sorong Small Dropline 4 26 387 715 PP. Sorong Sorong Small Dropline 4 26 388 715 PP. Sorong Sorong Small Dropline 4 26 388 715 PP. Sorong Sorong Small Dropline 1 62 389 716 Biduk-biduk Berau Mano Dropline 1 22 391 | 379 | 715 | Sofifi | Sofifi | Nano | Dropline | 10 | 10 |
| 382 715 PP. Sorong Sorong Medium Dropline 8 145 383 715 PP. Sorong Sorong Medium Longline 1 17 384 715 PP. Sorong Sorong Medium Trap 9 136 385 715 PP. Sorong Sorong Nano Dropline 7 22 386 715 PP. Sorong Sorong Nano Mixgears 2 6 387 715 PP. Sorong Sorong Small Dropline 4 26 388 715 PP. Sorong Sorong Small Trap 2 18 389 715 Bajugan Tolitoli Nano Dropline 10 6 390 716 Biduk-biduk Berau Medium Dropline 1 22 391 716 Biduk-biduk Berau Nano Dropline 2 69 392 | 380 | 715 | Jembatan Puri Sorong | Sorong | Medium | Dropline | 5 | 94 |
| 383 715 PP. Sorong Sorong Medium Longline 1 17 384 715 PP. Sorong Sorong Medium Trap 9 136 385 715 PP. Sorong Sorong Nano Dropline 7 22 386 715 PP. Sorong Sorong Small Dropline 4 26 387 715 PP. Sorong Sorong Small Dropline 4 26 388 715 PP. Sorong Sorong Small Dropline 4 26 389 715 Bajugan Tolitoli Nano Dropline 10 6 390 716 Biduk-biduk Berau Medium Dropline 1 22 391 716 Biduk-biduk Berau Nano Dropline 23 69 392 716 Desa Tanjung Batu Berau Nano Dropline 67 201 393 | 381 | 715 | Jembatan Puri Sorong | Sorong | Medium | Mixgears | 2 | 26 |
| 384 715 PP. Sorong Sorong Medium Trap 9 136 385 715 PP. Sorong Sorong Nano Dropline 7 22 386 715 PP. Sorong Sorong Small Dropline 4 26 387 715 PP. Sorong Sorong Small Dropline 4 26 388 715 PP. Sorong Sorong Small Dropline 4 26 389 715 Bajugan Tolitoli Nano Dropline 10 6 390 716 Biduk-biduk Berau Medium Dropline 1 22 391 716 Biduk-biduk Berau Nano Dropline 23 69 392 716 Desa Tanjung Batu Berau Nano Dropline 67 201 393 716 Desa Tanjung Batu Berau Nano Dropline 1 3 394 <td>382</td> <td>715</td> <td>PP. Sorong</td> <td>Sorong</td> <td>Medium</td> <td>Dropline</td> <td>8</td> <td>145</td> | 382 | 715 | PP. Sorong | Sorong | Medium | Dropline | 8 | 145 |
| 385 715 PP. Sorong Sorong Nano Dropline 7 22 386 715 PP. Sorong Sorong Nano Mixgears 2 6 387 715 PP. Sorong Sorong Small Dropline 4 26 388 715 PP. Sorong Sorong Small Trap 2 18 389 715 Bajugan Tolitoli Nano Dropline 10 6 390 716 Biduk-biduk Berau Medium Dropline 1 22 391 716 Biduk-biduk Berau Nano Dropline 23 69 392 716 Desa Tanjung Batu Berau Nano Dropline 67 201 393 716 Desa Tanjung Batu Berau Nano Dropline 1 3 394 716 Giring-giring Berau Nano Dropline 1 3 396 | 383 | 715 | | Sorong | Medium | Longline | 1 | 17 |
| 386 715 PP. Sorong Sorong Nano Misgears 2 6 387 715 PP. Sorong Sorong Small Dropline 4 26 388 715 PP. Sorong Sorong Small Trap 2 18 389 715 Bajugan Tolitoli Nano Dropline 10 6 390 716 Biduk-biduk Berau Medium Dropline 1 22 391 716 Biduk-biduk Berau Nano Dropline 2 69 392 716 Desa Tanjung Batu Berau Nano Dropline 67 201 393 716 Desa Tanjung Batu Berau Nano Dropline 67 201 394 716 Giring-giring Berau Nano Dropline 1 3 395 716 Labuan Cermin Berau Nano Dropline 10 16 397 </td <td>384</td> <td>715</td> <td>PP. Sorong</td> <td>Sorong</td> <td>Medium</td> <td>Trap</td> <td>9</td> <td>136</td> | 384 | 715 | PP. Sorong | Sorong | Medium | Trap | 9 | 136 |
| 387715PP. SorongSorongSmallDropline426388715PP. SorongSorongSmallTrap218389715BajuganTolitoliNanoDropline106390716Biduk-bidukBerauMediumDropline122391716Biduk-bidukBerauNanoDropline2369392716Desa Tanjung BatuBerauNanoDropline67201393716Desa Tanjung BatuBerauNanoDropline67201394716Giring-giringBerauNanoDropline2266395716Labuan CerminBerauNanoDropline13396716Logpond, Batu PutihBerauNanoDropline1016397716P. DerawanBerauNanoDropline2060399716Pantai HarapanBerauNanoDropline2060399716Pulau Balikukup, Batu PutihBerauNanoTrap618400716Tanjung BatuBerauNanoTrap18401716Tanjung BatuBerauSmallTrap18402716Tanjung PerepatBerauNanoDropline513403716Teluk SulaimanBerauNanoMixgears11 <t< td=""><td>385</td><td>715</td><td>PP. Sorong</td><td>Sorong</td><td>Nano</td><td>Dropline</td><td>7</td><td>22</td></t<> | 385 | 715 | PP. Sorong | Sorong | Nano | Dropline | 7 | 22 |
| 388715PP. SorongSorongSmallTrap218389715BajuganTolitoliNanoDropline106390716Biduk-bidukBerauMediumDropline122391716Biduk-bidukBerauNanoDropline2369392716Desa Tanjung BatuBerauNanoDropline67201393716Desa Tanjung BatuBerauNanoDropline67201394716Giring-giringBerauNanoDropline2266395716Labuan CerminBerauNanoDropline13396716Logpond, Batu PutihBerauNanoDropline1016397716P. DerawanBerauNanoTrap47398716Pantai HarapanBerauNanoDropline2060399716Pulau Balikukup, Batu PutihBerauNanoLongline520400716Tanjung BatuBerauNanoTrap18401716Tanjung PerepatBerauSmallTrap18403716Teluk SulaimanBerauNanoDropline513404716Desa SampiroBolaang Mongondow UtaraNanoMixgears114405716Desa BulontioGorontalo UtaraNano <td< td=""><td>386</td><td>715</td><td>PP. Sorong</td><td>Sorong</td><td>Nano</td><td>Mixgears</td><td>2</td><td>6</td></td<> | 386 | 715 | PP. Sorong | Sorong | Nano | Mixgears | 2 | 6 |
| 389715BajuganTolitoliNanoDropline106390716Biduk-bidukBerauMediumDropline122391716Biduk-bidukBerauNanoDropline2369392716Desa Tanjung BatuBerauNanoDropline67201393716Desa Tanjung BatuBerauNanoTrap13394716Giring-giringBerauNanoDropline2266395716Labuan CerminBerauNanoDropline13396716Logpond, Batu PutihBerauNanoDropline1016397716P. DerawanBerauNanoTrap47398716Pantai HarapanBerauNanoDropline2060399716Pulau Balikukup, Batu PutihBerauNanoLongline520400716Tanjung BatuBerauNanoTrap618401716Tanjung PerepatBerauNanoDropline513403716Teluk SulaimanBerauNanoDropline513404716Desa SampiroBolaang Mongondow UtaraNanoMixgears114405716Desa BulontioGorontalo UtaraNanoDropline115 | 387 | 715 | PP. Sorong | Sorong | Small | Dropline | 4 | 26 |
| 390 716 Biduk-biduk Berau Medium Dropline 1 22 391 716 Biduk-biduk Berau Nano Dropline 23 69 392 716 Desa Tanjung Batu Berau Nano Dropline 67 201 393 716 Desa Tanjung Batu Berau Nano Dropline 1 3 394 716 Giring-giring Berau Nano Dropline 22 66 395 716 Labuan Cermin Berau Nano Dropline 1 3 396 716 Logpond, Batu Putih Berau Nano Dropline 10 16 397 716 P. Derawan Berau Nano Trap 4 7 398 716 Pantai Harapan Berau Nano Dropline 20 60 399 716 Pulau Balikukup, Batu Putih Berau Nano Trap 6 18 < | 388 | 715 | PP. Sorong | Sorong | Small | Trap | 2 | 18 |
| 391716Biduk-bidukBerauNanoDropline2369392716Desa Tanjung BatuBerauNanoDropline67201393716Desa Tanjung BatuBerauNanoTrap13394716Giring-giringBerauNanoDropline2266395716Labuan CerminBerauNanoDropline13396716Logpond, Batu PutihBerauNanoDropline1016397716P. DerawanBerauNanoTrap47398716Pantai HarapanBerauNanoDropline2060399716Pulau Balikukup, Batu PutihBerauNanoLongline520400716Tanjung BatuBerauNanoTrap618401716Tanjung BatuBerauSmallTrap18402716Tanjung PerepatBerauNanoDropline513403716Teluk SulaimanBerauNanoDropline2987404716Desa SampiroBolaang Mongondow UtaraNanoMixgears114405716Desa BulontioGorontalo UtaraNanoDropline115 | 389 | 715 | Bajugan | Tolitoli | Nano | Dropline | 10 | 6 |
| 392716Desa Tanjung BatuBerauNanoDropline67201393716Desa Tanjung BatuBerauNanoTrap13394716Giring-giringBerauNanoDropline2266395716Labuan CerminBerauNanoDropline13396716Logpond, Batu PutihBerauNanoDropline1016397716P. DerawanBerauNanoTrap47398716Pantai HarapanBerauNanoDropline2060399716Pulau Balikukup, Batu PutihBerauNanoLongline520400716Tanjung BatuBerauNanoTrap618401716Tanjung PerepatBerauSmallTrap18402716Tanjung PerepatBerauNanoDropline513403716Teluk SulaimanBerauNanoDropline2987404716Desa SampiroBolaang Mongondow UtaraNanoMixgears114405716Desa BulontioGorontalo UtaraNanoDropline115 | 390 | 716 | Biduk-biduk | Berau | Medium | Dropline | 1 | 22 |
| 393 716 Desa Tanjung Batu Berau Nano Trap 1 3 394 716 Giring-giring Berau Nano Dropline 22 66 395 716 Labuan Cermin Berau Nano Dropline 1 3 396 716 Logpond, Batu Putih Berau Nano Dropline 10 16 397 716 P. Derawan Berau Nano Trap 4 7 398 716 Pantai Harapan Berau Nano Dropline 20 60 399 716 Pulau Balikukup, Batu Putih Berau Nano Longline 5 20 400 716 Tanjung Batu Berau Nano Trap 6 18 401 716 Tanjung Batu Berau Small Trap 1 8 402 716 Tanjung Perepat Berau Nano Dropline 5 13 < | 391 | 716 | Biduk-biduk | Berau | Nano | Dropline | 23 | 69 |
| 394 716 Giring-giring Berau Nano Dropline 22 66 395 716 Labuan Cermin Berau Nano Dropline 1 3 396 716 Logpond, Batu Putih Berau Nano Dropline 10 16 397 716 P. Derawan Berau Nano Trap 4 7 398 716 Pantai Harapan Berau Nano Dropline 20 60 399 716 Pulau Balikukup, Batu Putih Berau Nano Longline 5 20 400 716 Tanjung Batu Berau Nano Trap 6 18 401 716 Tanjung Batu Berau Small Trap 1 8 402 716 Tanjung Perepat Berau Nano Dropline 5 13 403 716 Teluk Sulaiman Berau Nano Dropline 29 87 | 392 | 716 | Desa Tanjung Batu | Berau | Nano | Dropline | 67 | 201 |
| 395 716 Labuan Cermin Berau Nano Dropline 1 3 396 716 Logpond, Batu Putih Berau Nano Dropline 10 16 397 716 P. Derawan Berau Nano Trap 4 7 398 716 Pantai Harapan Berau Nano Dropline 20 60 399 716 Pulau Balikukup, Batu Putih Berau Nano Longline 5 20 400 716 Tanjung Batu Berau Nano Trap 6 18 401 716 Tanjung Batu Berau Small Trap 1 8 402 716 Tanjung Perepat Berau Nano Dropline 5 13 403 716 Teluk Sulaiman Berau Nano Dropline 29 87 404 716 Desa Sampiro Bolaang Mongondow Utara Nano Dropline 11 4 | 393 | 716 | Desa Tanjung Batu | Berau | Nano | Trap | 1 | 3 |
| 396716Logpond, Batu PutihBerauNanoDropline1016397716P. DerawanBerauNanoTrap47398716Pantai HarapanBerauNanoDropline2060399716Pulau Balikukup, Batu PutihBerauNanoLongline520400716Tanjung BatuBerauNanoTrap618401716Tanjung BatuBerauSmallTrap18402716Tanjung PerepatBerauNanoDropline513403716Teluk SulaimanBerauNanoDropline2987404716Desa SampiroBolaang Mongondow UtaraNanoMixgears114405716Desa BulontioGorontalo UtaraNanoDropline115 | 394 | 716 | Giring-giring | Berau | Nano | Dropline | 22 | 66 |
| 397716P. DerawanBerauNanoTrap47398716Pantai HarapanBerauNanoDropline2060399716Pulau Balikukup, Batu PutihBerauNanoLongline520400716Tanjung BatuBerauNanoTrap618401716Tanjung BatuBerauSmallTrap18402716Tanjung PerepatBerauNanoDropline513403716Teluk SulaimanBerauNanoDropline2987404716Desa SampiroBolaang Mongondow UtaraNanoMixgears114405716Desa BulontioGorontalo UtaraNanoDropline115 | 395 | 716 | Labuan Cermin | Berau | Nano | Dropline | 1 | 3 |
| 397716P. DerawanBerauNanoTrap47398716Pantai HarapanBerauNanoDropline2060399716Pulau Balikukup, Batu PutihBerauNanoLongline520400716Tanjung BatuBerauNanoTrap618401716Tanjung BatuBerauSmallTrap18402716Tanjung PerepatBerauNanoDropline513403716Teluk SulaimanBerauNanoDropline2987404716Desa SampiroBolaang Mongondow UtaraNanoMixgears114405716Desa BulontioGorontalo UtaraNanoDropline115 | 396 | 716 | Logpond, Batu Putih | Berau | Nano | | 10 | 16 |
| 399716Pulau Balikukup, Batu PutihBerauNanoLongline520400716Tanjung BatuBerauNanoTrap618401716Tanjung BatuBerauSmallTrap18402716Tanjung PerepatBerauNanoDropline513403716Teluk SulaimanBerauNanoDropline2987404716Desa SampiroBolaang Mongondow UtaraNanoMixgears114405716Desa BulontioGorontalo UtaraNanoDropline115 | 397 | 716 | == : | Berau | Nano | _ | 4 | 7 |
| 400716Tanjung BatuBerauNanoTrap618401716Tanjung BatuBerauSmallTrap18402716Tanjung PerepatBerauNanoDropline513403716Teluk SulaimanBerauNanoDropline2987404716Desa SampiroBolaang Mongondow UtaraNanoMixgears114405716Desa BulontioGorontalo UtaraNanoDropline115 | 398 | 716 | Pantai Harapan | Berau | Nano | Dropline | 20 | 60 |
| 400716Tanjung BatuBerauNanoTrap618401716Tanjung BatuBerauSmallTrap18402716Tanjung PerepatBerauNanoDropline513403716Teluk SulaimanBerauNanoDropline2987404716Desa SampiroBolaang Mongondow UtaraNanoMixgears114405716Desa BulontioGorontalo UtaraNanoDropline115 | | | | Berau | | _ | 5 | |
| 401716Tanjung BatuBerauSmallTrap18402716Tanjung PerepatBerauNanoDropline513403716Teluk SulaimanBerauNanoDropline2987404716Desa SampiroBolaang Mongondow UtaraNanoMixgears114405716Desa BulontioGorontalo UtaraNanoDropline115 | | | - / | | | _ | | |
| 402716Tanjung PerepatBerauNanoDropline513403716Teluk SulaimanBerauNanoDropline2987404716Desa SampiroBolaang Mongondow UtaraNanoMixgears114405716Desa BulontioGorontalo UtaraNanoDropline115 | | | | | | | | |
| 403716Teluk SulaimanBerauNanoDropline2987404716Desa SampiroBolaang Mongondow UtaraNanoMixgears114405716Desa BulontioGorontalo UtaraNanoDropline115 | | | | | | | | |
| 404716Desa SampiroBolaang Mongondow UtaraNanoMixgears114405716Desa BulontioGorontalo UtaraNanoDropline115 | | | | | | _ | | |
| 405 716 Desa Bulontio Gorontalo Utara Nano Dropline 11 5 | | | | | | _ | | |
| | | | | | | | | |
| | | | | | | | | 16 |

Table 2.14: Total Number and Gross Tonnage of Snapper Fishing Boats by Main Target WPP, Registration Port, Home District (Kabupaten), Boat Size Category and Type of Fishing Gear. (Nano < 5 GT, Small 5-< 10 GT, Medium 10-30 GT, Large > 30 GT)

| Row | WPP | Registration Port | Home District | Boat Size | Gear | N | Total GT |
|-----|-----|-------------------------------|-----------------------|-----------|----------|------|--------------------|
| 407 | 716 | Desa Huntokalo | Gorontalo Utara | Nano | Dropline | 10 | 3 |
| 408 | 716 | Desa Tihengo | Gorontalo Utara | Nano | Dropline | 26 | 7 |
| 409 | 716 | Desa Dalako Bembanehe | Kepulauan Sangihe | Nano | Dropline | 4 | 2 |
| 410 | 716 | Desa Lipang | Kepulauan Sangihe | Nano | Dropline | 5 | 2 |
| 411 | 716 | Desa Paruruang | Kepulauan Sangihe | Nano | Dropline | 16 | 8 |
| 412 | 716 | Desa Parururang | Kepulauan Sangihe | Nano | Dropline | 5 | 2 |
| 413 | 716 | Kampung Lipang | Kepulauan Sangihe | Nano | Dropline | 5 | 1 |
| 414 | 716 | Sangihe | Kepulauan Sangihe | Nano | Dropline | 2 | 0 |
| 415 | 716 | Tariang Baru | Kepulauan Sangihe | Nano | Longline | 4 | 3 |
| 416 | 716 | Buhias | Kepulauan Sitaro | Nano | Dropline | 153 | 124 |
| 417 | 716 | Mahongsawang Tagulandang | Kepulauan Sitaro | Nano | Dropline | 8 | 4 |
| 418 | 716 | Mongsawang | Kepulauan Sitaro | Nano | Dropline | 16 | 6 |
| 419 | 716 | Pulau Biaro | Kepulauan Sitaro | Nano | Dropline | 29 | 7 |
| 420 | 716 | Desa Damau | Talaud | Nano | Dropline | 8 | 3 |
| 421 | 716 | Desa Makatara | Talaud | Nano | Dropline | 20 | 24 |
| 422 | 716 | Desa Makatara, Dusun Bawunia | Talaud | Nano | Dropline | 1 | 1 |
| 423 | 716 | Desa Makatara, Dusun Bawunian | Talaud | Nano | Dropline | 4 | 3 |
| 424 | 716 | Belakang BRI, Selumit Pantai | Tarakan | Nano | Longline | 46 | 138 |
| 425 | 716 | Belakang BRI, Selumit Pantai | Tarakan | Small | Longline | 4 | 20 |
| 426 | 716 | Mamburungan Dalam | Tarakan | Nano | Mixgears | 48 | 144 |
| 427 | 717 | Biak | Biak | Nano | Dropline | 1796 | 1793 |
| 428 | 717 | Desa Nikakamp | Biak | Nano | Dropline | 4 | 7 |
| 429 | 717 | Desa Tanjung Barari | Biak | Nano | Dropline | 5 | 4 |
| 430 | 717 | Fanindi Pantai | Manokwari | Nano | Dropline | 4 | 10 |
| 431 | 717 | Kampung Fanindi | Manokwari | Nano | Dropline | 20 | 21 |
| 432 | 717 | Manokwari | Manokwari | Nano | Dropline | 6 | 16 |
| 433 | 717 | PP. Sanoba | Nabire | Nano | Dropline | 12 | 30 |
| 434 | 717 | Wasior | Teluk Wondama | Nano | Dropline | 19 | 23 |
| 435 | 718 | PP. Muara Angke | Jakarta | Large | Dropline | 2 | 97 |
| 436 | 718 | PP. Muara Angke | Jakarta | Medium | Dropline | 1 | 30 |
| 437 | 718 | PP. Nizam Zachman | Jakarta | Large | Longline | 4 | 205 |
| 438 | 718 | Namatota | Kaimana | Large | Longline | 6 | 379 |
| 439 | 718 | PP. Kaimana | Kaimana | Large | Longline | 1 | 45 |
| 440 | 718 | Dusun Wamar Desa Durjela | Kepulauan Aru | Medium | Longline | 4 | 73 |
| 441 | 718 | PP. Bajomulyo | Kepulauan Aru | Large | Gillnet | 1 | 82 |
| 442 | 718 | PP. Benjina | Kepulauan Aru | Large | Longline | 2 | 92 |
| 443 | 718 | PP. Dobo | Kepulauan Aru | Large | Gillnet | 8 | 527 |
| 444 | 718 | PP. Dobo | Kepulauan Aru | Large | Longline | 10 | 596 |
| 445 | 718 | PP. Dobo | Kepulauan Aru | Medium | Dropline | 93 | 1658 |
| 446 | 718 | PP. Dobo | Kepulauan Aru | Medium | Gillnet | 5 | 121 |
| 447 | 718 | PP. Dobo | Kepulauan Aru | Medium | Longline | 10 | 185 |
| 448 | 718 | PP. Dobo | Kepulauan Aru | Nano | Dropline | 11 | 30 |
| 449 | 718 | PP. Dobo | Kepulauan Aru | Nano | Longline | 8 | 23 |
| 450 | 718 | PP. Dobo | Kepulauan Aru | Small | Dropline | 7 | 56 |
| 451 | 718 | PP. Dobo | Kepulauan Aru | Small | Longline | 1 | 7 |
| 452 | 718 | PP. Kaimana | Kepulauan Aru | Large | Longline | 1 | 51 |
| 453 | 718 | PP. Klidang Lor | Kepulauan Aru | Large | Gillnet | 1 | 73 |
| 454 | 718 | PP. Mayangan | Kepulauan Aru | Large | Longline | 19 | 1405 |
| 455 | 718 | PP. Merauke | Kepulauan Aru | Large | Longline | 4 | 397 |
| 456 | 718 | PP. Nizam Zachman | Kepulauan Aru | Large | Gillnet | 1 | 92 |
| 457 | 718 | PP. Pekalongan | Kepulauan Aru | Large | Gillnet | 1 | 115 |
| 458 | 718 | PU. Dobo | Kepulauan Aru | Large | Gillnet | 3 | 285 |
| 459 | 718 | PU. Dobo | Kepulauan Aru | Large | Longline | 36 | $\frac{263}{2670}$ |
| 460 | 718 | Saumlaki | Maluku Tenggara Barat | Nano | Dropline | 37 | 109 |
| 461 | 718 | Saumlaki | Maluku Tenggara Barat | Small | Dropline | 1 | 5 |
| 462 | 718 | Saumlaki | Maluku Tenggara Barat | Small | Longline | 5 | 37 |
| 463 | 718 | PP. Bajomulyo | Merauke | Large | Gillnet | 1 | 91 |
| 464 | 718 | PP. Merauke | Merauke | Large | Dropline | 1 | 106 |
| 104 | 110 | 11. MOLWAIN | 1.101 duno | Luige | Probune | 1 | 100 |

Table 2.14: Total Number and Gross Tonnage of Snapper Fishing Boats by Main Target WPP, Registration Port, Home District (Kabupaten), Boat Size Category and Type of Fishing Gear. (Nano < 5 GT, Small 5-< 10 GT, Medium 10-30 GT, Large > 30 GT)

| Row | WPP | Registration Port | Home District | Boat Size | Gear | N | Total GT |
|-----|-----|-------------------|---------------|-----------|----------|-------|----------|
| 465 | 718 | PP. Merauke | Merauke | Large | Gillnet | 48 | 3873 |
| 466 | 718 | PP. Merauke | Merauke | Large | Longline | 2 | 213 |
| 467 | 718 | PP. Merauke | Merauke | Medium | Gillnet | 5 | 138 |
| 468 | 718 | PP. Nizam Zachman | Merauke | Large | Dropline | 5 | 455 |
| 469 | 718 | PP. Nizam Zachman | Merauke | Large | Gillnet | 13 | 841 |
| 470 | 718 | PP. Nizam Zachman | Merauke | Large | Longline | 1 | 60 |
| 471 | 718 | PP. Poumako | Merauke | Medium | Gillnet | 3 | 88 |
| 472 | 718 | PP. Tegal | Merauke | Large | Gillnet | 1 | 148 |
| 473 | 718 | PP. Bajomulyo | Mimika | Large | Longline | 1 | 82 |
| 474 | 718 | PP. Dobo | Mimika | Large | Gillnet | 1 | 75 |
| 475 | 718 | PP. Mayangan | Mimika | Large | Gillnet | 1 | 129 |
| 476 | 718 | PP. Merauke | Mimika | Large | Gillnet | 2 | 123 |
| 477 | 718 | PP. Merauke | Mimika | Medium | Gillnet | 2 | 49 |
| 478 | 718 | PP. Muara Angke | Mimika | Large | Gillnet | 1 | 92 |
| 479 | 718 | PP. Nizam Zachman | Mimika | Large | Gillnet | 1 | 88 |
| 480 | 718 | PP. Paumako | Mimika | Large | Gillnet | 2 | 60 |
| 481 | 718 | PP. Paumako | Mimika | Medium | Gillnet | 2 | 58 |
| 482 | 718 | PP. Pekalongan | Mimika | Large | Gillnet | 1 | 112 |
| 483 | 718 | PP. Pomako | Mimika | Medium | Gillnet | 1 | 16 |
| 484 | 718 | PP. Poumako | Mimika | Large | Gillnet | 3 | 90 |
| 485 | 718 | PP. Poumako | Mimika | Medium | Gillnet | 15 | 387 |
| 486 | 718 | PP. Poumako | Mimika | Small | Gillnet | 1 | 8 |
| 487 | 718 | PP. Bajomulyo | Pati | Large | Longline | 2 | 217 |
| 488 | 718 | Bagansiapiapi | Probolinggo | Large | Longline | 1 | 40 |
| 489 | 718 | PP. Dobo | Probolinggo | Large | Longline | 2 | 142 |
| 490 | 718 | PP. Mayangan | Probolinggo | Large | Gillnet | 3 | 124 |
| 491 | 718 | PP. Mayangan | Probolinggo | Large | Longline | 33 | 2095 |
| 492 | 718 | PP. Mayangan | Probolinggo | Medium | Longline | 7 | 199 |
| 493 | 718 | Probolinggo | Probolinggo | Large | Longline | 19 | 1408 |
| 494 | 718 | PP. Lappa | Sinjai | Large | Dropline | 1 | 35 |
| 495 | 718 | PP. Lappa | Sinjai | Medium | Dropline | 10 | 233 |
| 496 | 718 | Timika | Timika | Medium | Longline | 3 | 88 |
| 497 | 718 | PP. Bajomulyo | Tual | Large | Longline | 1 | 87 |
| 498 | 718 | PP. Tual | Tual | Medium | Dropline | 1 | 28 |
| 499 | 718 | PP. Tual | Tual | Nano | Longline | 1 | 4 |
| 500 | 718 | PP. Tual | Tual | Small | Dropline | 1 | 6 |
| - | | TOTAL | | | | 10329 | 61081 |

2.5 I-Fish Community

I-Fish Community only stores data that are relevant to fisheries management, whereas data on processed volume and sales, from the Smart Weighing and Measuring System, remain on servers at processing companies. Access to the I-Fish Community database is controlled by user name and password. I-Fish Community has different layers of privacy, which is contingent on the user's role in the supply chain. For instance, boat owners may view exact location of their boats, but not of the boats of other owners.

I-Fish Community has an automatic length-frequency distribution reporting system for length-based assessment of the fishery by species. The database generates length frequency distribution graphs for each species, together with life history parameters including length at maturity (Lmat), optimum harvest size (Lopt), asymptotic length-(Linf), and maximum total length (Lmax). Procedures for estimation of these length based life history characteristics are explained in the "Guide to Length Based Stock Assessment" (Mous et al., 2019). The data base also includes size limits used in the trade. These "trade limit" lengths are derived from general buying behavior (minimal weight) of processing companies. The weights are converted into lengths by using species-specific length- weight relationships.

Each length frequency distribution is accompanied by an automated length-based assessment on current status of the fishery by species. Any I-Fish Community user can access these graphs and the conclusions from the assessments. The report produces an assessment for the 50 most abundant species in the fishery, based on complete catches from the most recent complete calendar year (to ensure full year data sets). The graphs show the position of the catch length frequency distributions relative to various life history parameter values and trading limits for each species. Relative abundance of specific size groups is plotted for all years for which data are available, to indicate trends in status by species.

Immature fish, small mature fish, large mature fish, and a subset of large mature fish, namely "mega-spawners", which are fish larger than 1.1 times the optimum harvest size (Froese 2004), make up the specific size groups used in our length based assessment. For all fish of each species in the catch, the percentage in each category is calculated for further use in the length based assessment. These percentages are calculated and presented as the first step in the length based assessment as follows: W% is immature (smaller than the length at maturity), X% is small matures (at or above size at maturity but smaller than the optimum harvest size), and Y% is large mature fish (at or above optimum harvest size). The percentage of mega-spawners is Z%.

The automated assessment comprises of six elements from the catch length frequencies. These elements all work with length based indicators of various kinds to draw conclusions from species specific length frequencies in the catch.

1. Minimum size as traded compared to length and maturity.

We use a comparison between the trade limit (minimum size accepted by the trade) and the size at maturity as an indicator for incentives from the trade for either unsustainable targeting of juveniles or for more sustainable targeting of mature fish that have spawned at least once. We consider a trade limit at 10% below or above the length at maturity to be significantly different from the length at maturity and we consider trade limits to provide incentives for targeting of specific sizes of fish through price differentiation.

IF "TradeLimit" is lower than 0.9 * L-mat THEN: "The trade limit is significantly lower than the length at first maturity. This means that the trade encourages capture of immature fish, which impairs sustainability. Risk level is high."

ELSE, IF "TradeLimit" is greater than or equal to 0.9 * L-mat AND "TradeLimit" is lower than or equal to 1.1 * L-mat THEN: "The trade limit is about the same as the length at first maturity. This means that the trade puts a premium on fish that have spawned at least once, which improves sustainability of the fishery. Risk level is medium."

ELSE, IF "TradeLimit" is greater than 1.1 * L-mat THEN: "The trade limit is significantly higher than length at first maturity. This means that the trade puts a premium on fish that have spawned at least once. The trade does not cause any concern of recruitment overfishing for this species. Risk level is low."

2. Proportion of immature fish in the catch.

With 0% immature fish in the catch as an ideal target (Froese, 2004), a target of 10% or less is considered a reasonable indicator for sustainable (or safe) harvesting (Fujita et al., 2012; Vasilakopoulos et al., 2011). Zhang et al. (2009) consider 20% immature fish in the catch as an indicator for a fishery at risk, in their approach to an ecosystem based fisheries assessment. Results from meta-analysis over multiple fisheries showed stock status over a range of stocks to fall below precautionary limits at 30% or more immature fish in the catch (Vasilakopoulos et al., 2011). The fishery is considered highly at risk when more than 50% of the fish in the catch are immature (Froese et al, 2016).

IF "% immature" is lower than or equal to 10% THEN: "At least 90% of the fish in the catch are mature specimens that have spawned at least once before they were caught. The fishery does not depend on immature size classes for this species and is considered safe for this indicator. This fishery will not be causing overfishing through over harvesting of juveniles for this species. Risk level is low."

ELSE, IF "% immature" is greater than 10% AND "% immature" is lower than or equal to 20% THEN: "Between 10% and 20% of the fish in the catch are juveniles that have not yet reproduced. There is no immediate concern in terms of overfishing through over harvesting of juveniles, but the fishery needs to be monitored closely for any further increase in this indicator and incentives need to be geared towards targeting larger fish. Risk level is medium."

ELSE, IF "% immature" is greater than 20% AND "% immature" is lower than or equal to 30% THEN: "Between 20% and 30% of the fish in the catch are specimens that have not yet reproduced. This is reason for concern in terms of potential overfishing through overharvesting of juveniles, if fishing pressure is high and percentages immature fish would further rise. Targeting larger fish and avoiding small fish in the catch will promote a sustainable fishery. Risk level is medium."

ELSE, IF "% immature" is greater than 30% AND "% immature" is lower than or equal to 50% THEN: "Between 30% and 50% of the fish in the catch are immature and have not had a chance to reproduce before capture. The fishery is in immediate danger of overfishing through overharvesting of juveniles, if fishing pressure is high. Catching small and immature fish needs to be actively avoided and a limit on overall fishing pressure is warranted. Risk level is high."

ELSE, IF "% immature" is greater than 50% THEN: "The majority of the fish in the catch have not had a chance to reproduce before capture. This fishery is most likely overfished already if fishing mortality is high for all size classes in the population. An immediate shift away from targeting juvenile fish and a reduction in overall fishing pressure is essential to prevent collapse of the stock. Risk level is high."

3. Current exploitation level.

We use the current exploitation level expressed as the percentage of fish in the catch below the optimum harvest size as an indicator for fisheries status. We consider a proportion of 65% of the fish (i.e. the vast majority in numbers) in the catch below the optimum harvest size as an indicator for growth overfishing. We also consider a majority in the catch around or above the optimum harvest size as an indicator for minimizing the impact of fishing (Froese et al., 2016). This indicator will be achieved when less than 50% of the fish in the catch are below the optimum harvest size.

IF "% immature + % small mature" is greater than or equal to 65% THEN: "The vast majority of the fish in the catch have not yet achieved their growth potential. The harvest of small fish promotes growth overfishing and the size distribution for this species indicates that over exploitation through growth overfishing may already be happening. Risk level is high."

ELSE, IF "% immature + % small mature" is lower than or equal to 50% THEN: "The majority of the catch consists of size classes around or above the optimum harvest size. This means that the impact of the fishery is minimized for this species. Potentially higher yields of this species could be achieved by catching them at somewhat smaller size, although capture of smaller specimen may take place already in other fisheries. Risk level is low."

ELSE, IF "% immature + % small mature" is greater than 50% AND "% immature + % small mature" is lower than 65% THEN: "The bulk of the catch includes age groups that have just matured and are about to achieve their full growth potential. This indicates that the fishery is probably at least being fully exploited. Risk level is medium."

4. Proportion of mega spawners in the catch.

Mega spawners are fish larger than 1.1 times the optimum harvest size. We consider a proportion of 30% or more mega spawners in the catch to be a sign of a healthy population (Froese, 2004), whereas lower proportions are increasingly leading to concerns, with proportions below 20% indicating great risk to the fishery.

IF "% mega spawners" is greater than 30% THEN: "More than 30% of the catch consists of mega spawners which indicates that this fish population is in good health unless large amounts of much smaller fish from the same population are caught by other fisheries. Risk level is low."

ELSE, IF "% mega spawners" is greater than 20% AND "% mega spawners" is lower than or equal to 30% THEN: "The percentage of mega spawners is between 20 and 30%. There is no immediate reason for concern, though fishing pressure may be significantly reducing the percentage of mega-spawners, which may negatively affect the reproductive output of this population. Risk level is medium."

ELSE, IF "% mega spawners" is lower than or equal to 20%, THEN: "Less than 20% of the catch comprises of mega spawners. This indicates that the population may be severely affected by the fishery, and that there is a substantial risk of recruitment overfishing through over harvesting of the mega spawners, unless large numbers of mega spawners would be surviving at other habitats. There is no reason to assume that this is the case and therefore a reduction of fishing effort may be necessary in this fishery. Risk level is high.

5. Spawning Potential Ratio.

As an indicator for Spawning Potential Ratio (SPR, Quinn and Deriso, 1999), we used the estimated spawning stock biomass divided by the spawning stock biomass of that population if it would have been pristine (see, for example, Meester et al 2001). We calculated SPR on a per-recruit basis from life-history parameters Z, F, K (von Bertalanffy), and Linf. We estimated the instantaneous total mortality (Z) from the equilibrium Beverton-Holt estimator from length data using Ehrhardt and Ault (1992) bias-correction, implemented through the function bheq2 of the R Fishmethods package.

We estimated the natural rate of mortality (M) using Froese and Pauly (2000) empirical formula with asymptotic length as estimated by species and an ambient water temperature at fishing depth estimated at about 20 degrees Celcius. With an asymptotic length for a snapper of about 80cm this results in an M of about 0.4, which aligns well with the mean of reported values from the literature (Martinez-Andrade, 2003). The fishing mortality F follows as the difference between total and natural mortality. We estimated K from Lopt and M and Linf, using the equation presented in Froese and Binohlan 2000: K = M*Lopt / 3*(Linf-Lopt).

In a perfect world, fishery biologists would know what the appropriate SPR should be for every harvested stock based on the biology of that stock. Generally, however, not enough is known about managed stocks to be so precise. However, studies show that some stocks (depending on the species of fish) can maintain themselves if the spawning stock biomass per recruit can be kept at 20 to 35% (or more) of what it was in the un-fished stock. Lower values of SPR may lead to severe stock declines (Wallace and Fletcher, 2001). Froese et al. (2016) considered a total population biomass B of half the pristine population biomass Bo to be the lower limit reference point for stock size, minimizing the impact of fishing. Using SPR and B/Bo estimates from our own data set, this Froese et al. (2016) lower limit reference point correlates with an SPR of about 40%, not far from but slightly more conservative than the Wallace and Fletcher (2001) reference point. We chose an SPR of 40% as our reference point for low risk and after similar comparisons we consider and SPR between 25% and 40% to represent a medium risk situation.

IF "SPR" is lower than 25% THEN: "SPR is less than 25%. The fishery probably over-exploits the stock, and there is a substantial risk that the fishery will cause severe decline of the stock if fishing effort is not reduced. Risk level is high."

ELSE, IF "SPR" is greater than or equal to 25% AND "SPR" is lower than 40% THEN: "SPR is between 25% and 40%. The stock is heavily exploited, and there is some risk that the fishery will cause further decline of the stock. Risk level is medium."

ELSE, IF "SPR" is greater than or equal to 40% THEN: "SPR is more than 40%. The stock is probably not over exploited, and the risk that the fishery will cause further stock decline is small. Risk level is low."

3 Fishing grounds and traceability

Fish landings made at ports in any specific WPP are not necessarily originating from fishing grounds within that same WPP. This is especially true for snappers, groupers and emperors landed and processed in Java, on the coast of WPP 712 and in South Sulawesi, on the coast of WPP 713. The issue of landings originating from multiple WPP is illustrated clearly by the fish that are processed in major processing centres like Probolinggo in East Java, on the coast of WPP 712. These fish commonly originate from a number of different fleets that can operate throughout the waters of Western, Central and Eastern Indonesian, including on distant fishing grounds in the Natuna Sea (WPP 711), the Timor Sea (WPP 573), and the Arafura Sea (WPP 718). Most of the demersal fish caught in WPP 572 however, is landed in Sumatra and sent to processing centres in the Riau Islands, in Jakarta or exported directly to Malaysia and Singapore.

The current report with length based stock assessments for groupers, snappers, emperors and grunts in WPP 572 is based on catches that were made on WPP 572 fishing grounds only, regardless of vessel origin or landing place. SPOT Trace tracking devices on cooperating vessels indicate where catches are actually made, as dates on CODRS images can be related to locations of fishing vessels on the fishing grounds. Even without linking SPOT locations to CODRS data it is possible to distinguish between steaming and fishing activity, when SPOT data are plotted on the maps of the fishing grounds (Figures Figures 3.1 to 3.3). Catches are allocated in our analysis to a specific WPP when SPOT data indicate that the vessel was mostly fishing in that particular WPP during the trip that the catches were photographed.

Fishing vessels from many home ports along the Indian Ocean coastline of Sumatra (Figures 3.5 to 3.4) operate in WPP 572 as well as in neighbouring WPP like WPP 571 and WPP 573, and even sometimes in Indian waters in the north. The Spot Trace data from the southern Andaman Sea and Indian Ocean snapper and grouper fisheries illustrate that effective management by WPP is only possible in close coordination with fisheries management in the neighbouring WPP, in neighbouring provinces and even in neighbouring countries.

Coordination of management across WPP boundaries is especially important when fishing grounds are continues across those boundaries, with fish stocks spread over multiple WPP, and when fishing fleets freely move across WPP boundaries to target these stocks. In the case of the snapper fisheries in WPP 572, many vessels are fishing right around the border separating different management areas.

Potential IUU issues related to fish landed at ports in WPP 572 include the illegal operation by various fleets outside Indonesian waters in the southern Andaman Sea. Additional issues include the under marking of medium scale vessels to below 30GT, the licensing of the various fleets for various WPP and the operation of fleets inside Marine Protected Areas.

All this needs to be discussed with fishing boat captains, fish processors and traders, to prevent issues of supply line "pollution" with IUU fish. Maps with projections of SPOT trace data that illustrate the fishing grounds can be helpful tools in support of those discussions.

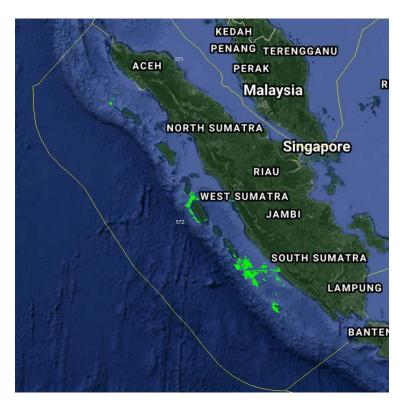


Figure 3.1: Fishing positions of dropliners participating in the CODRS program over the years 2014 - 2019 in WPP 572, as reported by Spot Trace. Reported positions during steaming, anchoring, or docking are excluded from this map.

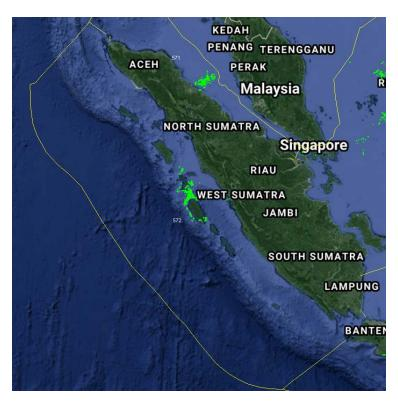


Figure 3.2: Fishing positions of longliners participating in the CODRS program over the years 2014 - 2019 in WPP 572, as reported by Spot Trace. Reported positions during steaming, anchoring, or docking are excluded from this map.

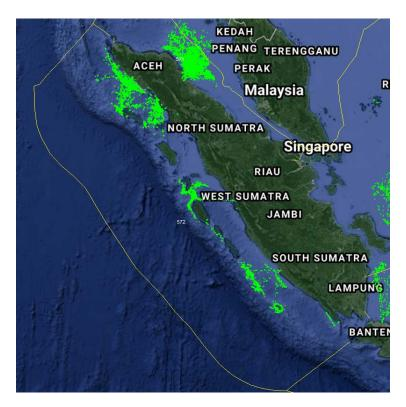


Figure 3.3: Fishing positions of vessels applying more than one gear, participating in the CODRS program over the years 2014 - 2019 in WPP 572, as reported by Spot Trace. Gears used by the vessels in this group are a combination of droplines, longlines, traps, and gillnets. Reported positions during steaming, anchoring, or docking are excluded from this map.



Figure 3.4: A typical snapper fishing boat from Kota Bengkulu, Bengkulu, operating in the south west coast of Sumatra (WPP 572) and on nearby fishing grounds.

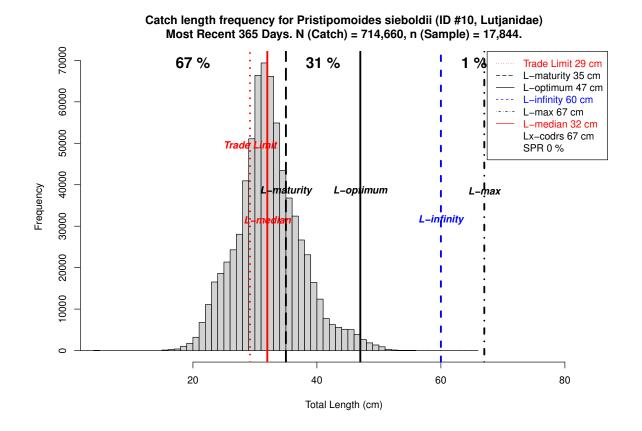


Figure 3.5: A typical snapper fishing boat from Aceh Selatan, Aceh, operating in the south west coast of Sumatra (WPP 572) and on nearby fishing grounds.

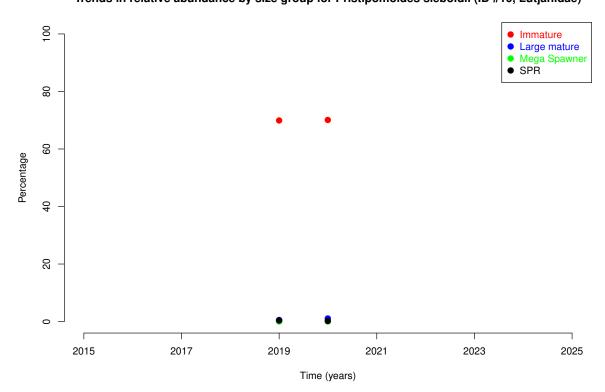


Figure 3.6: A typical snapper fishing boat from Padang, Sumatra Barat, operating in the south west coast of Sumatra (WPP 572) and on nearby fishing grounds.

4 Length-based assessments of Top 20 most abundant species in CODRS samples including all years in WPP 572



Trends in relative abundance by size group for Pristipomoides sieboldii (ID #10, Lutjanidae)



The percentages of Pristipomoides sieboldii (ID #10, Lutjanidae) in most recent 365 days.

N (Catch) = 714,660, n (Sample) = 17,844

Immature (< 35cm): 67%

Small mature (>= 35cm, < 47cm): 31%

Large mature (>= 47cm): 1%

Mega spawner (≥ 51.7 cm): 0% (subset of large mature fish)

Spawning Potential Ratio: 0 %

The trade limit is significantly lower than the length at first maturity. This means that the trade encourages capture of immature fish, which impairs sustainability. Risk level is high.

The majority of the fish in the catch have not had a chance to reproduce before capture. This fishery is most likely overfished already if fishing mortality is high for all size classes in the population. An immediate shift away from targeting juvenile fish and a reduction in overall fishing pressure is essential to prevent collapse of the stock. Risk level is high.

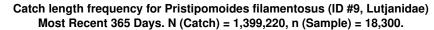
The vast majority of the fish in the catch have not yet achieved their growth potential. The harvest of small fish promotes growth overfishing and the size distribution for this species indicates that over exploitation through growth overfishing may already be happening. Risk level is high.

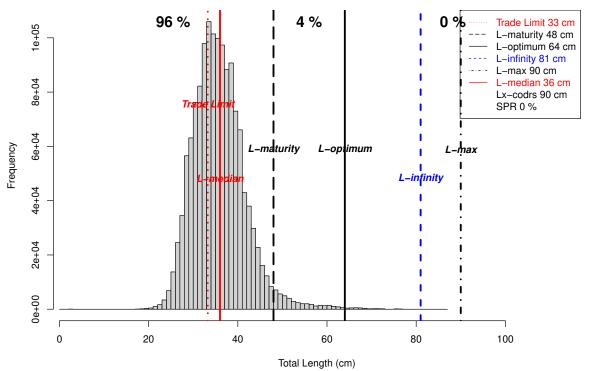
Less than 20% of the catch comprises of mega spawners. This indicates that the population may be severely affected by the fishery, and that there is a substantial risk of recruitment overfishing through over harvesting of the mega spawners, unless large numbers of mega spawners would be surviving at other habitats. There is no reason to assume that this is the case and therefore a reduction of fishing effort may be necessary in this fishery. Risk level is high.

SPR is less than 25%. The fishery probably over-exploits the stock, and there is a substantial risk that the fishery will cause severe decline of the stock if fishing effort is not reduced. Risk level is high.

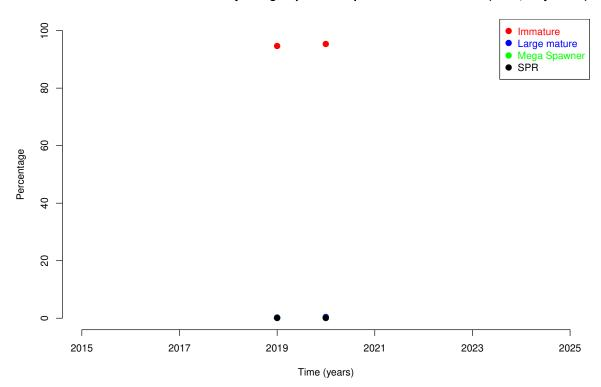
Trends in relative abundance by size group for Pristipomoides sieboldii (ID #10, Lutjanidae), as calculated from linear regressions. The P value indicates the chance that this calculated trend is merely a result of stochastic variance.

- % Immature trend not available.
- % Large Mature trend not available.
- % Mega Spawner trend not available.
- % SPR trend not available.





Trends in relative abundance by size group for Pristipomoides filamentosus (ID #9, Lutjanidae)



The percentages of Pristipomoides filamentosus (ID #9, Lutjanidae) in most recent 365 days.

N (Catch) = 1,399,220, n (Sample) = 18,300

Immature (< 48cm): 96%

Small mature (>= 48cm, < 64cm): 4%

Large mature (>= 64cm): 0%

Mega spawner (≥ 70.4 cm): 0% (subset of large mature fish)

Spawning Potential Ratio: 0 %

The trade limit is significantly lower than the length at first maturity. This means that the trade encourages capture of immature fish, which impairs sustainability. Risk level is high.

The majority of the fish in the catch have not had a chance to reproduce before capture. This fishery is most likely overfished already if fishing mortality is high for all size classes in the population. An immediate shift away from targeting juvenile fish and a reduction in overall fishing pressure is essential to prevent collapse of the stock. Risk level is high.

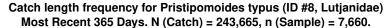
The vast majority of the fish in the catch have not yet achieved their growth potential. The harvest of small fish promotes growth overfishing and the size distribution for this species indicates that over exploitation through growth overfishing may already be happening. Risk level is high.

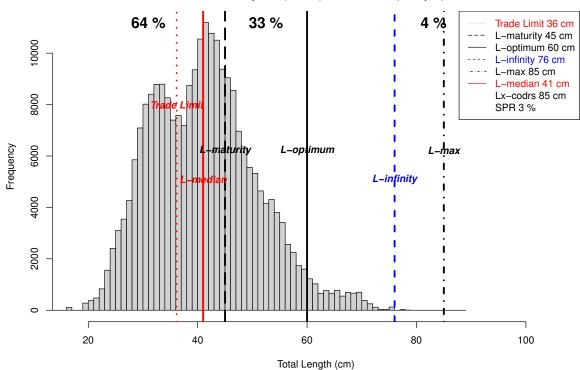
Less than 20% of the catch comprises of mega spawners. This indicates that the population may be severely affected by the fishery, and that there is a substantial risk of recruitment overfishing through over harvesting of the mega spawners, unless large numbers of mega spawners would be surviving at other habitats. There is no reason to assume that this is the case and therefore a reduction of fishing effort may be necessary in this fishery. Risk level is high.

SPR is less than 25%. The fishery probably over-exploits the stock, and there is a substantial risk that the fishery will cause severe decline of the stock if fishing effort is not reduced. Risk level is high.

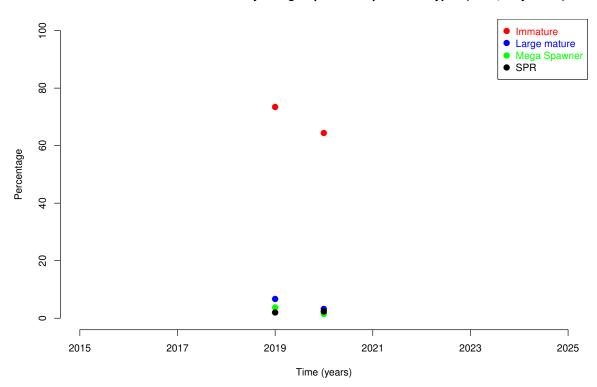
Trends in relative abundance by size group for Pristipomoides filamentosus (ID #9, Lutjanidae), as calculated from linear regressions. The P value indicates the chance that this calculated trend is merely a result of stochastic variance.

- % Immature trend not available.
- % Large Mature trend not available.
- % Mega Spawner trend not available.
- % SPR trend not available.





Trends in relative abundance by size group for Pristipomoides typus (ID #8, Lutjanidae)



The percentages of Pristipomoides typus (ID #8, Lutjanidae) in most recent 365 days.

N (Catch) = 243,665, n (Sample) = 7,660

Immature (< 45cm): 64%

Small mature (>= 45cm, < 60cm): 33%

Large mature (>= 60cm): 4%

Mega spawner (≥ 66 cm): 2% (subset of large mature fish)

Spawning Potential Ratio: 3 %

The trade limit is significantly lower than the length at first maturity. This means that the trade encourages capture of immature fish, which impairs sustainability. Risk level is high.

The majority of the fish in the catch have not had a chance to reproduce before capture. This fishery is most likely overfished already if fishing mortality is high for all size classes in the population. An immediate shift away from targeting juvenile fish and a reduction in overall fishing pressure is essential to prevent collapse of the stock. Risk level is high.

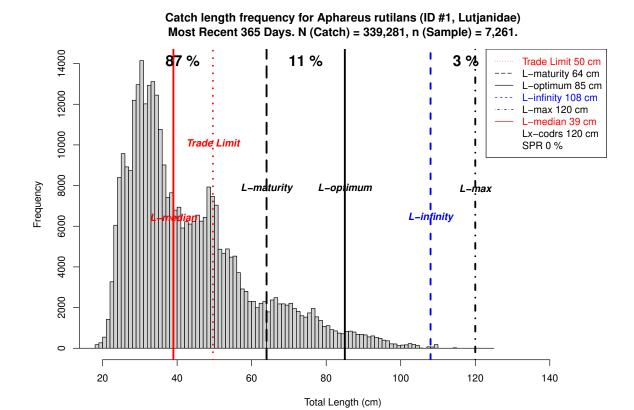
The vast majority of the fish in the catch have not yet achieved their growth potential. The harvest of small fish promotes growth overfishing and the size distribution for this species indicates that over exploitation through growth overfishing may already be happening. Risk level is high.

Less than 20% of the catch comprises of mega spawners. This indicates that the population may be severely affected by the fishery, and that there is a substantial risk of recruitment overfishing through over harvesting of the mega spawners, unless large numbers of mega spawners would be surviving at other habitats. There is no reason to assume that this is the case and therefore a reduction of fishing effort may be necessary in this fishery. Risk level is high.

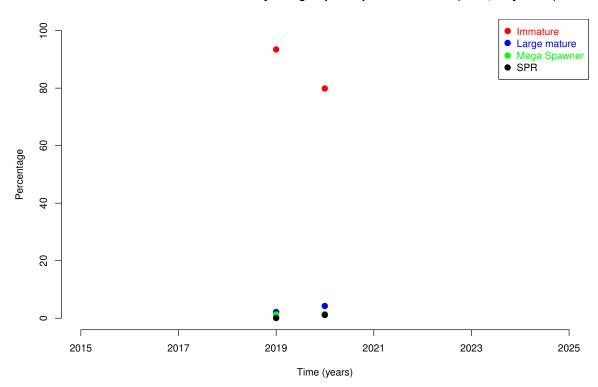
SPR is less than 25%. The fishery probably over-exploits the stock, and there is a substantial risk that the fishery will cause severe decline of the stock if fishing effort is not reduced. Risk level is high.

Trends in relative abundance by size group for Pristipomoides typus (ID #8, Lutjanidae), as calculated from linear regressions. The P value indicates the chance that this calculated trend is merely a result of stochastic variance.

- % Immature trend not available.
- % Large Mature trend not available.
- % Mega Spawner trend not available.
- % SPR trend not available.



Trends in relative abundance by size group for Aphareus rutilans (ID #1, Lutjanidae)



The percentages of Aphareus rutilans (ID #1, Lutjanidae) in most recent 365 days.

N (Catch) = 339,281, n (Sample) = 7,261

Immature (< 64cm): 87%

Small mature (>= 64cm, < 85cm): 11%

Large mature (>= 85cm): 3%

Mega spawner (≥ 93.5 cm): 1% (subset of large mature fish)

Spawning Potential Ratio: 0 %

The trade limit is significantly lower than the length at first maturity. This means that the trade encourages capture of immature fish, which impairs sustainability. Risk level is high.

The majority of the fish in the catch have not had a chance to reproduce before capture. This fishery is most likely overfished already if fishing mortality is high for all size classes in the population. An immediate shift away from targeting juvenile fish and a reduction in overall fishing pressure is essential to prevent collapse of the stock. Risk level is high.

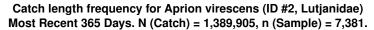
The vast majority of the fish in the catch have not yet achieved their growth potential. The harvest of small fish promotes growth overfishing and the size distribution for this species indicates that over exploitation through growth overfishing may already be happening. Risk level is high.

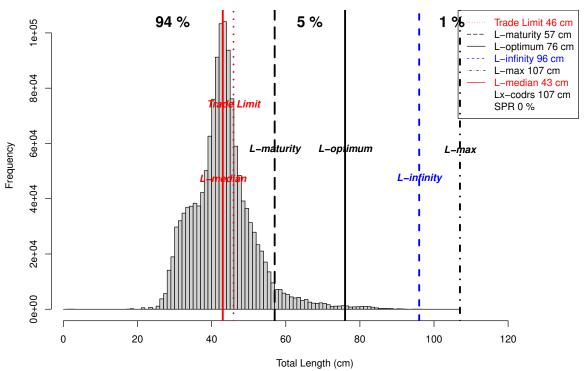
Less than 20% of the catch comprises of mega spawners. This indicates that the population may be severely affected by the fishery, and that there is a substantial risk of recruitment overfishing through over harvesting of the mega spawners, unless large numbers of mega spawners would be surviving at other habitats. There is no reason to assume that this is the case and therefore a reduction of fishing effort may be necessary in this fishery. Risk level is high.

SPR is less than 25%. The fishery probably over-exploits the stock, and there is a substantial risk that the fishery will cause severe decline of the stock if fishing effort is not reduced. Risk level is high.

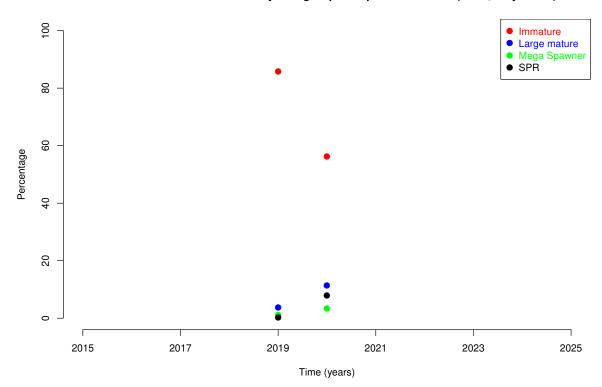
Trends in relative abundance by size group for Aphareus rutilans (ID #1, Lutjanidae), as calculated from linear regressions. The P value indicates the chance that this calculated trend is merely a result of stochastic variance.

- % Immature trend not available.
- % Large Mature trend not available.
- % Mega Spawner trend not available.
- % SPR trend not available.





Trends in relative abundance by size group for Aprion virescens (ID #2, Lutjanidae)



The percentages of Aprion virescens (ID #2, Lutjanidae) in most recent 365 days.

N (Catch) = 1,389,905, n (Sample) = 7,381

Immature (< 57cm): 94%

Small mature (>= 57cm, < 76cm): 5%

Large mature (>= 76cm): 1%

Mega spawner (≥ 83.6 cm): 0% (subset of large mature fish)

Spawning Potential Ratio: 0 %

The trade limit is significantly lower than the length at first maturity. This means that the trade encourages capture of immature fish, which impairs sustainability. Risk level is high.

The majority of the fish in the catch have not had a chance to reproduce before capture. This fishery is most likely overfished already if fishing mortality is high for all size classes in the population. An immediate shift away from targeting juvenile fish and a reduction in overall fishing pressure is essential to prevent collapse of the stock. Risk level is high.

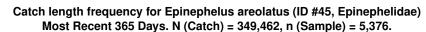
The vast majority of the fish in the catch have not yet achieved their growth potential. The harvest of small fish promotes growth overfishing and the size distribution for this species indicates that over exploitation through growth overfishing may already be happening. Risk level is high.

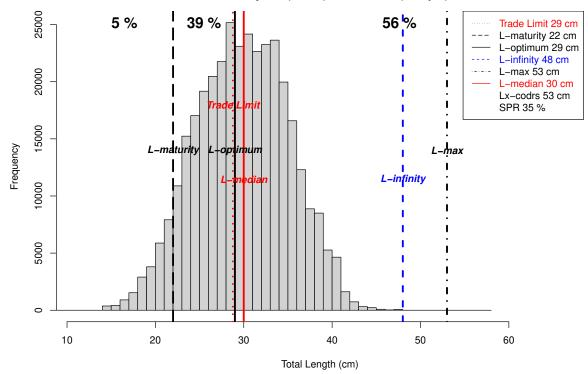
Less than 20% of the catch comprises of mega spawners. This indicates that the population may be severely affected by the fishery, and that there is a substantial risk of recruitment overfishing through over harvesting of the mega spawners, unless large numbers of mega spawners would be surviving at other habitats. There is no reason to assume that this is the case and therefore a reduction of fishing effort may be necessary in this fishery. Risk level is high.

SPR is less than 25%. The fishery probably over-exploits the stock, and there is a substantial risk that the fishery will cause severe decline of the stock if fishing effort is not reduced. Risk level is high.

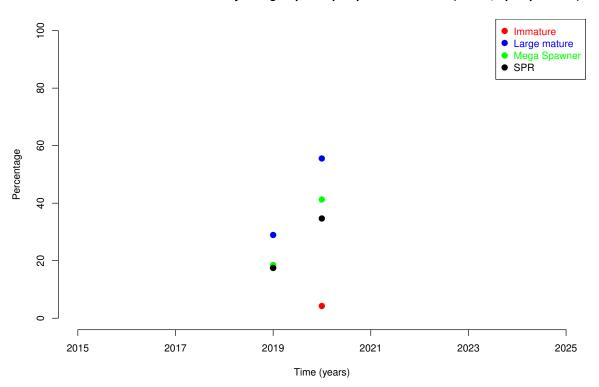
Trends in relative abundance by size group for Aprion virescens (ID #2, Lutjanidae), as calculated from linear regressions. The P value indicates the chance that this calculated trend is merely a result of stochastic variance.

- % Immature trend not available.
- % Large Mature trend not available.
- % Mega Spawner trend not available.
- % SPR trend not available.





Trends in relative abundance by size group for Epinephelus areolatus (ID #45, Epinephelidae)



The percentages of Epinephelus areolatus (ID #45, Epinephelidae) in most recent 365 days.

N (Catch) = 349,462, n (Sample) = 5,376

Immature (< 22cm): 5%

Small mature (>= 22cm, < 29cm): 39%

Large mature (>= 29cm): 56%

Mega spawner (>= 31.9cm): 43% (subset of large mature fish)

Spawning Potential Ratio: 35 %

The trade limit is significantly higher than length at first maturity. This means that the trade puts a premium on fish that have spawned at least once. The trade does not cause any concern of recruitment overfishing for this species. Risk level is low.

At least 90% of the fish in the catch are mature specimens that have spawned at least once before they were caught. The fishery does not depend on immature size classes for this species and is considered safe for this indicator. This fishery will not be causing overfishing through over harvesting of juveniles for this species. Risk level is low.

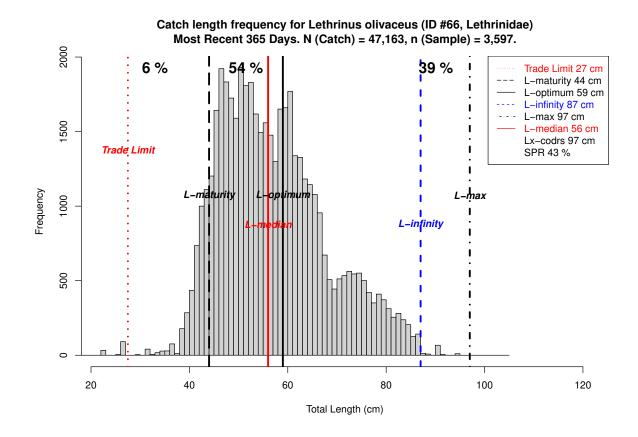
The majority of the catch consists of size classes around or above the optimum harvest size. This means that the impact of the fishery is minimized for this species. Potentially higher yields of this species could be achieved by catching them at somewhat smaller size, although capture of smaller specimen may take place already in other fisheries. Risk level is low.

More than 30% of the catch consists of mega spawners which indicates that this fish population is in good health unless large amounts of much smaller fish from the same population are caught by other fisheries. Risk level is low.

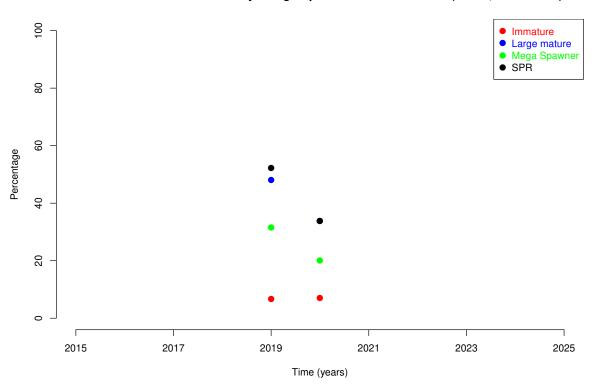
SPR is between 25% and 40%. The stock is heavily exploited, and there is some risk that the fishery will cause further decline of the stock. Risk level is medium.

Trends in relative abundance by size group for Epinephelus areolatus (ID #45, Epinephelidae), as calculated from linear regressions. The P value indicates the chance that this calculated trend is merely a result of stochastic variance.

- % Immature trend not available.
- % Large Mature trend not available.
- % Mega Spawner trend not available.
- % SPR trend not available.



Trends in relative abundance by size group for Lethrinus olivaceus (ID #66, Lethrinidae)



The percentages of Lethrinus olivaceus (ID #66, Lethrinidae) in most recent 365 days.

N (Catch) = 47,163, n (Sample) = 3,597

Immature (< 44cm): 6%

Small mature (>= 44cm, < 59cm): 54%

Large mature (>= 59cm): 39%

Mega spawner (>= 64.9cm): 24% (subset of large mature fish)

Spawning Potential Ratio: 43 %

The trade limit is significantly lower than the length at first maturity. This means that the trade encourages capture of immature fish, which impairs sustainability. Risk level is high.

At least 90% of the fish in the catch are mature specimens that have spawned at least once before they were caught. The fishery does not depend on immature size classes for this species and is considered safe for this indicator. This fishery will not be causing overfishing through over harvesting of juveniles for this species. Risk level is low.

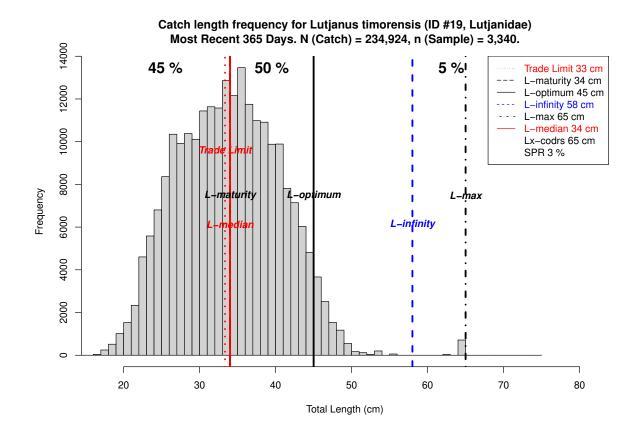
The bulk of the catch includes age groups that have just matured and are about to achieve their full growth potential. This indicates that the fishery is probably at least being fully exploited. Risk level is medium.

The percentage of mega spawners is between 20 and 30%. There is no immediate reason for concern, though fishing pressure may be significantly reducing the percentage of mega-spawners, which may negatively affect the reproductive output of this population. Risk level is medium.

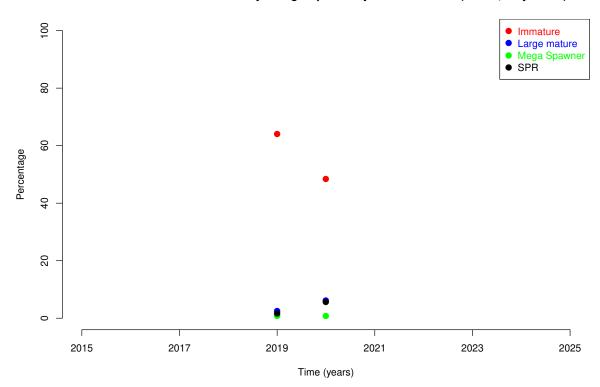
SPR is more than 40%. The stock is probably not over exploited, and the risk that the fishery will cause further stock decline is small. Risk level is low.

Trends in relative abundance by size group for Lethrinus olivaceus (ID #66, Lethrinidae), as calculated from linear regressions. The P value indicates the chance that this calculated trend is merely a result of stochastic variance.

- % Immature trend not available.
- % Large Mature trend not available.
- % Mega Spawner trend not available.
- % SPR trend not available.



Trends in relative abundance by size group for Lutjanus timorensis (ID #19, Lutjanidae)



The percentages of Lutjanus timorensis (ID #19, Lutjanidae) in most recent 365 days.

N (Catch) = 234,924, n (Sample) = 3,340

Immature (< 34cm): 45%

Small mature (>= 34cm, < 45cm): 50%

Large mature (>= 45cm): 5%

Mega spawner (≥ 49.5 cm): 1% (subset of large mature fish)

Spawning Potential Ratio: 3 %

The trade limit is about the same as the length at first maturity. This means that the trade puts a premium on fish that have spawned at least once, which improves sustainability of the fishery. Risk level is medium.

Between 30% and 50% of the fish in the catch are immature and have not had a chance to reproduce before capture. The fishery is in immediate danger of overfishing through overharvesting of juveniles, if fishing pressure is high. Catching small and immature fish needs to be actively avoided and a limit on overall fishing pressure is warranted. Risk level is high.

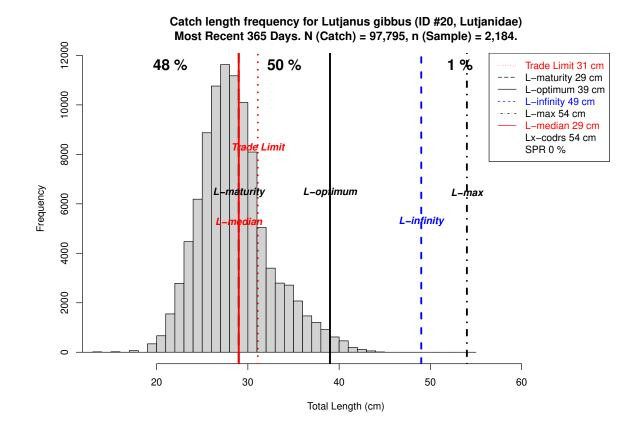
The vast majority of the fish in the catch have not yet achieved their growth potential. The harvest of small fish promotes growth overfishing and the size distribution for this species indicates that over exploitation through growth overfishing may already be happening. Risk level is high.

Less than 20% of the catch comprises of mega spawners. This indicates that the population may be severely affected by the fishery, and that there is a substantial risk of recruitment overfishing through over harvesting of the mega spawners, unless large numbers of mega spawners would be surviving at other habitats. There is no reason to assume that this is the case and therefore a reduction of fishing effort may be necessary in this fishery. Risk level is high.

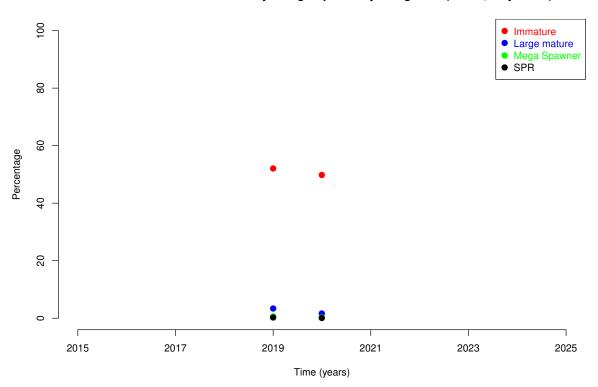
SPR is less than 25%. The fishery probably over-exploits the stock, and there is a substantial risk that the fishery will cause severe decline of the stock if fishing effort is not reduced. Risk level is high.

Trends in relative abundance by size group for Lutjanus timorensis (ID #19, Lutjanidae), as calculated from linear regressions. The P value indicates the chance that this calculated trend is merely a result of stochastic variance.

- % Immature trend not available.
- % Large Mature trend not available.
- % Mega Spawner trend not available.
- % SPR trend not available.



Trends in relative abundance by size group for Lutjanus gibbus (ID #20, Lutjanidae)



The percentages of Lutjanus gibbus (ID #20, Lutjanidae) in most recent 365 days.

N (Catch) = 97,795, n (Sample) = 2,184

Immature (< 29cm): 48%

Small mature (>= 29 cm, < 39 cm): 50%

Large mature (>= 39cm): 1%

Mega spawner (≥ 42.9 cm): 0% (subset of large mature fish)

Spawning Potential Ratio: 0 %

The trade limit is about the same as the length at first maturity. This means that the trade puts a premium on fish that have spawned at least once, which improves sustainability of the fishery. Risk level is medium.

Between 30% and 50% of the fish in the catch are immature and have not had a chance to reproduce before capture. The fishery is in immediate danger of overfishing through overharvesting of juveniles, if fishing pressure is high. Catching small and immature fish needs to be actively avoided and a limit on overall fishing pressure is warranted. Risk level is high.

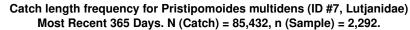
The vast majority of the fish in the catch have not yet achieved their growth potential. The harvest of small fish promotes growth overfishing and the size distribution for this species indicates that over exploitation through growth overfishing may already be happening. Risk level is high.

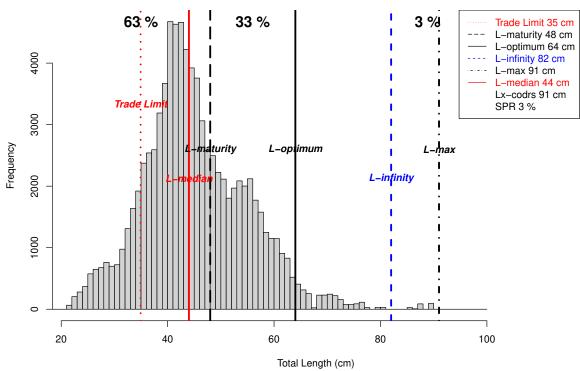
Less than 20% of the catch comprises of mega spawners. This indicates that the population may be severely affected by the fishery, and that there is a substantial risk of recruitment overfishing through over harvesting of the mega spawners, unless large numbers of mega spawners would be surviving at other habitats. There is no reason to assume that this is the case and therefore a reduction of fishing effort may be necessary in this fishery. Risk level is high.

SPR is less than 25%. The fishery probably over-exploits the stock, and there is a substantial risk that the fishery will cause severe decline of the stock if fishing effort is not reduced. Risk level is high.

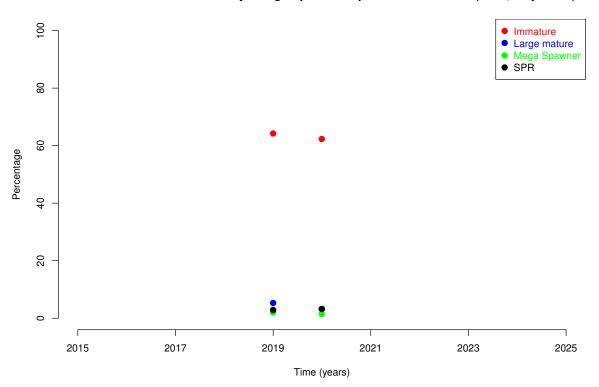
Trends in relative abundance by size group for Lutjanus gibbus (ID #20, Lutjanidae), as calculated from linear regressions. The P value indicates the chance that this calculated trend is merely a result of stochastic variance.

- % Immature trend not available.
- % Large Mature trend not available.
- % Mega Spawner trend not available.
- % SPR trend not available.





Trends in relative abundance by size group for Pristipomoides multidens (ID #7, Lutjanidae)



The percentages of Pristipomoides multidens (ID #7, Lutjanidae) in most recent 365 days.

N (Catch) = 85,432, n (Sample) = 2,292

Immature (< 48cm): 63%

Small mature (>= 48 cm, < 64 cm): 33%

Large mature (>= 64cm): 3%

Mega spawner (≥ 70.4 cm): 1% (subset of large mature fish)

Spawning Potential Ratio: 3 %

The trade limit is significantly lower than the length at first maturity. This means that the trade encourages capture of immature fish, which impairs sustainability. Risk level is high.

The majority of the fish in the catch have not had a chance to reproduce before capture. This fishery is most likely overfished already if fishing mortality is high for all size classes in the population. An immediate shift away from targeting juvenile fish and a reduction in overall fishing pressure is essential to prevent collapse of the stock. Risk level is high.

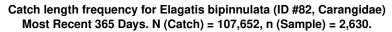
The vast majority of the fish in the catch have not yet achieved their growth potential. The harvest of small fish promotes growth overfishing and the size distribution for this species indicates that over exploitation through growth overfishing may already be happening. Risk level is high.

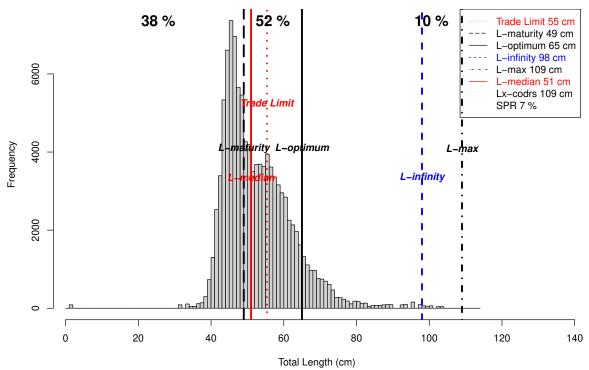
Less than 20% of the catch comprises of mega spawners. This indicates that the population may be severely affected by the fishery, and that there is a substantial risk of recruitment overfishing through over harvesting of the mega spawners, unless large numbers of mega spawners would be surviving at other habitats. There is no reason to assume that this is the case and therefore a reduction of fishing effort may be necessary in this fishery. Risk level is high.

SPR is less than 25%. The fishery probably over-exploits the stock, and there is a substantial risk that the fishery will cause severe decline of the stock if fishing effort is not reduced. Risk level is high.

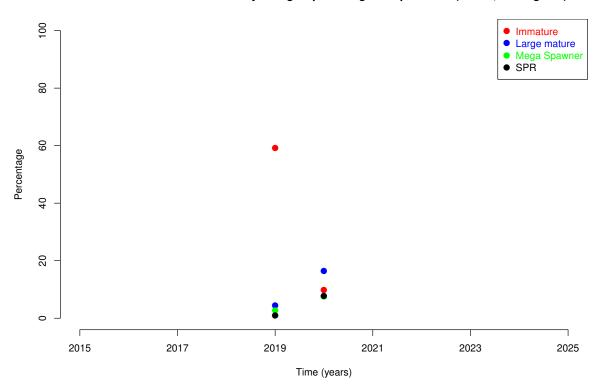
Trends in relative abundance by size group for Pristipomoides multidens (ID #7, Lutjanidae), as calculated from linear regressions. The P value indicates the chance that this calculated trend is merely a result of stochastic variance.

- % Immature trend not available.
- % Large Mature trend not available.
- % Mega Spawner trend not available.
- % SPR trend not available.





Trends in relative abundance by size group for Elagatis bipinnulata (ID #82, Carangidae)



The percentages of Elagatis bipinnulata (ID #82, Carangidae) in most recent 365 days.

N (Catch) = 107,652, n (Sample) = 2,630

Immature (< 49cm): 38%

Small mature (>= 49 cm, < 65 cm): 52%

Large mature (>= 65cm): 10%

Mega spawner (≥ 71.5 cm): 4% (subset of large mature fish)

Spawning Potential Ratio: 7 %

The trade limit is significantly higher than length at first maturity. This means that the trade puts a premium on fish that have spawned at least once. The trade does not cause any concern of recruitment overfishing for this species. Risk level is low.

Between 30% and 50% of the fish in the catch are immature and have not had a chance to reproduce before capture. The fishery is in immediate danger of overfishing through overharvesting of juveniles, if fishing pressure is high. Catching small and immature fish needs to be actively avoided and a limit on overall fishing pressure is warranted. Risk level is high.

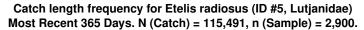
The vast majority of the fish in the catch have not yet achieved their growth potential. The harvest of small fish promotes growth overfishing and the size distribution for this species indicates that over exploitation through growth overfishing may already be happening. Risk level is high.

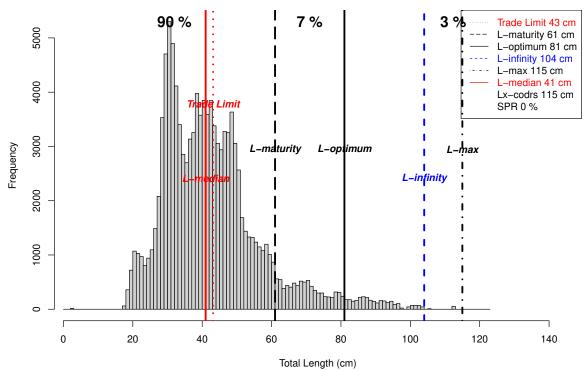
Less than 20% of the catch comprises of mega spawners. This indicates that the population may be severely affected by the fishery, and that there is a substantial risk of recruitment overfishing through over harvesting of the mega spawners, unless large numbers of mega spawners would be surviving at other habitats. There is no reason to assume that this is the case and therefore a reduction of fishing effort may be necessary in this fishery. Risk level is high.

SPR is less than 25%. The fishery probably over-exploits the stock, and there is a substantial risk that the fishery will cause severe decline of the stock if fishing effort is not reduced. Risk level is high.

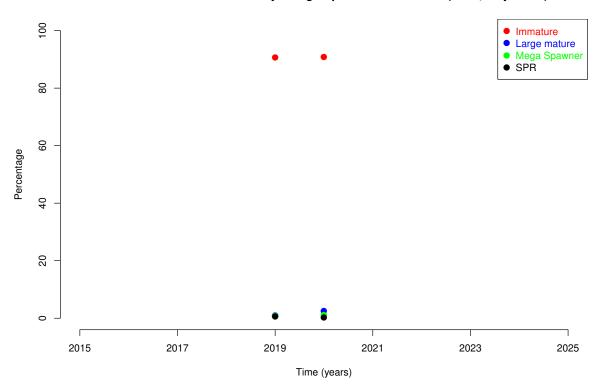
Trends in relative abundance by size group for Elagatis bipinnulata (ID #82, Carangidae), as calculated from linear regressions. The P value indicates the chance that this calculated trend is merely a result of stochastic variance.

- % Immature trend not available.
- % Large Mature trend not available.
- % Mega Spawner trend not available.
- % SPR trend not available.





Trends in relative abundance by size group for Etelis radiosus (ID #5, Lutjanidae)



```
The percentages of Etelis radiosus (ID \#5, Lutjanidae) in most recent 365 days.
```

N (Catch) = 115,491, n (Sample) = 2,900

Immature (< 61cm): 90%

Small mature (>= 61 cm, < 81 cm): 7%

Large mature (>= 81cm): 3%

Mega spawner (≥ 89.1 cm): 1% (subset of large mature fish)

Spawning Potential Ratio: 0 %

The trade limit is significantly lower than the length at first maturity. This means that the trade encourages capture of immature fish, which impairs sustainability. Risk level is high.

The majority of the fish in the catch have not had a chance to reproduce before capture. This fishery is most likely overfished already if fishing mortality is high for all size classes in the population. An immediate shift away from targeting juvenile fish and a reduction in overall fishing pressure is essential to prevent collapse of the stock. Risk level is high.

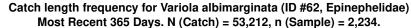
The vast majority of the fish in the catch have not yet achieved their growth potential. The harvest of small fish promotes growth overfishing and the size distribution for this species indicates that over exploitation through growth overfishing may already be happening. Risk level is high.

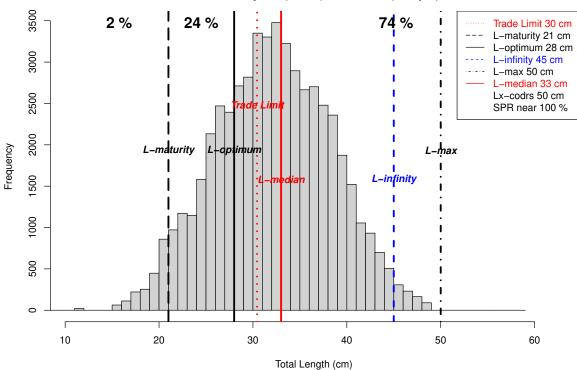
Less than 20% of the catch comprises of mega spawners. This indicates that the population may be severely affected by the fishery, and that there is a substantial risk of recruitment overfishing through over harvesting of the mega spawners, unless large numbers of mega spawners would be surviving at other habitats. There is no reason to assume that this is the case and therefore a reduction of fishing effort may be necessary in this fishery. Risk level is high.

SPR is less than 25%. The fishery probably over-exploits the stock, and there is a substantial risk that the fishery will cause severe decline of the stock if fishing effort is not reduced. Risk level is high.

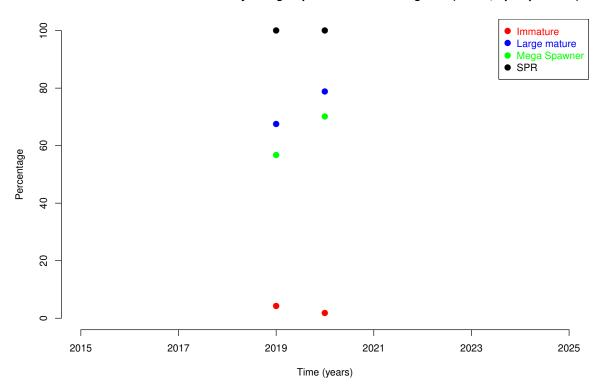
Trends in relative abundance by size group for Etelis radiosus (ID #5, Lutjanidae), as calculated from linear regressions. The P value indicates the chance that this calculated trend is merely a result of stochastic variance.

- % Immature trend not available.
- % Large Mature trend not available.
- % Mega Spawner trend not available.
- % SPR trend not available.





Trends in relative abundance by size group for Variola albimarginata (ID #62, Epinephelidae)



The percentages of Variola albimarginata (ID #62, Epinephelidae) in most recent 365 days.

N (Catch) = 53,212, n (Sample) = 2,234

Immature (< 21cm): 2%

Small mature (>= 21 cm, < 28 cm): 24%

Large mature (>= 28cm): 74%

Mega spawner (>= 30.8cm): 64% (subset of large mature fish)

Spawning Potential Ratio: near 100 %

The trade limit is significantly higher than length at first maturity. This means that the trade puts a premium on fish that have spawned at least once. The trade does not cause any concern of recruitment overfishing for this species. Risk level is low.

At least 90% of the fish in the catch are mature specimens that have spawned at least once before they were caught. The fishery does not depend on immature size classes for this species and is considered safe for this indicator. This fishery will not be causing overfishing through over harvesting of juveniles for this species. Risk level is low.

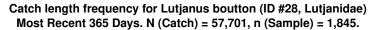
The majority of the catch consists of size classes around or above the optimum harvest size. This means that the impact of the fishery is minimized for this species. Potentially higher yields of this species could be achieved by catching them at somewhat smaller size, although capture of smaller specimen may take place already in other fisheries. Risk level is low.

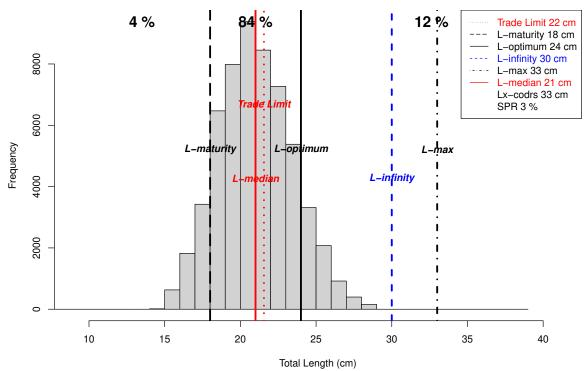
More than 30% of the catch consists of mega spawners which indicates that this fish population is in good health unless large amounts of much smaller fish from the same population are caught by other fisheries. Risk level is low.

SPR is more than 40%. The stock is probably not over exploited, and the risk that the fishery will cause further stock decline is small. Risk level is low.

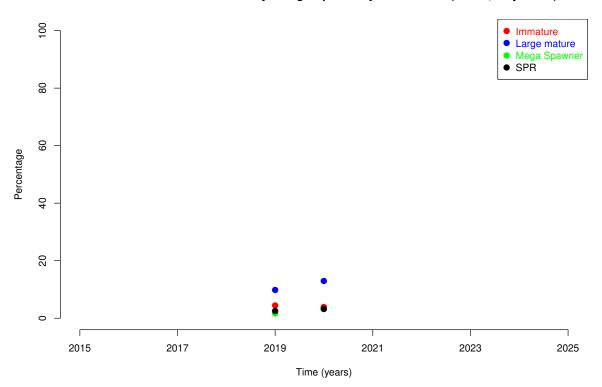
Trends in relative abundance by size group for Variola albimarginata (ID #62, Epinephelidae), as calculated from linear regressions. The P value indicates the chance that this calculated trend is merely a result of stochastic variance.

- % Immature trend not available.
- % Large Mature trend not available.
- % Mega Spawner trend not available.
- % SPR trend not available.





Trends in relative abundance by size group for Lutjanus boutton (ID #28, Lutjanidae)



The percentages of Lutjanus boutton (ID #28, Lutjanidae) in most recent 365 days.

N (Catch) = 57,701, n (Sample) = 1,845

Immature (< 18cm): 4%

Small mature (>= 18 cm, < 24 cm): 84%

Large mature (>= 24cm): 12%

Mega spawner (≥ 26.4 cm): 3% (subset of large mature fish)

Spawning Potential Ratio: 3 %

The trade limit is significantly higher than length at first maturity. This means that the trade puts a premium on fish that have spawned at least once. The trade does not cause any concern of recruitment overfishing for this species. Risk level is low.

At least 90% of the fish in the catch are mature specimens that have spawned at least once before they were caught. The fishery does not depend on immature size classes for this species and is considered safe for this indicator. This fishery will not be causing overfishing through over harvesting of juveniles for this species. Risk level is low.

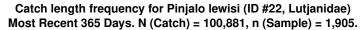
The vast majority of the fish in the catch have not yet achieved their growth potential. The harvest of small fish promotes growth overfishing and the size distribution for this species indicates that over exploitation through growth overfishing may already be happening. Risk level is high.

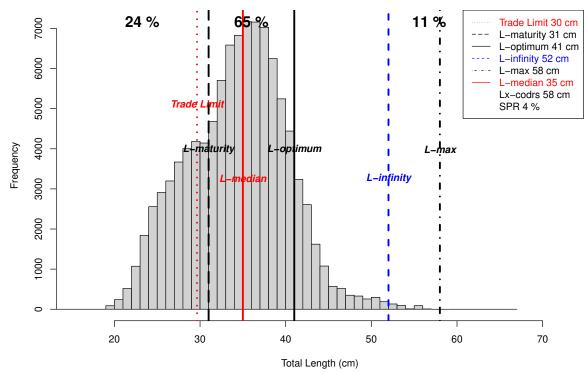
Less than 20% of the catch comprises of mega spawners. This indicates that the population may be severely affected by the fishery, and that there is a substantial risk of recruitment overfishing through over harvesting of the mega spawners, unless large numbers of mega spawners would be surviving at other habitats. There is no reason to assume that this is the case and therefore a reduction of fishing effort may be necessary in this fishery. Risk level is high.

SPR is less than 25%. The fishery probably over-exploits the stock, and there is a substantial risk that the fishery will cause severe decline of the stock if fishing effort is not reduced. Risk level is high.

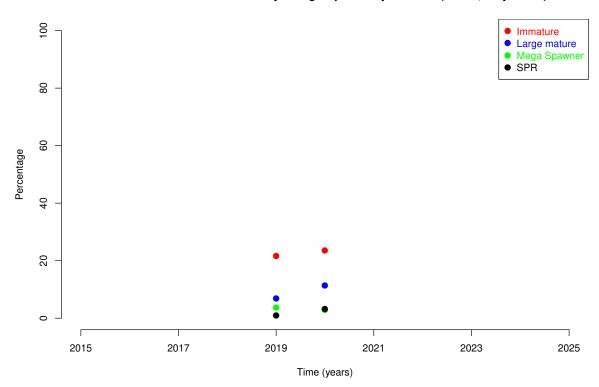
Trends in relative abundance by size group for Lutjanus boutton (ID #28, Lutjanidae), as calculated from linear regressions. The P value indicates the chance that this calculated trend is merely a result of stochastic variance.

- % Immature trend not available.
- % Large Mature trend not available.
- % Mega Spawner trend not available.
- % SPR trend not available.





Trends in relative abundance by size group for Pinjalo lewisi (ID #22, Lutjanidae)



The percentages of Pinjalo lewisi (ID #22, Lutjanidae) in most recent 365 days.

N (Catch) = 100,881, n (Sample) = 1,905

Immature (< 31cm): 24%

Small mature (>= 31cm, < 41cm): 65%

Large mature (>= 41cm): 11%

Mega spawner (≥ 45.1 cm): 3% (subset of large mature fish)

Spawning Potential Ratio: 4 %

The trade limit is about the same as the length at first maturity. This means that the trade puts a premium on fish that have spawned at least once, which improves sustainability of the fishery. Risk level is medium.

Between 20% and 30% of the fish in the catch are specimens that have not yet reproduced. This is reason for concern in terms of potential overfishing through overharvesting of juveniles, if fishing pressure is high and percentages immature fish would further rise. Targeting larger fish and avoiding small fish in the catch will promote a sustainable fishery. Risk level is medium.

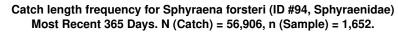
The vast majority of the fish in the catch have not yet achieved their growth potential. The harvest of small fish promotes growth overfishing and the size distribution for this species indicates that over exploitation through growth overfishing may already be happening. Risk level is high.

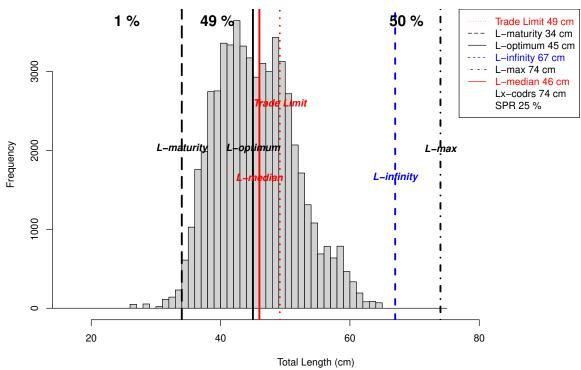
Less than 20% of the catch comprises of mega spawners. This indicates that the population may be severely affected by the fishery, and that there is a substantial risk of recruitment overfishing through over harvesting of the mega spawners, unless large numbers of mega spawners would be surviving at other habitats. There is no reason to assume that this is the case and therefore a reduction of fishing effort may be necessary in this fishery. Risk level is high.

SPR is less than 25%. The fishery probably over-exploits the stock, and there is a substantial risk that the fishery will cause severe decline of the stock if fishing effort is not reduced. Risk level is high.

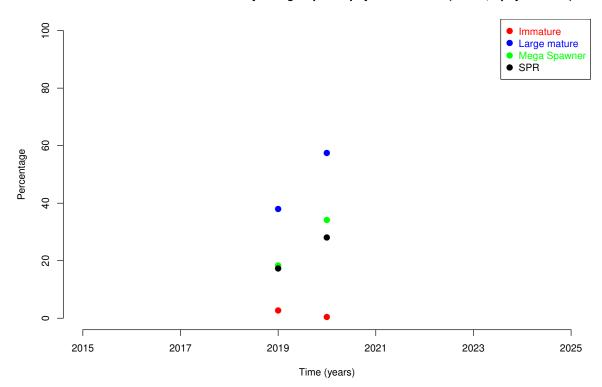
Trends in relative abundance by size group for Pinjalo lewisi (ID #22, Lutjanidae), as calculated from linear regressions. The P value indicates the chance that this calculated trend is merely a result of stochastic variance.

- % Immature trend not available.
- % Large Mature trend not available.
- % Mega Spawner trend not available.
- % SPR trend not available.





Trends in relative abundance by size group for Sphyraena forsteri (ID #94, Sphyraenidae)



The percentages of Sphyraena forsteri (ID #94, Sphyraenidae) in most recent 365 days.

N (Catch) = 56,906, n (Sample) = 1,652

Immature (< 34cm): 1%

Small mature (>= 34cm, < 45cm): 49%

Large mature (>= 45cm): 50%

Mega spawner (>= 49.5cm): 28% (subset of large mature fish)

Spawning Potential Ratio: 25 %

The trade limit is significantly higher than length at first maturity. This means that the trade puts a premium on fish that have spawned at least once. The trade does not cause any concern of recruitment overfishing for this species. Risk level is low.

At least 90% of the fish in the catch are mature specimens that have spawned at least once before they were caught. The fishery does not depend on immature size classes for this species and is considered safe for this indicator. This fishery will not be causing overfishing through over harvesting of juveniles for this species. Risk level is low.

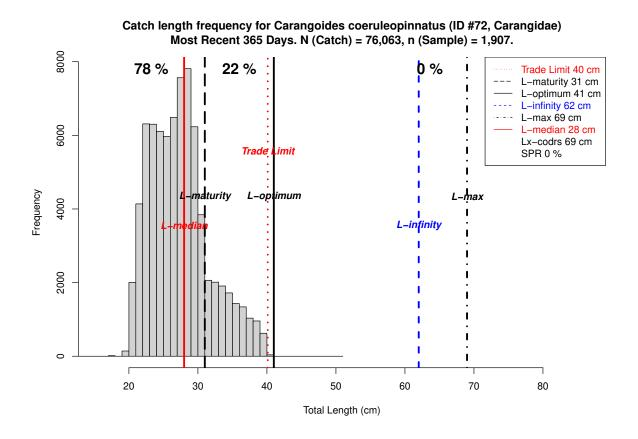
The majority of the catch consists of size classes around or above the optimum harvest size. This means that the impact of the fishery is minimized for this species. Potentially higher yields of this species could be achieved by catching them at somewhat smaller size, although capture of smaller specimen may take place already in other fisheries. Risk level is low.

The percentage of mega spawners is between 20 and 30%. There is no immediate reason for concern, though fishing pressure may be significantly reducing the percentage of mega-spawners, which may negatively affect the reproductive output of this population. Risk level is medium.

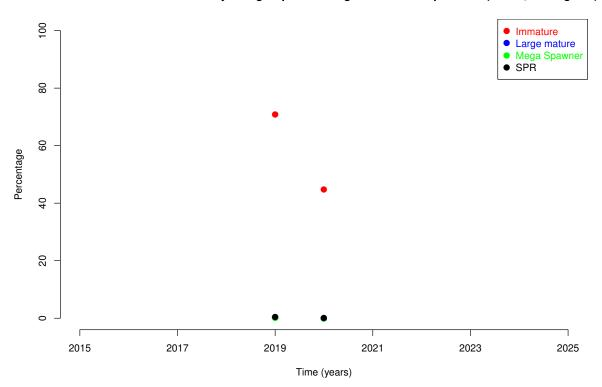
SPR is less than 25%. The fishery probably over-exploits the stock, and there is a substantial risk that the fishery will cause severe decline of the stock if fishing effort is not reduced. Risk level is high.

Trends in relative abundance by size group for Sphyraena forsteri (ID #94, Sphyraenidae), as calculated from linear regressions. The P value indicates the chance that this calculated trend is merely a result of stochastic variance.

- % Immature trend not available.
- % Large Mature trend not available.
- % Mega Spawner trend not available.
- % SPR trend not available.



Trends in relative abundance by size group for Carangoides coeruleopinnatus (ID #72, Carangidae)



The percentages of Carangoides coerule opinnatus (ID #72, Carangidae) in most recent 365 days.

N (Catch) = 76,063, n (Sample) = 1,907

Immature (< 31cm): 78%

Small mature (>= 31cm, < 41cm): 22%

Large mature (>= 41cm): 0%

Mega spawner (≥ 45.1 cm): 0% (subset of large mature fish)

Spawning Potential Ratio: 0 %

The trade limit is significantly higher than length at first maturity. This means that the trade puts a premium on fish that have spawned at least once. The trade does not cause any concern of recruitment overfishing for this species. Risk level is low.

The majority of the fish in the catch have not had a chance to reproduce before capture. This fishery is most likely overfished already if fishing mortality is high for all size classes in the population. An immediate shift away from targeting juvenile fish and a reduction in overall fishing pressure is essential to prevent collapse of the stock. Risk level is high.

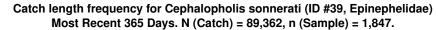
The vast majority of the fish in the catch have not yet achieved their growth potential. The harvest of small fish promotes growth overfishing and the size distribution for this species indicates that over exploitation through growth overfishing may already be happening. Risk level is high.

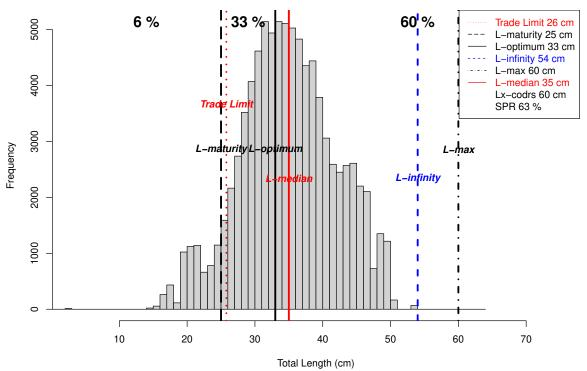
Less than 20% of the catch comprises of mega spawners. This indicates that the population may be severely affected by the fishery, and that there is a substantial risk of recruitment overfishing through over harvesting of the mega spawners, unless large numbers of mega spawners would be surviving at other habitats. There is no reason to assume that this is the case and therefore a reduction of fishing effort may be necessary in this fishery. Risk level is high.

SPR is less than 25%. The fishery probably over-exploits the stock, and there is a substantial risk that the fishery will cause severe decline of the stock if fishing effort is not reduced. Risk level is high.

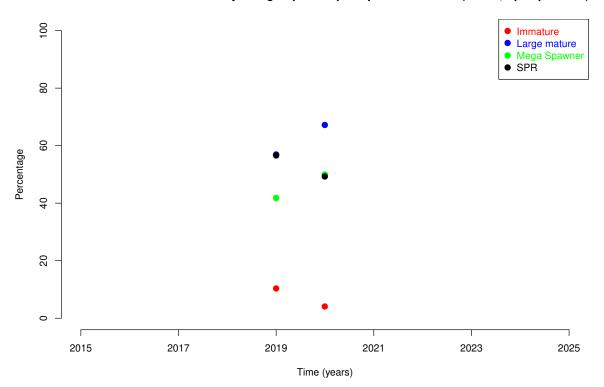
Trends in relative abundance by size group for Carangoides coerule opinnatus (ID #72, Carangidae), as calculated from linear regressions. The P value indicates the chance that this calculated trend is merely a result of stochastic variance.

- % Immature trend not available.
- % Large Mature trend not available.
- % Mega Spawner trend not available.
- % SPR trend not available.





Trends in relative abundance by size group for Cephalopholis sonnerati (ID #39, Epinephelidae)



The percentages of Cephalopholis sonnerati (ID #39, Epinephelidae) in most recent 365 days.

N (Catch) = 89,362, n (Sample) = 1,847

Immature (< 25cm): 6%

Small mature (>= 25cm, < 33cm): 33%

Large mature (>= 33cm): 60%

Mega spawner (>= 36.3cm): 43% (subset of large mature fish)

Spawning Potential Ratio: 63 %

The trade limit is about the same as the length at first maturity. This means that the trade puts a premium on fish that have spawned at least once, which improves sustainability of the fishery. Risk level is medium.

At least 90% of the fish in the catch are mature specimens that have spawned at least once before they were caught. The fishery does not depend on immature size classes for this species and is considered safe for this indicator. This fishery will not be causing overfishing through over harvesting of juveniles for this species. Risk level is low.

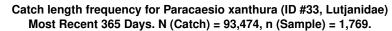
The majority of the catch consists of size classes around or above the optimum harvest size. This means that the impact of the fishery is minimized for this species. Potentially higher yields of this species could be achieved by catching them at somewhat smaller size, although capture of smaller specimen may take place already in other fisheries. Risk level is low.

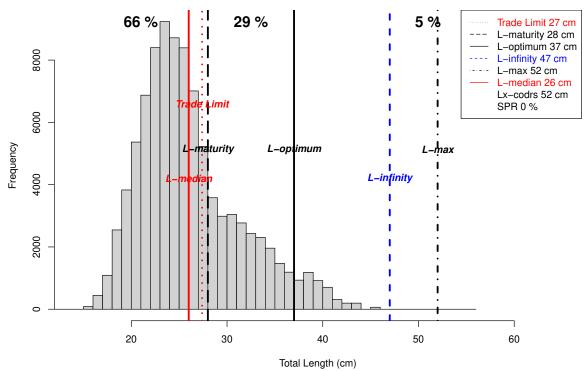
More than 30% of the catch consists of mega spawners which indicates that this fish population is in good health unless large amounts of much smaller fish from the same population are caught by other fisheries. Risk level is low.

SPR is more than 40%. The stock is probably not over exploited, and the risk that the fishery will cause further stock decline is small. Risk level is low.

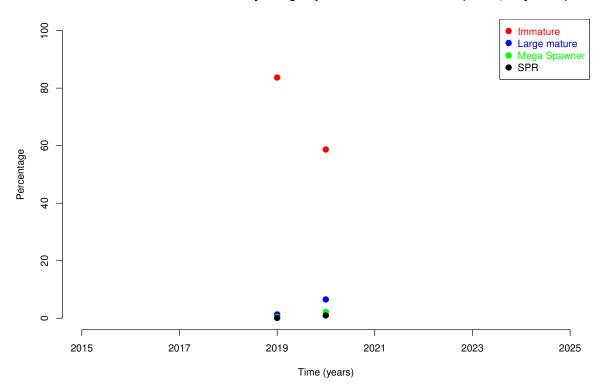
Trends in relative abundance by size group for Cephalopholis sonnerati (ID #39, Epinephelidae), as calculated from linear regressions. The P value indicates the chance that this calculated trend is merely a result of stochastic variance.

- % Immature trend not available.
- % Large Mature trend not available.
- % Mega Spawner trend not available.
- % SPR trend not available.





Trends in relative abundance by size group for Paracaesio xanthura (ID #33, Lutjanidae)



The percentages of Paracaesio xanthura (ID #33, Lutjanidae) in most recent 365 days.

N (Catch) = 93,474, n (Sample) = 1,769

Immature (< 28cm): 66%

Small mature (>= 28cm, < 37cm): 29%

Large mature (>= 37cm): 5%

Mega spawner (≥ 40.7 cm): 2% (subset of large mature fish)

Spawning Potential Ratio: 0 %

The trade limit is about the same as the length at first maturity. This means that the trade puts a premium on fish that have spawned at least once, which improves sustainability of the fishery. Risk level is medium.

The majority of the fish in the catch have not had a chance to reproduce before capture. This fishery is most likely overfished already if fishing mortality is high for all size classes in the population. An immediate shift away from targeting juvenile fish and a reduction in overall fishing pressure is essential to prevent collapse of the stock. Risk level is high.

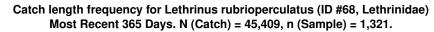
The vast majority of the fish in the catch have not yet achieved their growth potential. The harvest of small fish promotes growth overfishing and the size distribution for this species indicates that over exploitation through growth overfishing may already be happening. Risk level is high.

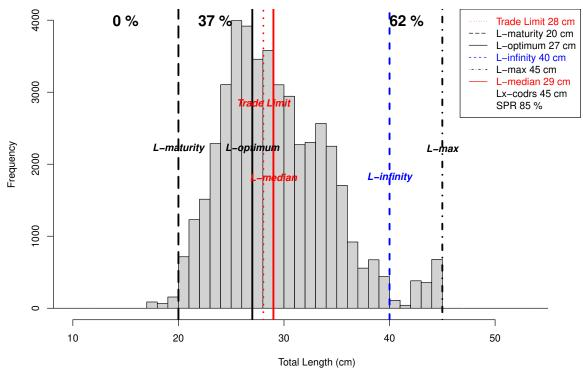
Less than 20% of the catch comprises of mega spawners. This indicates that the population may be severely affected by the fishery, and that there is a substantial risk of recruitment overfishing through over harvesting of the mega spawners, unless large numbers of mega spawners would be surviving at other habitats. There is no reason to assume that this is the case and therefore a reduction of fishing effort may be necessary in this fishery. Risk level is high.

SPR is less than 25%. The fishery probably over-exploits the stock, and there is a substantial risk that the fishery will cause severe decline of the stock if fishing effort is not reduced. Risk level is high.

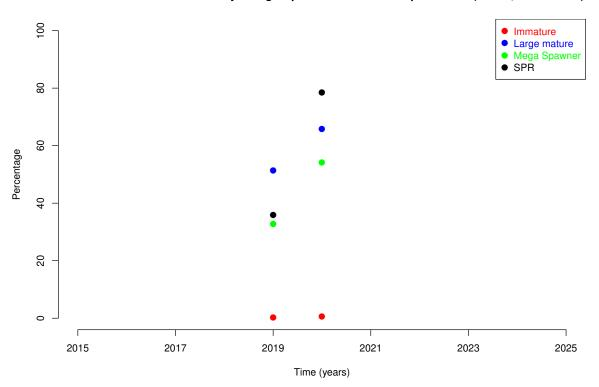
Trends in relative abundance by size group for Paracaesio xanthura (ID #33, Lutjanidae), as calculated from linear regressions. The P value indicates the chance that this calculated trend is merely a result of stochastic variance.

- % Immature trend not available.
- % Large Mature trend not available.
- % Mega Spawner trend not available.
- % SPR trend not available.





Trends in relative abundance by size group for Lethrinus rubrioperculatus (ID #68, Lethrinidae)



The percentages of Lethrinus rubrioperculatus (ID #68, Lethrinidae) in most recent 365 days.

N (Catch) = 45,409, n (Sample) = 1,321

Immature (< 20cm): 0%

Small mature (>= 20 cm, < 27 cm): 37%

Large mature (>= 27cm): 62%

Mega spawner (≥ 29.7 cm): 47% (subset of large mature fish)

Spawning Potential Ratio: 85 %

The trade limit is significantly higher than length at first maturity. This means that the trade puts a premium on fish that have spawned at least once. The trade does not cause any concern of recruitment overfishing for this species. Risk level is low.

At least 90% of the fish in the catch are mature specimens that have spawned at least once before they were caught. The fishery does not depend on immature size classes for this species and is considered safe for this indicator. This fishery will not be causing overfishing through over harvesting of juveniles for this species. Risk level is low.

The majority of the catch consists of size classes around or above the optimum harvest size. This means that the impact of the fishery is minimized for this species. Potentially higher yields of this species could be achieved by catching them at somewhat smaller size, although capture of smaller specimen may take place already in other fisheries. Risk level is low.

More than 30% of the catch consists of mega spawners which indicates that this fish population is in good health unless large amounts of much smaller fish from the same population are caught by other fisheries. Risk level is low.

SPR is more than 40%. The stock is probably not over exploited, and the risk that the fishery will cause further stock decline is small. Risk level is low.

Trends in relative abundance by size group for Lethrinus rubrioperculatus (ID #68, Lethrinidae), as calculated from linear regressions. The P value indicates the chance that this calculated trend is merely a result of stochastic variance.

- % Immature trend not available.
- % Large Mature trend not available.
- % Mega Spawner trend not available.
- % SPR trend not available.

Table 4.1: Values of indicators over the most recent 365 days in length-based assessments for the top 50 most abundant species by total CODRS samples in WPP 572.

| Rank | #ID | Species | Trade Limit | Immature | Exploitation | Mega Spawn | SPR |
|------|-----|------------------------------|-------------|----------|--------------|------------|----------------------|
| | | | Prop. Lmat | % | % | % | % |
| 1 | 10 | Pristipomoides sieboldii | 0.83 | 67 | 99 | 0 | 0 |
| 2 | 9 | Pristipomoides filamentosus | 0.69 | 96 | 100 | 0 | 0 |
| 3 | 8 | Pristipomoides typus | 0.80 | 64 | 96 | 2 | 3 |
| 4 | 1 | Aphareus rutilans | 0.78 | 87 | 97 | 1 | 0 |
| 5 | 2 | Aprion virescens | 0.81 | 94 | 99 | 0 | 0 |
| 6 | 45 | Epinephelus areolatus | 1.31 | 5 | 44 | 43 | 35 |
| 7 | 66 | Lethrinus olivaceus | 0.62 | 6 | 61 | 24 | 43 |
| 8 | 19 | Lutjanus timorensis | 0.98 | 45 | 95 | 1 | 3 |
| 9 | 20 | Lutjanus gibbus | 1.07 | 48 | 99 | 0 | 0 |
| 10 | 7 | Pristipomoides multidens | 0.73 | 63 | 97 | 1 | 3 |
| 11 | 82 | Elagatis bipinnulata | 1.13 | 38 | 90 | 4 | 7 |
| 12 | 5 | Etelis radiosus | 0.71 | 90 | 97 | 1 | 0 |
| 13 | 62 | Variola albimarginata | 1.45 | 2 | 26 | 64 | $\mathrm{near}\ 100$ |
| 14 | 28 | Lutjanus boutton | 1.20 | 4 | 88 | 3 | 3 |
| 15 | 22 | Pinjalo lewisi | 0.96 | 24 | 89 | 3 | 4 |
| 16 | 94 | Sphyraena forsteri | 1.45 | 1 | 50 | 28 | 25 |
| 17 | 72 | Carangoides coeruleopinnatus | 1.29 | 78 | 100 | 0 | 0 |
| 18 | 39 | Cephalopholis sonnerati | 1.03 | 6 | 40 | 43 | 63 |
| 19 | 33 | Paracaesio xanthura | 0.98 | 66 | 95 | 2 | 0 |
| 20 | 68 | Lethrinus rubrioperculatus | 1.40 | 0 | 38 | 47 | 85 |
| 21 | 84 | Seriola rivoliana | 1.00 | 98 | 99 | 0 | 0 |
| 22 | 78 | Caranx ignobilis | 0.89 | 3 | 80 | 7 | 13 |
| 23 | 96 | Parascolopsis eriomma | 1.37 | 0 | 47 | 25 | 13 |
| 24 | 95 | Sphyraena putnamae | 1.22 | 76 | 99 | 1 | 1 |
| 25 | 73 | Carangoides fulvoguttatus | 0.97 | 45 | 85 | 8 | 27 |
| 26 | 6 | Etelis coruscans | 0.59 | 83 | 97 | 0 | 1 |
| 27 | 80 | Caranx sexfasciatus | 1.24 | 1 | 23 | 52 | near 100 |
| 28 | 29 | Lutjanus rivulatus | 0.67 | 35 | 88 | 4 | 8 |
| 29 | 70 | Gymnocranius grandoculis | 0.85 | 21 | 78 | 15 | 17 |
| 30 | 15 | Lutjanus argentimaculatus | 0.62 | 10 | 63 | 19 | 28 |
| 31 | 85 | Erythrocles schlegelii | 1.31 | 63 | 86 | 10 | 6 |
| 32 | 16 | Lutjanus bohar | 0.67 | 22 | 80 | 7 | 8 |
| 33 | 4 | Etelis sp. | 0.50 | 41 | 96 | 1 | 2 |
| 34 | 55 | Epinephelus epistictus | 1.34 | 3 | 22 | 73 | $\mathrm{near}\ 100$ |
| 35 | 71 | Gymnocranius griseus | 1.53 | 1 | 48 | 38 | 62 |
| 36 | 63 | Lethrinus lentjan | 1.05 | 0 | 7 | 80 | 53 |
| 37 | 42 | Epinephelus radiatus | 0.58 | 48 | 98 | 0 | 0 |
| 38 | 59 | Hyporthodus octofasciatus | 0.57 | 85 | 98 | 1 | 1 |
| 39 | 17 | Lutjanus malabaricus | | unknown | unknown | unknown | unknown |
| 40 | 21 | Lutjanus erythropterus | 0.86 | 1 | 53 | 9 | 5 |
| 43 | 23 | Pinjalo pinjalo | | unknown | unknown | unknown | unknown |
| 44 | 79 | Caranx lugubris | | unknown | unknown | unknown | unknown |
| 47 | 49 | Epinephelus malabaricus | | unknown | unknown | unknown | unknown |

Table 4.2: Risk levels in the fisheries over the most recent 365 days for the top 50 most abundant species by total CODRS samples in WPP 572.

| Rank | #ID | Species | Trade Limit | Immature | Exploitation | Mega Spawn | SPR |
|------|-----|------------------------------|-------------------|-------------------|-------------------|-------------------|-------------------|
| 1 | 10 | Pristipomoides sieboldii | high | high | high | high | high |
| 2 | 9 | Pristipomoides filamentosus | high | high | high | high | high |
| 3 | 8 | Pristipomoides typus | high | high | high | high | high |
| 4 | 1 | Aphareus rutilans | high | high | high | high | high |
| 5 | 2 | Aprion virescens | high | high | high | high | high |
| 6 | 45 | Epinephelus areolatus | low | \mathbf{low} | low | low | \mathbf{medium} |
| 7 | 66 | Lethrinus olivaceus | high | low | \mathbf{medium} | \mathbf{medium} | \mathbf{low} |
| 8 | 19 | Lutjanus timorensis | \mathbf{medium} | high | high | high | high |
| 9 | 20 | Lutjanus gibbus | \mathbf{medium} | high | high | high | high |
| 10 | 7 | Pristipomoides multidens | high | high | high | high | high |
| 11 | 82 | Elagatis bipinnulata | \mathbf{low} | high | high | high | high |
| 12 | 5 | Etelis radiosus | high | high | high | high | high |
| 13 | 62 | Variola albimarginata | \mathbf{low} | \mathbf{low} | low | low | \mathbf{low} |
| 14 | 28 | Lutjanus boutton | \mathbf{low} | \mathbf{low} | high | high | high |
| 15 | 22 | Pinjalo lewisi | \mathbf{medium} | \mathbf{medium} | high | high | high |
| 16 | 94 | Sphyraena forsteri | \mathbf{low} | \mathbf{low} | low | \mathbf{medium} | high |
| 17 | 72 | Carangoides coeruleopinnatus | \mathbf{low} | high | high | high | high |
| 18 | 39 | Cephalopholis sonnerati | \mathbf{medium} | \mathbf{low} | low | low | \mathbf{low} |
| 19 | 33 | Paracaesio xanthura | \mathbf{medium} | high | high | high | high |
| 20 | 68 | Lethrinus rubrioperculatus | \mathbf{low} | low | low | low | \mathbf{low} |
| 21 | 84 | Seriola rivoliana | \mathbf{medium} | high | high | \mathbf{high} | \mathbf{high} |
| 22 | 78 | Caranx ignobilis | high | \mathbf{low} | high | high | high |
| 23 | 96 | Parascolopsis eriomma | \mathbf{low} | low | low | \mathbf{medium} | \mathbf{high} |
| 24 | 95 | Sphyraena putnamae | low | \mathbf{high} | \mathbf{high} | \mathbf{high} | \mathbf{high} |
| 25 | 73 | Carangoides fulvoguttatus | \mathbf{medium} | \mathbf{high} | \mathbf{high} | \mathbf{high} | \mathbf{medium} |
| 26 | 6 | Etelis coruscans | high | high | high | \mathbf{high} | \mathbf{high} |
| 27 | 80 | Caranx sexfasciatus | low | low | low | low | \mathbf{low} |
| 28 | 29 | Lutjanus rivulatus | \mathbf{high} | \mathbf{high} | \mathbf{high} | \mathbf{high} | \mathbf{high} |
| 29 | 70 | Gymnocranius grandoculis | \mathbf{high} | medium | \mathbf{high} | \mathbf{high} | \mathbf{high} |
| 30 | 15 | Lutjanus argentimaculatus | \mathbf{high} | medium | \mathbf{medium} | \mathbf{high} | \mathbf{medium} |
| 31 | 85 | Erythrocles schlegelii | low | \mathbf{high} | \mathbf{high} | \mathbf{high} | \mathbf{high} |
| 32 | 16 | Lutjanus bohar | \mathbf{high} | \mathbf{medium} | \mathbf{high} | \mathbf{high} | \mathbf{high} |
| 33 | 4 | Etelis sp. | \mathbf{high} | \mathbf{high} | \mathbf{high} | \mathbf{high} | \mathbf{high} |
| 34 | 55 | Epinephelus epistictus | low | low | low | low | \mathbf{low} |
| 35 | 71 | Gymnocranius griseus | low | low | low | low | \mathbf{low} |
| 36 | 63 | Lethrinus lentjan | \mathbf{medium} | \mathbf{low} | low | low | \mathbf{low} |
| 37 | 42 | Epinephelus radiatus | \mathbf{high} | \mathbf{high} | \mathbf{high} | \mathbf{high} | \mathbf{high} |
| 38 | 59 | Hyporthodus octofasciatus | \mathbf{high} | high | \mathbf{high} | \mathbf{high} | \mathbf{high} |
| 39 | 17 | Lutjanus malabaricus | unknown | ${\bf unknown}$ | unknown | unknown | unknown |
| 40 | 21 | Lutjanus erythropterus | high | low | \mathbf{medium} | \mathbf{high} | high |
| 43 | 23 | Pinjalo pinjalo | unknown | ${\bf unknown}$ | ${\bf unknown}$ | unknown | unknown |
| 44 | 79 | Caranx lugubris | unknown | ${\bf unknown}$ | ${\bf unknown}$ | unknown | unknown |
| 47 | 49 | Epinephelus malabaricus | unknown | unknown | unknown | unknown | unknown |

Table 4.3: Trends during recent years for SPR and relative abundance by size group for the top 50 most abundant species by total CODRS samples in WPP 572.

| Rank | #ID | Species | % Immature | % Large Mature | % Mega Spawner | % SPR |
|------|-----|------------------------------|-----------------|----------------|-----------------|---------|
| 1 | 10 | Pristipomoides sieboldii | unknown | unknown | unknown | unknown |
| 2 | 9 | Pristipomoides filamentosus | unknown | unknown | unknown | unknown |
| 3 | 8 | Pristipomoides typus | unknown | unknown | unknown | unknown |
| 4 | 1 | Aphareus rutilans | unknown | unknown | unknown | unknown |
| 5 | 2 | Aprion virescens | unknown | unknown | unknown | unknown |
| 6 | 45 | Epinephelus areolatus | unknown | unknown | unknown | unknown |
| 7 | 66 | Lethrinus olivaceus | unknown | unknown | unknown | unknown |
| 8 | 19 | Lutjanus timorensis | unknown | unknown | unknown | unknown |
| 9 | 20 | Lutjanus gibbus | unknown | unknown | unknown | unknown |
| 10 | 7 | Pristipomoides multidens | unknown | unknown | unknown | unknown |
| 11 | 82 | Elagatis bipinnulata | unknown | unknown | unknown | unknown |
| 12 | 5 | Etelis radiosus | unknown | unknown | unknown | unknown |
| 13 | 62 | Variola albimarginata | unknown | unknown | unknown | unknown |
| 14 | 28 | Lutjanus boutton | unknown | unknown | unknown | unknown |
| 15 | 22 | Pinjalo lewisi | unknown | unknown | unknown | unknown |
| 16 | 94 | Sphyraena forsteri | ${\bf unknown}$ | unknown | unknown | unknown |
| 17 | 72 | Carangoides coeruleopinnatus | unknown | unknown | unknown | unknown |
| 18 | 39 | Cephalopholis sonnerati | ${\bf unknown}$ | unknown | unknown | unknown |
| 19 | 33 | Paracaesio xanthura | ${\bf unknown}$ | unknown | unknown | unknown |
| 20 | 68 | Lethrinus rubrioperculatus | unknown | unknown | ${\bf unknown}$ | unknown |
| 21 | 84 | Seriola rivoliana | unknown | unknown | unknown | unknown |
| 22 | 78 | Caranx ignobilis | ${\bf unknown}$ | unknown | unknown | unknown |
| 23 | 96 | Parascolopsis eriomma | unknown | unknown | ${\bf unknown}$ | unknown |
| 24 | 95 | Sphyraena putnamae | unknown | unknown | ${\bf unknown}$ | unknown |
| 25 | 73 | Carangoides fulvoguttatus | unknown | unknown | unknown | unknown |
| 26 | 6 | Etelis coruscans | unknown | unknown | ${\bf unknown}$ | unknown |
| 27 | 80 | Caranx sexfasciatus | unknown | unknown | ${\bf unknown}$ | unknown |
| 28 | 29 | Lutjanus rivulatus | unknown | unknown | ${\bf unknown}$ | unknown |
| 29 | 70 | Gymnocranius grandoculis | unknown | unknown | ${\bf unknown}$ | unknown |
| 30 | 15 | Lutjanus argentimaculatus | unknown | unknown | ${\bf unknown}$ | unknown |
| 31 | 85 | Erythrocles schlegelii | unknown | unknown | unknown | unknown |
| 32 | 16 | Lutjanus bohar | unknown | unknown | ${\bf unknown}$ | unknown |
| 33 | 4 | Etelis sp. | unknown | unknown | unknown | unknown |
| 34 | 55 | Epinephelus epistictus | unknown | unknown | ${\bf unknown}$ | unknown |
| 35 | 71 | Gymnocranius griseus | unknown | unknown | unknown | unknown |
| 36 | 63 | Lethrinus lentjan | unknown | unknown | unknown | unknown |
| 37 | 42 | Epinephelus radiatus | ${\bf unknown}$ | unknown | unknown | unknown |
| 38 | 59 | Hyporthodus octofasciatus | ${\bf unknown}$ | unknown | unknown | unknown |
| 39 | 17 | Lutjanus malabaricus | ${\bf unknown}$ | unknown | unknown | unknown |
| 40 | 21 | Lutjanus erythropterus | ${\bf unknown}$ | unknown | unknown | unknown |
| 43 | 23 | Pinjalo pinjalo | ${\bf unknown}$ | unknown | unknown | unknown |
| 44 | 79 | Caranx lugubris | ${\bf unknown}$ | unknown | unknown | unknown |
| 47 | 49 | Epinephelus malabaricus | unknown | unknown | unknown | unknown |

5 Discussion and conclusions

Fishing with traps and bottom long lines for snappers, groupers, emperors and grunts in WPP 572 occurs on the Indian Ocean shelf along the south west coast of Sumatra and around the Mentawai Islands. Preferred trap and bottom long line fishing grounds have a relatively flat bottom profile at depths ranging from 50 to 150 meters. Drop line fishing for the same general species spectrum occurs around deep reefs on the shelf, and on the slopes dropping into the Indian Ocean, mainly at depths between 50 and 350 meters. Snappers, groupers, emperors and grunts in WPP 572 are also targeted with deep set bottom gillnets, but mostly by "mixed gear" fisheries, which operate traps, simultaneously with hook and line gear.

The deep water trap and hook and line fisheries for snappers, groupers and emperors are fairly clean fisheries when it comes to the species spectrum in the catch, even though they are much more species-rich then is sometimes assumed, also within the snapper category. There is some by-catch of small sharks, cobia, trevallies and other species (Table 5.7 and 5.8), which are not discarded but also sold, into separate supply lines. The catch of snappers, groupers and emperors usually goes to traders supplying middle and higher end local and export markets for those specific species groups.

Drop line fisheries are characterized by a very low impact on habitat at the fishing grounds, whereas some more (but still limited) impact from entanglement can be expected from traps and bottom long lines. No major impact is evident from either one of the two demersal hook and line fisheries, certainly nothing near what is caused for example by destructive dragging gear. However, due to limited available habitat (fishing grounds) and predictable locations of fish concentrations, combined with a very high fishing effort on the best known fishing grounds, as well as the targeting of juveniles, there is a very high potential for overfishing in the demersal fisheries for snappers groupers and emperors.

Risks of overfishing is high for all the larger snappers which are commonly targeted in WPP 572 (Table 4.1 and Table 4.2), and SPR is dangerously low (Table 5.1) especially for those species which complete their life cycle in the habitats covered by the fishing grounds and which at the same time are easily caught with drop line and bottom long line gears. Snapper feeding aggregations are at predictable and well known locations and the snappers are therefore among the most vulnerable species in these fisheries. Fishing mortality (from deep slope hook and line fisheries combined with trap and gillnet fisheries) for all major target snapper species seems to be unacceptably high while the catches of these species include large percentages of relatively small and immature specimen. For many species of snappers, sizes are consistently targeted and landed well below the size where these fish reach maturity. Large specimen of the major target species are already becoming extremely rare on the main fishing grounds.

Fishing effort and fishing mortality have been far too high in recent years in WPP 572 and the situation is currently not improving. Time trends for the top 10 snapper species (ranked by abundance) show continued decline of the stocks, judging from trends in size based indicators (Table 4.3). Those trends in length based indicators can also be compared with trends in CpUE by gear types and boat size category (Tables 5.2 to 5.6), although fishing at aggregation sites (including bottom FADs) may be masking the direct effect on CpUE. We do see that for many fleet segments the CpUE is lower in WPP 572 than in some of the Eastern fisheries management areas, which may be part of the reason that many long line vessels from Sumatra fish all the way in the East of the country.

Overall we are currently looking mainly at a high risk of overfishing for all major snapper species in WPP 572, combined with a worrisome trend of deterioration in these snapper stocks, based on the size based stock assessments from the bottom long line fisheries. Interestingly though, the groupers seem to be less vulnerable to the deep slope hook and line fisheries than the snappers are. Impact by the deep slope drop line and long line fisheries on grouper populations is limited compared to the snappers. This may be because most groupers are staying closer to high rugosity bottom habitat, which is avoided by some vessels due to risk of entanglement, while drop line fishers are targeting schooling snappers that are hovering higher in the water column, above the grouper habitat.

Fishing mortality (from deep demersal fisheries) in large mature groupers seems to be considerably lower than what we see for the snappers. Groupers generally mature as females at a size relative to their maximum size which is lower than for snappers. This strategy enables them to reproduce before they are being caught, although fecundity is still relatively low at sizes below the optimum length. Fecundity for the population as a whole peaks at the optimum size for each species, and this is also the size around which sex change from females to males happens in groupers. Separate analysis of all grouper data shows that most groupers have already reached or passed their optimum size (and the size where sex change takes place) when they are caught by the deep slope hook and line fisheries.

For those grouper species which spend all or most of their life cycle in deep water habitats, the relatively low vulnerability to the deep slope hook and line fisheries is very good news. For other grouper species which spend major parts of their life cycle in shallower habitats, like coral reefs or mangroves or estuaries for example, the reality is that their populations in general are in extremely bad shape due to excessive fishing pressure by small scale fisheries in those shallower habitats. This situation is also evident for a few snapper species such as for example the mangrove jack.

Overall there is a clear scope for some straightforward fisheries improvements supported by relatively uncomplicated fisheries management policies and regulations. Our first recommendation for industry-led fisheries improvements is for traders to adjust trading limits (incentives to fishers) species by species (which they are basically doing already) to the length at maturity for each species. For a number of important species the trade limits need adjustments upwards, with government support through regulations on minimum allowable sizes. Many of the deep water snappers are traded at sizes that are too small, and this impairs sustainability. The impact is clearly visible already in landed catches.

Adjustment upwards of trading limits towards the size at first maturity would be a straightforward improvement in these fisheries. By refusing undersized fish in high value supply lines, the market can provide incentives for captains of fishing boats to target larger specimen. The captains can certainly do this by using their day to day experiences, selecting locations, fishing depths, habitat types, hook sizes, etc. Literature data shows habitat separation between size groups in many species, as well as size selectivity of specific hook sizes. Captains know about this from experience.

Besides size selectivity, fishing effort is a very important factor in resulting overall catch and size frequency of the catch. All major target snappers show a rapid decline in numbers above the size where the species becomes most vulnerable to the fisheries. This

rapid decline in numbers, as visible in the LFD graphs, indicates a high fishing mortality for the vulnerable size classes. Fishing effort is probably too high to be sustainable and many species seem to be at risk in the deep drop and long line fisheries, judging from a number of indicators as presented in this report. At present these fisheries show clear signs of over-exploitation in WPP 572.

One urgently needed fisheries management intervention is to cap fishing effort (number of boats) at current level and to start looking at incentives for effort reductions. A reduction of effort will need to be supported and implemented by government to ensure an even playing field among fishing companies. An improved licensing system and an effort control system based on the Indonesia's mandatory Vessel Monitoring System, using more accurate data on Gross Tonnage for all fishing boats, could be used to better manage fishing effort. Continuous monitoring of trends in the various presented indicators will show in which direction these fisheries are heading and what the effects are of any fisheries management measures in future years.

Government policies and regulations are needed and can be formulated to support fishers and traders with the implementation of improvements across the sector. Our recommendations for supporting government policies in relation to the snapper fisheries include:

- Use scientific (Latin) fish names in fisheries management and in trade.
- Incorporate length-based assessments in management of specific fisheries.
- Develop species-specific length based regulations for these fisheries.
- Implement a controlled access management system for regulation of fishing effort on specific fishing grounds.
- Increase public awareness on unknown species and preferred size classes by species.
- Incorporate traceability systems in fleet management by fisheries and by fishing ground.

Recommendations for specific regulations may include:

- Make mandatory correct display of scientific name (correct labeling) of all traded fish (besides market name).
- Adopt legal minimum sizes for specific or even all traded species, at the length at maturity for each species.
- Make mandatory for each fishing vessel of all sizes to carry a simple GPS tracking device that needs to be functioning at all times. Indonesia already has a mandatory Vessel Monitoring System for vessels larger than 30 GT, so Indonesia could consider expanding this requirement to fishing vessels of smaller sizes.
- Cap fishing effort in the snapper fisheries at the current level and explore options to reduce effort to more sustainable levels.

Table 5.1: SPR values over the period 2016 to 2024 for the top 20 most abundant species in CODRS samples in WPP 572, based on total catch LFD analysis, for all gear types combined and adjusted for relative effort by gear type.

| Rank | Species | 2016 | 2017 | 2018 | 2019 | 2020 | 2021 | 2022 | 2023 | 2024 |
|------|------------------------------|------|------|------|------|------|------|------|------|------|
| 1 | Pristipomoides sieboldii | NA | NA | NA | 0 | 0 | NA | NA | NA | NA |
| 2 | Pristipomoides filamentosus | NA | NA | NA | 0 | 0 | NA | NA | NA | NA |
| 3 | Pristipomoides typus | NA | NA | NA | 2 | 2 | NA | NA | NA | NA |
| 4 | Aphareus rutilans | NA | NA | NA | 0 | 1 | NA | NA | NA | NA |
| 5 | Aprion virescens | NA | NA | NA | 0 | 8 | NA | NA | NA | NA |
| 6 | Epinephelus areolatus | NA | NA | NA | 18 | 35 | NA | NA | NA | NA |
| 7 | Lethrinus olivaceus | NA | NA | NA | 52 | 34 | NA | NA | NA | NA |
| 8 | Lutjanus timorensis | NA | NA | NA | 2 | 6 | NA | NA | NA | NA |
| 9 | Lutjanus gibbus | NA | NA | NA | 0 | 0 | NA | NA | NA | NA |
| 10 | Pristipomoides multidens | NA | NA | NA | 3 | 3 | NA | NA | NA | NA |
| 11 | Elagatis bipinnulata | NA | NA | NA | 1 | 8 | NA | NA | NA | NA |
| 12 | Etelis radiosus | NA | NA | NA | 1 | 0 | NA | NA | NA | NA |
| 13 | Variola albimarginata | NA | NA | NA | 100 | 100 | NA | NA | NA | NA |
| 14 | Lutjanus boutton | NA | NA | NA | 3 | 3 | NA | NA | NA | NA |
| 15 | Pinjalo lewisi | NA | NA | NA | 1 | 3 | NA | NA | NA | NA |
| 16 | Sphyraena forsteri | NA | NA | NA | 17 | 28 | NA | NA | NA | NA |
| 17 | Carangoides coeruleopinnatus | NA | NA | NA | 0 | 0 | NA | NA | NA | NA |
| 18 | Cephalopholis sonnerati | NA | NA | NA | 57 | 49 | NA | NA | NA | NA |
| 19 | Paracaesio xanthura | NA | NA | NA | 0 | 1 | NA | NA | NA | NA |
| 20 | Lethrinus rubrioperculatus | NA | NA | NA | 36 | 79 | NA | NA | NA | NA |

Table 5.2: CpUE (kg/GT/day) trends by fleet segment for Aprion virescens in WPP 572

| CpUE | 2016 | 2017 | 2018 | 2019 | 2020 | 2021 | 2022 | 2023 | 2024 |
|-----------------|------|------|------|------|------|------|------|------|------|
| Nano Dropline | NA | NA | NA | 1.2 | 0.4 | NA | NA | NA | NA |
| Nano Longline | NA | NA | NA | 2.5 | 0.8 | NA | NA | NA | NA |
| Small Dropline | NA | NA | NA | 0.5 | 0.8 | NA | NA | NA | NA |
| Small Longline | NA | NA | NA | 1.5 | 1.5 | NA | NA | NA | NA |
| Medium Dropline | NA | NA | NA | 0.4 | 0.4 | NA | NA | NA | NA |
| Medium Longline | NA | NA | NA | 0.6 | 1.0 | NA | NA | NA | NA |
| Large Dropline | NA | NA | NA | 1.4 | 0.7 | NA | NA | NA | NA |
| Large Longline | NA |

Table 5.3: CpUE (kg/GT/day) trends by fleet segment for Pristipomoides filamentosus in WPP 572

| CpUE | 2016 | 2017 | 2018 | 2019 | 2020 | 2021 | 2022 | 2023 | 2024 |
|-----------------|------|------|------|------|------|------|------|------|------|
| Nano Dropline | NA | NA | NA | 0.8 | 7.6 | NA | NA | NA | NA |
| Nano Longline | NA | NA | NA | NA | 0.1 | NA | NA | NA | NA |
| Small Dropline | NA | NA | NA | 0.0 | 3.8 | NA | NA | NA | NA |
| Small Longline | NA | NA | NA | 0.1 | 0.0 | NA | NA | NA | NA |
| Medium Dropline | NA | NA | NA | 0.0 | 2.1 | NA | NA | NA | NA |
| Medium Longline | NA | NA | NA | 0.0 | 0.0 | NA | NA | NA | NA |
| Large Dropline | NA | NA | NA | 0.4 | 3.5 | NA | NA | NA | NA |
| Large Longline | NA |

Table 5.4: CpUE (kg/GT/day) trends by fleet segment for Aphareus rutilans in WPP 572

| CpUE | 2016 | 2017 | 2018 | 2019 | 2020 | 2021 | 2022 | 2023 | 2024 |
|-----------------|------|------|------|------|------|------|------|------|------|
| Nano Dropline | NA | NA | NA | 2.5 | 4.3 | NA | NA | NA | NA |
| Nano Longline | NA | NA | NA | 0.9 | 0.8 | NA | NA | NA | NA |
| Small Dropline | NA | NA | NA | 1.1 | 2.1 | NA | NA | NA | NA |
| Small Longline | NA | NA | NA | 0.2 | 0.4 | NA | NA | NA | NA |
| Medium Dropline | NA | NA | NA | 0.0 | 1.7 | NA | NA | NA | NA |
| Medium Longline | NA | NA | NA | 0.0 | 0.8 | NA | NA | NA | NA |
| Large Dropline | NA | NA | NA | 1.1 | 2.1 | NA | NA | NA | NA |
| Large Longline | NA |

Table 5.5: CpUE (kg/GT/day) trends by fleet segment for Pristipomoides sieboldii in WPP 572

| CpUE | 2016 | 2017 | 2018 | 2019 | 2020 | 2021 | 2022 | 2023 | 2024 |
|-----------------|------|------|------|------|------|------|------|------|------|
| Nano Dropline | NA | NA | NA | 2.7 | 5.0 | NA | NA | NA | NA |
| Nano Longline | NA | NA | NA | 0.1 | 0.0 | NA | NA | NA | NA |
| Small Dropline | NA | NA | NA | 0.8 | 1.8 | NA | NA | NA | NA |
| Small Longline | NA | NA | NA | 0.0 | 0.1 | NA | NA | NA | NA |
| Medium Dropline | NA | NA | NA | 0.0 | 1.5 | NA | NA | NA | NA |
| Medium Longline | NA | NA | NA | NA | 0.0 | NA | NA | NA | NA |
| Large Dropline | NA | NA | NA | 0.6 | 1.8 | NA | NA | NA | NA |
| Large Longline | NA |

Table 5.6: CpUE (kg/GT/day) trends by fleet segment for all species in WPP 572

| CpUE | 2016 | 2017 | 2018 | 2019 | 2020 | 2021 | 2022 | 2023 | 2024 |
|-----------------|------|------|------|------|------|------|------|------|------|
| Nano Dropline | NA | NA | NA | 18.4 | 27.5 | NA | NA | NA | NA |
| Nano Longline | NA | NA | NA | 17.4 | 36.0 | NA | NA | NA | NA |
| Small Dropline | NA | NA | NA | 9.1 | 17.4 | NA | NA | NA | NA |
| Small Longline | NA | NA | NA | 10.9 | 10.2 | NA | NA | NA | NA |
| Medium Dropline | NA | NA | NA | 2.7 | 9.4 | NA | NA | NA | NA |
| Medium Longline | NA | NA | NA | 4.2 | 7.8 | NA | NA | NA | NA |
| Large Dropline | NA | NA | NA | 10.5 | 17.8 | NA | NA | NA | NA |
| Large Longline | NA |

Table 5.7: Sample sizes over the period 2016 to 2024 for the others species in WPP 572 Dropline

| Family Name | 2016 | 2017 | 2018 | 2019 | 2020 | 2021 | 2022 | 2023 | 2024 | Total | %Catch |
|----------------|------|------|------|------|------|------|------|------|------|-------|--------|
| Acanthuridae | 0 | 0 | 0 | 10 | 61 | 0 | 0 | 0 | 0 | 71 | 0.046 |
| Ariidae | 0 | 0 | 0 | 6 | 1 | 0 | 0 | 0 | 0 | 7 | 0.005 |
| Ariommatidae | 0 | 0 | 0 | 0 | 4 | 0 | 0 | 0 | 0 | 4 | 0.003 |
| Balistidae | 0 | 0 | 0 | 68 | 139 | 0 | 0 | 0 | 0 | 207 | 0.135 |
| Belonidae | 0 | 0 | 0 | 0 | 7 | 0 | 0 | 0 | 0 | 7 | 0.005 |
| Bramidae | 0 | 0 | 0 | 0 | 1 | 0 | 0 | 0 | 0 | 1 | 0.001 |
| Caesionidae | 0 | 0 | 0 | 9 | 18 | 0 | 0 | 0 | 0 | 27 | 0.018 |
| Carangidae | 0 | 0 | 0 | 363 | 1598 | 0 | 0 | 0 | 0 | 1961 | 1.283 |
| Chaetodontidae | 0 | 0 | 0 | 0 | 1 | 0 | 0 | 0 | 0 | 1 | 0.001 |
| Clupeidae | 0 | 0 | 0 | 0 | 39 | 0 | 0 | 0 | 0 | 39 | 0.026 |
| Coryphaenidae | 0 | 0 | 0 | 20 | 67 | 0 | 0 | 0 | 0 | 87 | 0.057 |
| Dasyatidae | 0 | 0 | 0 | 0 | 0 | 0 | 0 | 0 | 0 | 0 | 0.000 |
| Ephippidae | 0 | 0 | 0 | 1 | 3 | 0 | 0 | 0 | 0 | 4 | 0.003 |
| Epinephelidae | 0 | 0 | 0 | 442 | 784 | 0 | 0 | 0 | 0 | 1226 | 0.802 |
| Fistulariidae | 0 | 0 | 0 | 0 | 0 | 0 | 0 | 0 | 0 | 0 | 0.000 |
| Gempylidae | 0 | 0 | 0 | 57 | 32 | 0 | 0 | 0 | 0 | 89 | 0.058 |
| Haemulidae | 0 | 0 | 0 | 0 | 1 | 0 | 0 | 0 | 0 | 1 | 0.001 |
| Holocentridae | 0 | 0 | 0 | 21 | 42 | 0 | 0 | 0 | 0 | 63 | 0.041 |
| Istiophoridae | 0 | 0 | 0 | 2 | 0 | 0 | 0 | 0 | 0 | 2 | 0.001 |
| Kyphosidae | 0 | 0 | 0 | 1 | 0 | 0 | 0 | 0 | 0 | 1 | 0.001 |
| Labridae | 0 | 0 | 0 | 1 | 2 | 0 | 0 | 0 | 0 | 3 | 0.002 |
| Lethrinidae | 0 | 0 | 0 | 548 | 750 | 0 | 0 | 0 | 0 | 1298 | 0.849 |
| Lobotidae | 0 | 0 | 0 | 25 | 35 | 0 | 0 | 0 | 0 | 60 | 0.039 |
| Lutjanidae | 0 | 0 | 0 | 350 | 560 | 0 | 0 | 0 | 0 | 910 | 0.595 |
| Malacanthidae | 0 | 0 | 0 | 0 | 3 | 0 | 0 | 0 | 0 | 3 | 0.002 |
| Monacanthidae | 0 | 0 | 0 | 1 | 0 | 0 | 0 | 0 | 0 | 1 | 0.001 |
| Mullidae | 0 | 0 | 0 | 26 | 38 | 0 | 0 | 0 | 0 | 64 | 0.042 |
| Muraenesocidae | 0 | 0 | 0 | 0 | 0 | 0 | 0 | 0 | 0 | 0 | 0.000 |
| Nemipteridae | 0 | 0 | 0 | 60 | 197 | 0 | 0 | 0 | 0 | 257 | 0.168 |
| Other | 0 | 0 | 0 | 44 | 102 | 0 | 0 | 0 | 0 | 146 | 0.095 |
| Priacanthidae | 0 | 0 | 0 | 253 | 982 | 0 | 0 | 0 | 0 | 1235 | 0.808 |
| Rays | 0 | 0 | 0 | 7 | 5 | 0 | 0 | 0 | 0 | 12 | 0.008 |
| Scaridae | 0 | 0 | 0 | 22 | 122 | 0 | 0 | 0 | 0 | 144 | 0.094 |
| Sciaenidae | 0 | 0 | 0 | 0 | 4 | 0 | 0 | 0 | 0 | 4 | 0.003 |
| Scombridae | 0 | 0 | 0 | 233 | 803 | 0 | 0 | 0 | 0 | 1036 | 0.678 |
| Scorpaenidae | 0 | 0 | 0 | 6 | 0 | 0 | 0 | 0 | 0 | 6 | 0.004 |
| Serranidae | 0 | 0 | 0 | 1 | 0 | 0 | 0 | 0 | 0 | 1 | 0.001 |
| Sharks | 0 | 0 | 0 | 60 | 55 | 0 | 0 | 0 | 0 | 115 | 0.075 |
| Siganidae | 0 | 0 | 0 | 0 | 0 | 0 | 0 | 0 | 0 | 0 | 0.000 |
| Sparidae | 0 | 0 | 0 | 0 | 6 | 0 | 0 | 0 | 0 | 6 | 0.004 |
| Sphyraenidae | 0 | 0 | 0 | 21 | 18 | 0 | 0 | 0 | 0 | 39 | 0.026 |
| Tetraodontidae | 0 | 0 | 0 | 0 | 0 | 0 | 0 | 0 | 0 | 0 | 0.000 |
| Trichiuridae | 0 | 0 | 0 | 0 | 2 | 0 | 0 | 0 | 0 | 2 | 0.001 |
| Xiphiidae | 0 | 0 | 0 | 1 | 2 | 0 | 0 | 0 | 0 | 3 | 0.002 |
| Total | 0 | 0 | 0 | 2659 | 6484 | 0 | 0 | 0 | 0 | 9143 | 5.980 |

Table 5.8: Sample sizes over the period 2016 to 2024 for the others species in WPP 572 Longline

| Family Name | 2016 | 2017 | 2018 | 2019 | 2020 | 2021 | 2022 | 2023 | 2024 | Total | %Catch |
|----------------|------|------|------|------|------|------|------|------|------|-------|--------|
| Acanthuridae | 0 | 0 | 0 | 2 | 16 | 0 | 0 | 0 | 0 | 18 | 0.012 |
| Ariidae | 0 | 0 | 0 | 17 | 3 | 0 | 0 | 0 | 0 | 20 | 0.013 |
| Ariommatidae | 0 | 0 | 0 | 0 | 0 | 0 | 0 | 0 | 0 | 0 | 0.000 |
| Balistidae | 0 | 0 | 0 | 21 | 27 | 0 | 0 | 0 | 0 | 48 | 0.031 |
| Belonidae | 0 | 0 | 0 | 1 | 1 | 0 | 0 | 0 | 0 | 2 | 0.001 |
| Bramidae | 0 | 0 | 0 | 0 | 1 | 0 | 0 | 0 | 0 | 1 | 0.001 |
| Caesionidae | 0 | 0 | 0 | 0 | 31 | 0 | 0 | 0 | 0 | 31 | 0.020 |
| Carangidae | 0 | 0 | 0 | 76 | 500 | 0 | 0 | 0 | 0 | 576 | 0.377 |
| Chaetodontidae | 0 | 0 | 0 | 0 | 0 | 0 | 0 | 0 | 0 | 0 | 0.000 |
| Clupeidae | 0 | 0 | 0 | 0 | 0 | 0 | 0 | 0 | 0 | 0 | 0.000 |
| Coryphaenidae | 0 | 0 | 0 | 22 | 20 | 0 | 0 | 0 | 0 | 42 | 0.027 |
| Dasyatidae | 0 | 0 | 0 | 0 | 0 | 0 | 0 | 0 | 0 | 0 | 0.000 |
| Ephippidae | 0 | 0 | 0 | 1 | 7 | 0 | 0 | 0 | 0 | 8 | 0.005 |
| Epinephelidae | 0 | 0 | 0 | 204 | 583 | 0 | 0 | 0 | 0 | 787 | 0.515 |
| Fistulariidae | 0 | 0 | 0 | 0 | 0 | 0 | 0 | 0 | 0 | 0 | 0.000 |
| Gempylidae | 0 | 0 | 0 | 0 | 0 | 0 | 0 | 0 | 0 | 0 | 0.000 |
| Haemulidae | 0 | 0 | 0 | 0 | 0 | 0 | 0 | 0 | 0 | 0 | 0.000 |
| Holocentridae | 0 | 0 | 0 | 1 | 6 | 0 | 0 | 0 | 0 | 7 | 0.005 |
| Istiophoridae | 0 | 0 | 0 | 0 | 0 | 0 | 0 | 0 | 0 | 0 | 0.000 |
| Kyphosidae | 0 | 0 | 0 | 0 | 0 | 0 | 0 | 0 | 0 | 0 | 0.000 |
| Labridae | 0 | 0 | 0 | 0 | 0 | 0 | 0 | 0 | 0 | 0 | 0.000 |
| Lethrinidae | 0 | 0 | 0 | 322 | 1713 | 0 | 0 | 0 | 0 | 2035 | 1.331 |
| Lobotidae | 0 | 0 | 0 | 11 | 2 | 0 | 0 | 0 | 0 | 13 | 0.009 |
| Lutjanidae | 0 | 0 | 0 | 41 | 100 | 0 | 0 | 0 | 0 | 141 | 0.092 |
| Malacanthidae | 0 | 0 | 0 | 2 | 154 | 0 | 0 | 0 | 0 | 156 | 0.102 |
| Monacanthidae | 0 | 0 | 0 | 0 | 0 | 0 | 0 | 0 | 0 | 0 | 0.000 |
| Mullidae | 0 | 0 | 0 | 2 | 10 | 0 | 0 | 0 | 0 | 12 | 0.008 |
| Muraenesocidae | 0 | 0 | 0 | 0 | 0 | 0 | 0 | 0 | 0 | 0 | 0.000 |
| Nemipteridae | 0 | 0 | 0 | 5 | 119 | 0 | 0 | 0 | 0 | 124 | 0.081 |
| Other | 0 | 0 | 0 | 11 | 35 | 0 | 0 | 0 | 0 | 46 | 0.030 |
| Priacanthidae | 0 | 0 | 0 | 198 | 174 | 0 | 0 | 0 | 0 | 372 | 0.243 |
| Rays | 0 | 0 | 0 | 15 | 16 | 0 | 0 | 0 | 0 | 31 | 0.020 |
| Scaridae | 0 | 0 | 0 | 19 | 31 | 0 | 0 | 0 | 0 | 50 | 0.033 |
| Sciaenidae | 0 | 0 | 0 | 1 | 13 | 0 | 0 | 0 | 0 | 14 | 0.009 |
| Scombridae | 0 | 0 | 0 | 27 | 54 | 0 | 0 | 0 | 0 | 81 | 0.053 |
| Scorpaenidae | 0 | 0 | 0 | 1 | 0 | 0 | 0 | 0 | 0 | 1 | 0.001 |
| Serranidae | 0 | 0 | 0 | 0 | 0 | 0 | 0 | 0 | 0 | 0 | 0.000 |
| Sharks | 0 | 0 | 0 | 26 | 83 | 0 | 0 | 0 | 0 | 109 | 0.071 |
| Siganidae | 0 | 0 | 0 | 2 | 0 | 0 | 0 | 0 | 0 | 2 | 0.001 |
| Sparidae | 0 | 0 | 0 | 0 | 0 | 0 | 0 | 0 | 0 | 0 | 0.000 |
| Sphyraenidae | 0 | 0 | 0 | 2 | 0 | 0 | 0 | 0 | 0 | 2 | 0.001 |
| Tetraodontidae | 0 | 0 | 0 | 0 | 0 | 0 | 0 | 0 | 0 | 0 | 0.000 |
| Trichiuridae | 0 | 0 | 0 | 0 | 27 | 0 | 0 | 0 | 0 | 27 | 0.018 |
| Xiphiidae | 0 | 0 | 0 | 0 | 0 | 0 | 0 | 0 | 0 | 0 | 0.000 |
| Total | 0 | 0 | 0 | 1030 | 3726 | 0 | 0 | 0 | 0 | 4756 | 3.111 |

6 References

Australian Surveying & Land Information Group (AUSLIG), 1996. Commonwealth Department of Industry Science and Resources. MAP 96/523.21.1.

Ehrhardt, N.M. and Ault, J.S. 1992. Analysis of two length-based mortality models applied to bounded catch length frequencies. Trans. Am. Fish. Soc. 121:115-122.

Froese, R. 2004. Keep it simple: three indicators to deal with overfishing. Fish and Fisheries 5: 86-91.

Froese, R. and Binohlan C. 2000. Empirical relationships to estimate asymptotic length, length at first maturity and length at maximum yield per recruit in fishes, with a simple method to evaluate length frequency data. J. Fish Biol. 56:758-773.

Froese, R. and D. Pauly, (eds.) 2000. FishBase 2000: concepts, design and data sources. ICLARM, Los Baños, Laguna, Philippines. 344 p.

Froese, R., Winker, H., Gascuel, D., Sumaila, U.R. and Pauly, D. 2016. Minimizing the impact of ?shing. Fish and Fisheries DOI: 10.1111/faf.12146.

Fujita, R., Karr, K., Apel, A. and Mateo, I. 2012. Guide to the use of Froese sustainability indicators to assess and manage data-limited fish stocks. Oceans Program, Environmental Defense Fund, Research and Development Team.

Martinez-Andrade F., 2003. A comparison of life histories and ecological aspects among snappers (Pisces: lutjanidae). Dissertation http://etd.lsu.edu/docs/available/etd-1113103-230518/unrestricted/Martinez-Andrade dis.pdf

Meester G.A., Ault J.S., Smith S.G., Mehrotra A. 2001. An integrated simulation modeling and operations research approach to spatial management decision making. Sarsia 86:543-558.

Prescott, V., 2000. East Timor's Potential Maritime Boundaries. East Timor and its Maritime Dimensions: Legal and Policy Implications for Australia, Australian Institute of International Affairs, Canberra.

Quinn, T.J. and Deriso R.B. 1999. Quantitative Fish Dynamics. New York: Oxford University Press.

Vasilakopoulos, P., O'Neill, F. G. and Marshall, C. T. 2011. Misspent youth: does catching immature fish affect fisheries sustainability? - ICES Journal of Marine Science, 68: 1525-1534.

Wallace, R.K. and Fletcher, K.M. 2001. Understanding Fisheries Management: A Manual for understanding the Federal Fisheries Management Process, Including Analysis of the 1996 Sustainable Fisheries Act. Second Edition. Auburn University and the University of Mississippi. 62 pp.

Zhang, C.I., Kim, S., Gunderson, D., Marasco, R., Lee, J.B., Park, H.W. and Lee, J.H. 2009. An ecosystem-based fisheries assessment approach for Korean fisheries. Fisheries Research 100: 26-41.