

CENTER FOR CONSERVATION INITIATIVES ANNUAL RESEARCH & MONITORING REPORT

2023

A COMPILATION OF RESEARCH AND MONITORING CONDUCTED BY AGENCY, ACADEMIC,
AND OTHER INVESTIGATORS IN COORDINATION WITH
THE NATURE CONSERVANCY'S
CENTER FOR CONSERVATION INITIATIVES
IN 2022





TABLE OF CONTENTS

INTRODUCTION	1
THE NATURE CONSERVANCY	1
CENTER FOR CONSERVATION INITIATIVES (CCI)	1
RESEARCH PROJECTS INITIATED, CONTINUING, OR COMPLETED IN 2022	1
Apalachicola Bluffs and Ravines Preserve	
·	
Conservation of Magnolia ashei	
Crooked Creek Dam Removal Macroinvertebrate Monitoring	
Fighting extinction of <i>Torreya taxifolia</i> through collaborative partnerships	
Fungi in a warmer world	
Blowing Rocks Preserve	
Leatherback sea turtle tagging	
Calhoun Spigelia Preserve.	9
Status survey of gentian pinkroot (<i>Spigelia gentianoides</i>) and damage assessment following	0
Hurricane Michael; Jackson, Washington, and Calhoun Counties	
Disney Wilderness Preserve	
Combining NEON and remotely sensed habitats to determine climate impacts on community	
dynamics	
Development of Surface Biology Ground remote sensing applications	13
Insect services and disservices: Impacts of dung beetles and fire ants on central Florida	1.1
ranchlands	
	13
Potential mechanisms of population decline: Anuran responses to prescribed fire in central	1.0
Florida flatwood-marsh complexes Survivorship and productivity of Florida sandhill cranes on conservation lands and suburban a	
in central Florida	
Understanding the disease dynamics of an emergent protistan pathogen (<i>Dermomycoides</i> sp	
Florida's amphibians	•
Rock Hill Preserve	
Status survey of gentian pinkroot (<i>Spigelia gentianoides</i>) and damage assessment following	∠⊥
Hurricane Michael; Jackson, Washington, and Calhoun Counties	21
Saddle Blanket Scrub Preserve	
Ecology, habitat requirements and conservation of two ultra-rare Florida bees	
Tiger Creek Preserve	
Ecology, habitat requirements and conservation of two ultra-rare Florida bees	
Venus Flatwoods	
Assessment of molecular genetic diversity and population differentiation in longleaf pine	
, issessment of molecular genetic diversity and population differentiation in longical pilic	20
LONG-TERM MONITORING PROJECTS	27
Statewide	
Florida Automated Weather Network (FAWN) stations on TNC preserves	27

Disney V	Vilderness Preserve	32
Lo	ng-term isolated wetland monitoring on the Disney Wilderness Preserve	32
Na	tional Ecological Observatory Network (NEON)	35
US	GS seismic station at the Disney Wilderness Preserve	39
	ater quality monitoring on Reedy Creek and Lake Russell at the Disney Wilderness Preserve.	
Jeff Lew	is Wilderness Preserve and John S. Phipps Preserve	41
Sh	orebird and seabird monitoring	41
	Blanket Scrub Preserve and Tiger Creek Preserve	
Ce	ntral Florida Water Initiative (CFWI) long-term wetland monitoring	41
REPORTS A	AND PUBLICATIONS	44
Apalach	icola Bluffs and Ravines Preserve	44
Blowing	Rocks Preserve	51
_	Spigelia Preserve	
	Vilderness Preserve	
Flint Ro	ck Preserve	68
	is Wilderness Preserve	
	Pescatello Torchwood Hammock Preserve	
	Phipps Preserve	
	l Preserve	
	Blanket Scrub Preserve	
	eek Preserve	
•	latwoods Preserve	
LIST OF	Figures	
Figure 1.	The Nature Conservancy preserves open to research in Florida	2
Figure 2.	Map of gentian pinkroot plots at Calhoun	.11
Figure 3.	20-meter radius plot for gentian pinkroot, with 3 – 2.5meter subplots located at 0°, 120°, and 240° at Calhoun Spigelia	
Figure 4.	Movements from December 2019–December 2020 of an adult Florida sandhill crane radi	
J	tagged on Disney Wilderness Preserve, Florida	
Figure 5.	Movements from 2020-2021 of a juvenile Florida sandhill crane that hatched from a nest	
	Disney Wilderness Preserved but was captured and radio-tagged while with its parents in	ı a
	Poinciana, Florida suburban area in November 2020	.19
Figure 6.	Map of gentian pinkroot plots at Rock Hill	.23
Figure 7.	20-meter radius plot for pinkroot gentian, with 3 – 2.5meter subplots located at 0°, 120°, and 240° at Rock Hill	
Figure 8.	Location of the FAWN weather station at Apalachicola Bluffs and Ravines Preserve	.28
Figure 9.	Location of the FAWN weather station at Disney Wilderness Preserve	
Figure 10.	Location of the FAWN weather station at Tiger Creek Preserve	
Figure 11.	Proposed location of the FAWN weather station at Blowing Rocks Preserve	
Figure 12.	SFWMD and STOPR well and SFWMD weather station locations at Disney Wilderness Preserve	
Figure 13.	NEON tower and monitoring plot locations at Disney Wilderness Preserve	

Figure 14.	Location of the USGS seismic station at Disney Wilderness Preserve	39
•	Location of RCID water quality monitoring at Disney Wilderness Preserve	
•	Location of CWFI monitoring wells at Saddle Blanket Scrub Preserve	
Figure 17.	Location of CFWI monitoring wells and vegetation transects at Tiger Creek Preserve	43

INTRODUCTION

THE NATURE CONSERVANCY

Founded in the District of Columbia in 1951, The Nature Conservancy (TNC) currently impacts conservation in 79 countries, including all 50 states of the US. We have over one million members and have protected more than 125,000,000 acres of land and thousands of miles of rivers worldwide. TNC also operates more than 100 marine conservation projects globally. Our work focuses on the global priorities of Lands, Water, Climate, Oceans, and Cities. The Nature Conservancy's mission is to conserve the lands and waters on which all life depends.

CENTER FOR CONSERVATION INITIATIVES (CCI)

The Florida Chapter of The Nature Conservancy has established the Center for Conservation Initiatives (CCI) to address the state's environmental issues through four initiatives:

- Public Outreach Connecting People & Nature
- Conservation Education & Training Our Future Conservationists
- Science & Strategies An Environment for Discovery & Solutions
- Natural Resource Stewardship Advancing Natural Resource Management

Vision: The Center for Conservation Initiatives' vision is for the conservation of nature to be a fundamental and integral value of our community that is informed and underpinned by science and research.

Mission: The Center for Conservation Initiatives' mission is to advance conservation knowledge and action and inspire the next generation of conservation leaders.

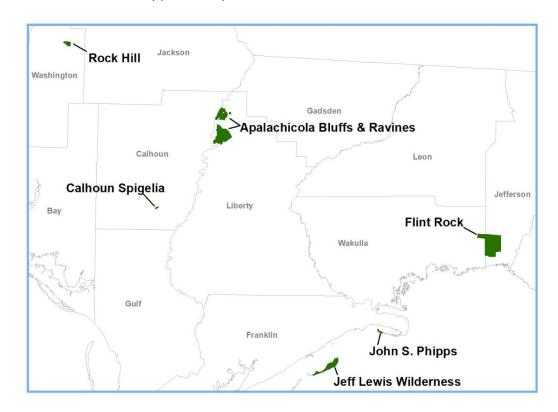
Four of the Chapter's preserves serve as CCI campuses, where most of the Center's on the ground programs, events, and strategies occur. Based on site location, history, and conservation strengths, each campus preserve has a unique conservation focal theme that is emphasized through the four CCI initiatives.

Campus Preserve Focal Themes

- Apalachicola Bluffs & Ravines Preserve: Working Forests
- Disney Wilderness Preserve: Connected Land, Water, and Communities
- Tiger Creek Preserve: Florida's Rare & Ancient Wilderness
- Blowing Rocks Preserve: Marine and Coastal Environment

Research is a critical component of the CCI Science & Strategy Focal Initiative. The goal of this initiative is to serve as a networked, site-based science and strategy platform for TNC and partners to investigate critical conservation questions, demonstrate strategies, and communicate with specific audiences. To achieve this goal, we are working to establish the CCI campuses as notable regional and national research sites by expanding research activity across the campus preserves. To provide access to additional species, ecological, hydrological, and geological research opportunities throughout the state, seven other Conservancy preserves are also open to researchers (Figure 1).

Figure 1. The Nature Conservancy preserves open to research in Florida.





The Conservancy's Florida Chapter has encouraged research and monitoring on its lands by academic, agency, and other investigators for over 30 years. Through 2007, research projects were documented in annual reports. In 2018, near the beginning of the CCI concept development, we identified research tracking and reporting as critical for establishment of the campuses as research hubs. Therefore, in 2021 we began compiling information and updates on the research and monitoring conducted by our conservation and science partners. The first report documented all active or completed projects on our preserve in 2018-2020. The second annual report documented the research and monitoring initiated, continuing, or completed during January through December 2021. This third annual report documents the projects that were initiated, continuing, or completed during January through December 2022.

We have divided this report into three sections. The first section contains brief descriptions of research projects, organized by preserve and then alphabetically by project title. These include 24 total projects, of which 22 are ongoing and 2 have been completed. The researchers are from 5 universities and colleges; 6 federal, state, and local agencies; and 5 other science or conservation organizations.

The second section has descriptions of seven active or planned long-term monitoring projects across six preserves. These are organized by preserve and then by project title. Online links to data are provided where available.

The third section contains a list of all reports and publications generated from research and monitoring on TNC lands in Florida by academic, agency, and other investigators as well as by Conservancy staff since 1982. The list of 483 reports and publications is organized by preserve, then chronologically from most recent to oldest, and then alphabetically by author. Copies of or web links to the reports and publications are available from the Chapter's Florida Research Reports and Published Works online map at https://tnc.maps.arcgis.com/apps/webappviewer/index.html?id=7e275e0557664ae19894978ebaade8af.

RESEARCH PROJECTS INITIATED, CONTINUING, OR COMPLETED IN 2022

Apalachicola Bluffs and Ravines Preserve

Conservation of Magnolia ashei

USDA Agricultural Research Service, Beltsville, MD.

Duration: 2022

Objectives: To include *Magnolia ashei* from Apalachicola Bluffs and Ravines (ABRP) in the Woody Landscape Plant Germplasm Repository (WLPGR) at the US National Arboretum in Washington, DC. The WLPGR is the USDA National Plant Germplasm System repository for the conservation of temperate woody plants. These efforts at ABRP were part of a larger effort to visit other known *M. ashei* populations in Florida to inventory, map, and collect seed for ex situ conservation efforts.

Methods: The researchers planned to collect a small sample of seeds (<200 total) from ABRP. These seeds would then be propagated at the Beltsville USDA Agricultural Research Service and the resulting seedlings maintained as living plants in perpetuity as part of the US National Arboretum living collections.

Progress/Results: COMPLETED. USDA staff visited ABRP on July 30, 2022 to assess *M. ashei* at the preserve. They found traversing the preserve extremely difficult because of downed trees, vines, and thick undergrowth resulting from Hurricane Michael. There was minimal seed set among these individuals, and most of the seeds had been shed prior to the site visit. Therefore, no seeds were collected. The researchers mapped a total of 12 individuals; their GPS locations are listed in Table 1.

From Rounsaville 2023: "These 12 points represent every plant we were able to locate, but the density of undergrowth made some areas impenetrable, so it is possible there are more trees at this site. On a more positive note, we did see stems that were ~1m tall that appeared to be seedlings which have recruited post-Hurricane. Across other *M. ashei* sites in Florida, those damaged by Hurricane Michael or had otherwise experienced disturbance from fire or canopy openings displayed a positive correlation with overall fecundity, growth, and recruitment. Undisturbed forests had little-to-no seed production or seedling recruitment. In summary, light gaps in the canopy appear to be extremely important for this species. Similarly, mature trees that are destroyed by fire or toppled in storms are adept at re-sprouting and growing vigorously. This was the case at the nearby Torreya State Park, where resprouted *M. ashei* were abundant in fully exposed conditions. [At Torrey] stems that suckered from ground level had produced huge quantities of fruit/seeds on 1-2m sprouts. At ABRP there were a few large *M*.

ashei that had been pushed over by fallen hardwoods and those trees have begun to sprout from the base or horizontal sections of the living trunk."

The researchers plan to submit a request to visit the site again in 5-10 years to collect updated demographic data on the *M. ashei* population.

Table 1. Locations of *Magnolia ashei* individuals at Apalachicola Bluffs and Ravines found by USDA staff on July 30, 2022.

Site	Latitude DD	Longitude DD	Altitude (m)
TNC-ABRP	30.54151597	-84.95426937	52.548
TNC-ABRP	30.54132486	-84.95429171	52.987
TNC-ABRP	30.54095633	-84.95464477	53.447
TNC-ABRP	30.54144779	-84.95422779	53.678
TNC-ABRP	30.54092295	-84.95464612	54.148
TNC-ABRP	30.54138893	-84.95422531	55.665
TNC-ABRP	30.54143638	-84.95415019	55.912
TNC-ABRP	30.54139691	-84.95414529	56.976
TNC-ABRP	30.54183449	-84.953945	57.531
TNC-ABRP	30.54172051	-84.95399573	57.906
TNC-ABRP	30.54124701	-84.95414675	58.12
TNC-ABRP	30.54199908	-84.95361217	59.641

Crooked Creek Dam Removal Macroinvertebrate Monitoring

Florida Department of Environmental Protection, Tallahassee, FL.

Duration: 2022-2027

Objectives: Project Objective(s): To monitor changes in macroinvertebrate fauna and water chemistry before and after a dam removal from Crooked Creek in Gadsen County, FL. Comparisons will be made among nearby streams and downstream sites with historical data. In 2012-2013, proposed study sites were sampled as part of a FAMU Master's Thesis that studied effects of the dam removal of Kelley Branch in 2007. Additionally, Crooked Creek at CR270 has been routinely sampled as a reference site since 2014.

The five study areas are (1) Crooked Creek at CR270 (existing Stream Condition Index reference site, approximately 2.5 miles below dam), (2) Crooked Creek just below the dam, (3) Kelley Branch at ABRP, (4) Little Sweetwater Creek at ABRP, and (5) Crooked Creek in a restored stream channel in Gadsden and Liberty Counties, FL. Little Sweetwater Creek will serve as a control stream. Kelley Branch, which had a dam removed in 2007, will be sampled to compare steep head streams after dam removal in the long term.

Methods: FDEP staff will collect and analyze water chemistry and macroinvertebrates at each site over a 5-year period. In addition, field bioassessment methods (Habitat Assessment, Linear Vegetation Survey, and Rapid Periphyton Survey) will be conducted for each sampling event. The resulting data from this project may be used to improve the Stream Condition Index Stressor ID process as well as inform management decisions.

Progress/Results: ONGOING. Data collection began in late 2022/early 2023.

Fighting extinction of *Torreya taxifolia* through collaborative partnerships

Atlanta Botanical Garden, Atlanta, GA.

Duration: 2021-2023

Objectives: To conduct a post-Hurricane Michael survey, collect cuttings for propagation, and conduct a genetic analysis of the *Torreya taxifolia* population at Apalachicola Bluffs and Ravines Preserve (ABRP). The Atlanta Botanical Garden (ABG) has funding to address several Priority #1 Recovery Actions in the US Fish & Wildlife Service's Implementation Progress Report for the endangered *T. taxifolia*. The work at ABRP is part of a larger ABG project that includes the only two other protected *T. taxifolia* sites: Angus Gholson Nature Park and Torreya State Park.

Methods:

<u>Post-Hurricane Michael survey</u>: To assess the biological damage to the Apalachicola Bluffs and Ravines Preserve resulting from Hurricane Michael in 2018, Garden staff and partners will survey and assess the condition of known trees. This updated information will allow ABG to provide federal and state partners a post-Hurricane Michael population assessment to be used in the management of all biological preserves.

Collection of cuttings: ABG will collect cuttings from healthy individuals not currently represented in the ABG Safeguarding Collection. Individuals selected for cutting collection will be rated a 4 or higher (on scale from 1-5), determined by the overall size of the individual, presence of leaf spot, and number and size of Fusarium cankers. A maximum of three cuttings, approximately 6-inches in length each, will be collected from each healthy individual. Cuttings will then be sent to the Safeguarding Nursery in Atlanta, Georgia for propagation. Given the extensive damage from Hurricane Michael, it is imperative to collect cuttings from all remaining trees to secure the invaluable genetic diversity found in the wild population.

<u>Population genetics</u>: ABG scientists will use DNA analysis techniques to assess whether conservation safeguarding efforts are properly representing the diversity within the wild population and identify any locations within the population range with unique genetic diversity. A single DNA sample (~2-inch cutting) will be collected from every individual located within the Apalachicola Bluffs and Ravines Preserve. Tangible outcomes from the genetic assessment will include: 1) determine if there is genetic differentiation among ravines; 2) locate any areas

within the *T. taxifolia* range with unique genetic diversity; 3) test for isolation by distance across ravines; and 4) upload all sequences to the Short Read Archive on the National Center for Biotechnology Information database, ensuring that the data is publicly available.

Progress/Results: ONGOING.

<u>Post-Hurricane Michael survey</u>: In May of 2021, 16 known locations of *Torreya taxifolia* were visited across ABRP to relocate the trees, assess their health, and collect DNA samples for genetic analysis. Of the 16 *Torreya taxifolia* visited at ABRP, 12 were located while the remaining 4 trees were searched for but not found (25%). It is likely these trees are either dead from debris caused by Hurricane Michael, were not found due to being covered by vines or other surrounding vegetation, or they are no longer in an above-ground state. The trees could still be alive via their underground root system. It is possible, future surveys may reveal that the trees have re-sprouted, but thorough efforts in 2021 to relocate these individuals were not successful.

Post-hurricane assessments at ABRP will be scheduled for 2023. Results of post-hurricane survey efforts will be reported to TNC no later than fall/winter 2024 (the final overall project completion date).

<u>Collection of cuttings</u>: No vegetative cuttings were collected during the May surveys because vegetative cuttings of *T. taxifolia* have shown lower rooting success during late spring and early summer months. Cuttings will be collected during the post-hurricane surveys planned for 2023.

<u>Torreya taxifolia population genetics:</u> Individuals targeted for post-hurricane assessments in May 2021 were selected for inclusion in the genetic analysis because ABG did not have genetic representation of these individuals. The 12 *Torreya taxifolia* trees that were located during the search efforts, as well as additional trees from past field work at ABRP, were included in the genetic analysis. To-date, DNA has been extracted from over 200 *T. taxifolia* individuals and the extractions have been sent for processing to an external laboratory. Results will be analyzed by ABG to determine the genetic diversity between and within ravine systems.

Fungi in a warmer world

Jennifer O'Keefe, Morehead State University, Morehead, KY.

Duration: 2021-2022

Objectives: To build better models of past environmental changes and to predict how fungi will respond to changing conditions today. The project aimed to identify and analyze small fungal remains (fungal microfossils) preserved in the sediments from before, during, and after the Middle Miocene Climatic Optimum (MMCO), a gradual warming event that began more than 17 million years ago. Sediments were sampled and studied for palynology, with a focus on

microfungal remains. Samples were collected from 11 localities worldwide, including Alum Bluff at Apalachicola Bluffs and Ravines Preserve (ABRP).

Methods: Sediments were collected at a 40 cm spacing along the 7.9 m thick Fort Preston Sand exposure of Alum Bluff. The researchers conducted the sampling very carefully to minimize damage to the exposure. Minor trenching (20 cm wide x approx. 30 cm deep into the exposure face) was necessary to reach relatively unweathered sedimentary material. The trench was excavated such that removed material was placed temporarily next to the trench and then replaced in the trench, returning it to the original contours. Samples were taken in 2.5-cm diameter, 15-cm long PVC tubes that were pounded into the trench and then removed with the short cores of sediment intact. Once obtained, the sample tubes were wrapped in aluminum foil and stored on ice until returned to the lab at Morehead S.U. The ice minimized growth of modern microorganisms in the sediments.

The samples were minimally processed for palynology. Slides of the resultant residues were examined using light and laser confocal microscopy, and fungal remains were used to characterize mid-Miocene fungal assemblages present at the time of deposition. Results were added to a newly developed global database of mid-Miocene fungal assemblage distributions. Prepared residues and slides were archived at the University of Florida's Florida Museum of Natural History in Gainesville.

Progress/Results: COMPLETED. The researchers collected 20 samples from Alum Bluff in June 2021. Lab work and analyses were completed in 2022. Processed samples were examined for fungal spore/conidia/etc. content. Fungal remains were photo documented and identified. A paper is expected by the end of 2023.

A poster was presented at the 2022 Geological Society of America meeting: Tarton L., Jones S., Caldwell A., Romero I.C., Nuñez Otaño N.B., Fairchild J., Lennex Stone L., Horsfall T., Warny S., Pound M.J., and O'Keefe J.M.K. Fungi in a Warmer World: Middle Miocene Fungal Assemblages from Alum Bluff. Poster 9-52. Joint Meeting of the NC-SE Sections of the Geological Society of America. 7-8 April 2022. The poster provided the following project results:

"The diversity of spores varies among samples, with half being barren. This suggests that recovery from the stratigraphically-controlled samples will be highly variable. From the samples with material, the mycobiota of Alum Bluff are characterized by diverse amerospores and didymospores, with phragmospores and bulbilspores found throughout. From the museum slides, the appearance of germlings, bulbils, and didymos suggests a humid environment. Preliminary identification data shows the presence of cf. Savoryella, cf. Humicola, and cf. Xylariaceae/Hypoxylaceae. As the project continues, we will complete correlation of fossil fungal spores with their extant relatives to make better paleoecological inferences of past environments and possible future predictions. During summer 2022, the 2021 stratigraphically-controlled samples will be analyzed so

that assemblage changes in Alum Bluff can be correlated with existing paleoecological and paleoclimatological proxies."

Blowing Rocks Preserve

Leatherback sea turtle tagging

Florida Leatherbacks Inc., Palm Beach Gardens, FL.

Duration: 2014-

Objectives: To mark, recapture, satellite track, and conduct genetic studies on leatherback sea turtles to better understand the size and health of the population as well as nest frequency, individual size, migratory pattern, and survival rates in Martin County. The project has four study areas: Jupiter Island/Blowing Rocks Preserve, Hutchinson Island, St. Lucie Inlet State Park, and Hobe Sound National Wildlife Refuge.

Methods: During the nesting season (March through June), nighttime surveys are conducted to locate nesting leatherbacks. Individuals are identified, tagged, and measured while nesting. Individuals not previously tagged are fitted with flipper and PIT tags, measured, and have a skin biopsy taken. Previously tagged leatherbacks are identified, checked for tag integrity, and measured. Tagging data is submitted to the Archie Carr Center for Sea Turtle Research at the University of Florida.

Progress/Results: ONGOING. Awaiting project updates for 2021 and 2022. In 2020, Florida Leatherbacks Inc. (FLI) encountered a total of 313 leatherbacks in Martin County. At Jupiter Island/Blowing Rocks, FLI encountered 192 leatherbacks, of which 178 were recaptures, and 14 were new (untagged) individuals. Tracked individuals can be followed on FLI's website at https://www.floridaleatherbacks.com/track-our-turtles.

Calhoun Spigelia Preserve

Status survey of gentian pinkroot (*Spigelia gentianoides*) and damage assessment following Hurricane Michael; Jackson, Washington, and Calhoun Counties

Florida Natural Areas Inventory, Tallahassee, FL.

Duration: 2020-2025

Objectives: The original 2020 project objective was to estimate population size of gentian pinkroot for each conservation land where it is known to occur (Three Rivers State Park, Apalachee Wildlife Managed Area, Calhoun Spigelia Preserve, and Rock Hill Preserve). The

Florida Natural Areas Inventory (FNAI) plan to incorporate the census data into its conservation database and utilize the data to update the global and state ranking of this species using the NatureServe Conservation Rank Calculator.

Because the population estimates had large confidence intervals, likely resulting from the low percentage (0.3%) of habitat surveyed, the project objective was modified in 2021 to measure change in the density of gentian pinkroot stems over time along with habitat structure and composition.

Methods: In May and June 2020, FNAI conducted population counts within 2.5 m radius plots randomly distributed in known historical and current *S. gentianoides* locations and in other areas with suitable habits. Plants outside of plots were documented but did not contribute to population estimates. Two plots were placed at Calhoun Spigelia and 11 at Rock Hill.

In 2021, FNAI established three permanent monitoring plots at Rock Hill and one at Callhoun Spigelia (Figure 2). The plots are 20-m radius circular plots (Figure 3) placed within known current or historic populations of gentian pinkroot. The center point of each plot was permanently marked and mapped with a submeter GPS unit. The plots were censused and habitat metrics for canopy (cover, height, DBH of trees rooted in the plot) and overall shrub structure (cover and height) were recorded at the 20-m plot level. Three smaller subplots (2.5m radius) within the 20-m plot were established, where additional shrub and herbaceous cover and structure data were recorded. The three subplots were placed 10 m from the center of the plot at 0, 120, and 240° (Figure 3). All shrub and herbaceous species within these subplots were identified; if it was not possible to identify a plant to species, FNAI recorded genus or family. Photos were taken at each plot.

Establishing permanent larger plots allowed for better density estimations within the known habitat and as well as change assessments in both gentian pinkroot density and habitat characteristics. These larger plots incorporated the edge of the known gentian pinkroot populations and would therefore provide better insights into expansion and contraction of population distribution through time (FNAI 2021b).

Progress/Results: ONGOING. In 2020, no plants, neither within nor outside of plots, were found at Calhoun Spigelia. Numerous plants were counted within the plots at Rock Hill, resulting in 0.64 stems/plot with a 95% CI of -0.58-1.85 and a population estimate of 1536 (± 2926).

In 2021, within the permanent plots, FNAI found a mean of 264 plants (SD=160.730) within the 3 plots at Rock Hill and at total of 5 plants within the one plot at Calhoun Spigelia.

Across the four study sites, plots that received a prescribed burn in the months immediately preceding this survey had on average a higher number of gentian pinkroot individuals per plot than those that did not receive a spring prescribed fire (FNAI 2021b). While several habitat metrics that were collected such as canopy cover and herbaceous cover varied by site, their

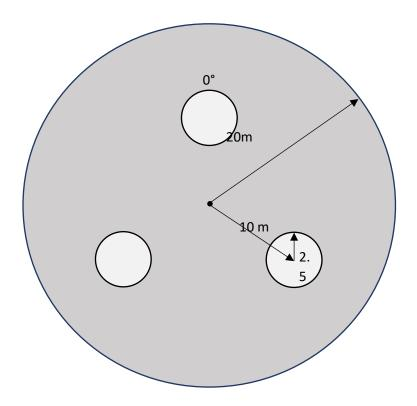
overlapping confidence intervals indicated no significant patterns, especially in terms of explaining the variability of gentian pinkroot abundance (FNAI 2021b). Following their initial monitoring period in 2021, FNAI plans to monitor the plots again in 2023 and 2025. While the conclusions that can be drawn from this initial monitoring event are limited, over time and subsequent prescribed fire applications, meaningful conclusions about annual abundance fluctuation and habitat conditions, especially as they respond to prescribed fire, will be examined (FNAI 2021b).

Reports were submitted to the US Forest Service (FNAI 2021b) and to the Florida Forest Service (FNAI 2021d).



Figure 2. Map of gentian pinkroot plots at Calhoun (From FNAI 2021b).

Figure 3. 20-meter radius plot for gentian pinkroot, with 3-2.5 meter subplots located at 0°, 120°, and 240° at Calhoun Spigelia (From FNAI 2021b).



Disney Wilderness Preserve

Combining NEON and remotely sensed habitats to determine climate impacts on community dynamics

Dr. James Clark. Nicholas School of the Environment, Duke University, Durham NC.

Dr. Roland Kays. College of Natural Resources, North Carolina State University, Raleigh, NC.

Duration: 2018 - 2028

Objectives: To determine the impacts of climate change on forest seed production at three National Ecological Observatory Network (NEON) sites: the Disney Wilderness Preserve (DWP), Ordway-Swisher Biological Station, and the Talladega National Forest.

Methods: The Clark lab established six seed rain plots within each of three NEON plots in longleaf stands at DWP in June of 2018, amounting to 18 traps total. Each year a census is taken of trees greater than 2m tall in the 40x40 meter NEON plots surrounding the seed rain traps.

Census includes growth measurements and cone production. To determine the wildlife that may be dependent upon seed production, 49 motion-activated trail cameras were deployed by Dr. Kays lab throughout DWP for the month of May 2019 and processed using eMammal.

Progress/Results: ONGOING. Beginning in 2019, seed traps have been collected annually along with crop counts of longleaf found within the NEON plots.

In 2019 at DWP, the trail cameras collected 15,510 photos, capturing 1,038 animal detections. Seventeen species in total were photographed, with white-tailed deer by far the most abundant species at 58%. Wild boar appeared in 12% of the photographs and wild turkey in 10%. The camera surveys will not be repeated at DWP.

Seed and cone data from the three study sites are contributed to the continental Masting Interference and Forecasting (MASTIF) network, set up to evaluate how climate, habitat, and individual tree traits affect maturation and fecundity in trees. Using Disney and other MASTIF data from across the US, Dr. Clark led an analysis to determine how climate indirectly effects tree fecundity that comes through variation in tree size and growth (climate-condition interactions). A biogeographic divide was found, with the climate-condition interactions reducing fecundity in the western US and increasing it in the eastern US (Clark et al. 2021).

Eight papers have been published using data from this project: Bogdziewicz et al. 2023, Parsons et al. 2023, Journe et al. 2022, Qiu et al. 2022, Sharma et al. 2022, Clark et al. 2021, Qui et al. 2021a, and Qui et al. 2021b.

Development of Surface Biology Ground remote sensing applications

Dr. Kevin Robertson. Fire Ecology Program, Tall Timbers, Tallahassee, FL.

Duration: 2022-2023

Objectives: To integrate ground-based and remotely sensed data to develop algorithms for identifying fire-frequented plant communities and their biodiversity in the southeastern US using hyperspectral imagery from the National Ecological Observatory Network (NEON). This will contribute to development of methods for improving remote monitoring of biodiversity in support of the anticipated NASA Surface Ground Biology (SBG) mission scheduled for 2026. The SBG will combine image spectroscopy and thermal infrared imagery to identify linkages between observable parameters and biodiversity (Robertson 2022). This study will be conducted at the three southeastern NEON sites: Disney Wilderness Preserve (DWP), Jones Ecological Research Center, and Ordway-Swisher Biological Station.

Methods: Researchers used NEON's airborne hyperspectral imagery collected for the Disney Wilderness Preserve (DWP) in 2021. At multiple locations within a 3 km x 3 km area on the DWP serving as the focal area for remote sensing analyses, they identified all vascular plant species and estimated their cover within temporary $10 \text{ m} \times 10 \text{ m} (100 \text{ m}^2)$ vegetation plots. On the day

of visit, plots were laid out using a measuring tape and wire flags, plant species were identified, their cover estimated, and flags removed the same day.

Progress/Results: FIELDWORK COMPLETED. Data collection was conducted at DWP in early 2022. Using species composition and cover data collected by Tall Timbers at the three study sites along with NEON vegetation plot data, the researchers tested the capacity of the BioDivMapR algorithm to map plant beta diversity from NEON's hyperspectral imagery. Beta diversity is the ratio between local and regional species diversity. BioDivMaPR is an R package for producing biodiversity indicator maps from optical imaging data. From Robertson et al. 2023: "[The researchers] sought to assess the effects of image pixel resolution, size of mapping windows composed of pixels, and number of spectral species assigned to pixels in [BioDivMapR]. BioDivMapR classifies pixels as spectral species, then calculates beta diversity as dissimilarity of spectral species among mapping windows each composed of multiple pixels. [They] used NEON airborne 1 m resolution hyperspectral images collected at three sites representing native longleaf pine ecosystems in the southeastern U.S. and aggregated pixels to sizes ranging from 1-90 m for comparative analyses. Plant community composition was groundtruthed [using NEON vegetation plot data and data collected by Tall Timbers at each site]. Results show that the capacity to detect plant beta diversity decreases with fewer pixels per mapping window, such that pixel resolution limits the size of mapping windows effective for representing beta diversity. Mapping window size in turn limits the spatial resolution of beta diversity maps composed of mapping windows. Assigning too few pixels per window, as well as assigning too many spectral species per image, results in overestimation of dissimilarity among locations that have plant species in common. This overestimation undermines the capacity to contrast mapping window dissimilarity within versus among community types and reduces the information content of beta diversity maps. These results demonstrate the advantage of maximizing spatial resolution of hyperspectral imaging instruments on the anticipated NASA SBG satellite mission and similar remote sensing projects."

Insect services and disservices: Impacts of dung beetles and fire ants on central Florida ranchlands

Dr. Roisin Stanbrook. Department of Biology, University of Central Florida, Orlando, FL.

Duration: 2019 – 2023

Objectives: To describe the distribution and abundance of dung beetles in central Florida and clarify their potential economic impact in ranchlands and grasslands across the state.

Methods: Uses data collected by the National Ecological Observatory Network's ground beetle trapping protocol using unbaited pitfall traps from 2014 to present.

Progress/Results: ONGOING. Fourteen species of dung beetle have been collected from Disney Wilderness Preserve thus far.

Non-intrusive geophysical investigation of sinkholes

Dr. Xavier Comas. Department of Geosciences, Florida Atlantic University, Boca Raton, FL. Dr. Francisco Gutiérrez. Departamento de Ciencias de la Tierra, Universidad de Zaragoza, Spain.

Duration: 2020-2022

Objectives: To develop and assess techniques to improve the ability to map, characterize, monitor, and predict the spatial-temporal distribution and characteristics of sinkholes, allowing for more efficient risk management (Comas et al. 2020).

Methods: In 2020, at two seasonal depression marshes (subsidence sinkholes) at the Disney Wilderness Preserve, Dr. Comas and his team used an array of near-surface geophysical methods to image the subsidence structures underlying the depression marshes, typically 100 across and with subdued geomorphic expression. Methods included ground-penetrating radar (GPR), electrical resistivity imaging (ERI), terrain conductivity, and shallow seismics, all constrained with data from the SFWMD borehole at DWP (Comas et al. 2020).

In 2022, the researchers revisited the depression marshes to deploy longer profiles for imaging the karstification features in the Floridan Aquifer. The methods were the same as in 2020.

Progress/Results: FIELDWORK COMPLETED. The researchers presented a poster on the results from the 2020 site visit: Comas X., Gutiérrez F., Zarroca M., Roqué C. et al. 2021. Investigating sinkholes related to a deep-seated interstratal karst in the Disney Wilderness Preserve (Florida) using an array of near-surface geophysical methods. AGU Fall Meeting, 1-17 December 2020. The poster provided the following project results:

"The sinkholes (depression marshes) in this study are related to deep-seated interstratal karstification of limestone and the ductile sagging of the overlying bedrock and cover formations (caprock-cover sagging sinkholes). This non-catastrophic progressive subsidence mechanism is recorded by synformal structures (basin structures with centripetal dips in 3D) with upward attenuation in the dip of cover deposits accumulated in the sinkholes (growth strata related to synsedimentary subsidence).

The sagging subsidence mechanism and its progressive kinematic regime has relevant implications from the hazard perspective. This work illustrates the importance of correctly categorizing sinkholes for producing reliable hazard assessments. Imaging the internal structure of the sinkholes via geophysical data can be essential for the correct diagnosis of the subsidence style and sinkhole typology

This study, along with similar data collected by Dr. Comas and his students in 2011-2017 from five additional depression marshes at DWP, shows correspondence between diameter of subsidence depressions and extent of sagging mechanism with depth as well as amount of passive bending: 1) depressional features with larger surface

diameter show conspicuous sagging subsidence structures (bending with relief changes up to 10m) that extends throughout the entire lithological column (0-40m); 2) depressional features with smaller surface diameter show gentle sagging structures (bending with relief changes of less than 5m) at deeper potions of the column (i.e., 20m or more)."

Analysis of images obtained in 2022 is in progress.

Potential mechanisms of population decline: Anuran responses to prescribed fire in central Florida flatwood-marsh complexes

Ian Biazzo. Master's student, Department of Biology, University of Central Florida, Orlando, FL.

Duration: 2019-2022

Objectives: To test the effects of prescribed fire on anuran populations and examine the potential mechanisms of post-fire population decline in pine flatwoods and embedded depression wetlands. The research focuses on two levels of ecological hierarchy using a beforeafter-control-impact design: 1) the immediate and short-term mechanisms of changes in anuran populations after a burn using mark-recapture techniques, and 2) species composition at the assemblage level and effects of prescribed burns on diversity and abundance of frogs in the flatwoods and marshes.

Methods: In 2020, eight burn units with depression marshes were randomly selected for permanent study plots, four as control plots in units burned in 2018, and four as treatment plots in units to be burned in 2020. Within each plot, 1-meter-long PVC pipes were nailed vertically at 1.5 m high to trees surrounding wetlands to act as temporary refugia for frogs. The pipes are checked weekly for frogs. All frogs are identified to species, measured from snout to urostyle, sexed if possible, and given unique Visible Implant Elastomer (VIE) tags. The PVC pipes are removed 1-2 days before fires and replaced 1-2 days afterwards.

In 2021, a vertical occupancy study was added to test if different treefrogs partition habitat space and how fire impacts these partitions. For this study, PVC tree frog refugia pipes were set at 3 m, 6 m, and 9 m high on large pine trees in four of his study sites.

Progress/Results: FIELDWORK COMPLETED. Mr. Biazzo has 3,000 data points from his mark-recapture study on treefrogs in pine flatwoods, 99% of which are pinewoods treefrogs *Dryophytes femoralis*. He has concluded from these data that pinewoods treefrogs climb up larger trees to escape the direct and indirect effects of fires, and reenter the shrub layers in the following weeks as shrubs regreen. This work also suggests that this species shows high site fidelity, with individuals often returning to the same tree for several consecutive months. Local survival for populations in this study are between 70-85% (Biazzo 2022). He expects completion

of his dissertation in 2023. A paper was published in Fire Ecology in 2022 (Biazzo and Quintana-Ascencio 2022).

Presentations: International Fire Ecology and Management Congress, Dec 2021 (virtual); Southeast Partners in Amphibian and Reptile Conservation (SEPARC), Feb 2022 (virtual); and Student Scholar Symposium, University of Central Florida, April 2022

Survivorship and productivity of Florida sandhill cranes on conservation lands and suburban areas in central Florida

Tim Dellinger, Florida Fish & Wildlife Commission, Tavares, FL.

Duration: 2019 – 2022

Objectives: This project had three objectives:

- 1. To identify threats cranes face in suburban and conservation areas in Marion to Highlands Counties.
- 2. To determine adult survivorship, productivity, and habitat use on conservation lands and suburban areas.
- 3. To determine vegetation associations used by Florida sandhill cranes in suburban habitats and conservation lands using movement data from radio-tagged individuals.

Methods: Adult Florida sandhill cranes were captured, fitted with a USFWS band and GSM cellular transmitter, and then released at the capture site. The transmitters collected up to 47 GPS locations during a 24-hour period with previous days' data available on demand. Mr. Dellinger used a dynamic movement model to calculate utilization distributions (UDs) for all marked cranes and determine home range and core use areas for each transmitter-marked bird. Survival rates were calculated with the Kaplan-Meier estimator. Productivity data (e.g., laying date, hatching, brood size, fledging) were collected by examining daily movements of transmitter-marked birds and through occasional site visits during the breeding season.

Progress/Results: ONGOING. FWC radio-tagged 19 cranes in conservation areas, including one at the Disney Wilderness Preserve (DWP). They also color-banded 80 cranes and attached transmitters to 23 adults and 23 juveniles in suburban areas. One juvenile radio-tagged in Poinciana in November 2020 was the chick of the radio-tagged DWP adult.

At DWP, an adult crane was captured and fitted with a backpack transmitter on 12 December 2019 on the east side of the shop. Based on voice and behavior, the individual was a male. It was with its mate and colt at the time of capture. The transmitter was deployed 370 days before detaching sometime after 17 December 2020. Throughout 2020, the tagged crane and its mate regularly roosted and foraged on DWP, using depression marshes, dry prairie, and mowed areas around the office and shop. The cranes also made daily foraging forays into the suburban area west of DWP almost daily and forayed to the conservation easement and private

ranchlands between DWP and Lake Tohopekaliga (Figure 4.). Based on movement locations, FWC suspected that the tagged crane and its mate nested on DWP in 2020 but that the nest failed during incubation. The crane has not been observed since September 2021.

The radio-tagged chick of the DWP adult dispersed from the natal area and has been exploring the pastureland around Lake Tohopekaliga and areas to the west and south of the natal area (Figure 5).

FWC continues to collect survival, productivity, and movement data from the radio-tagged and banded cranes, and is currently analyzing survival, productivity, movement, and habitat use data. A final report is due to the granting agency in 2023. Research will continue beyond this date through other funding as many transmitters remain operational.

Figure 4. Movements from December 2019–December 2020 of an adult Florida sandhill crane radio-tagged on Disney Wilderness Preserve, Florida. Map courtesy of Tim Dellinger, FWC.

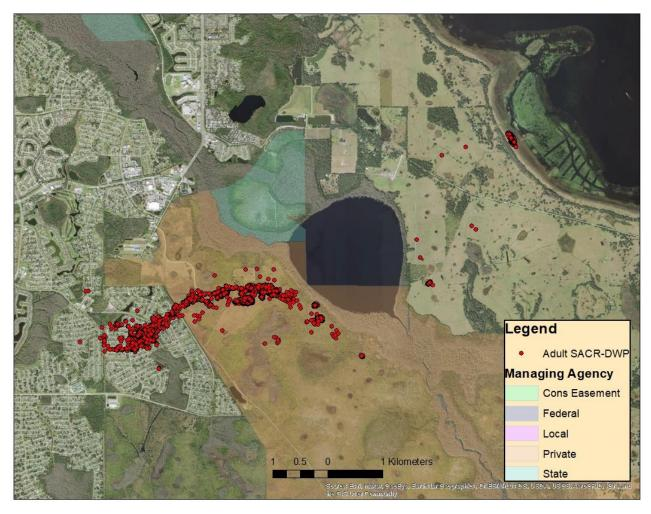
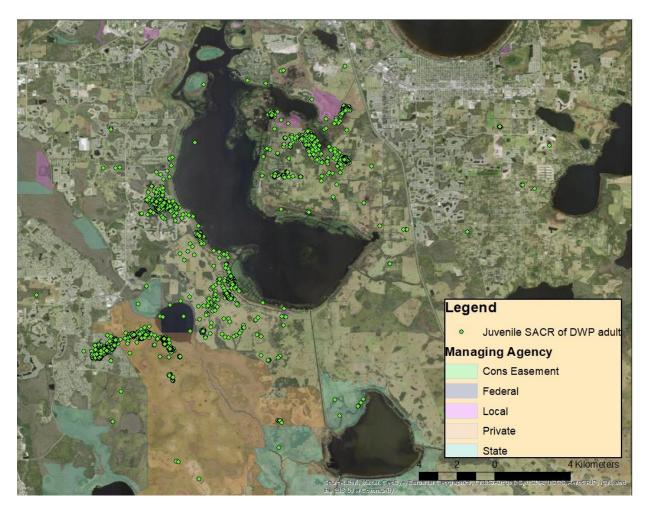


Figure 5. Movements from 2020-2021 of a juvenile Florida sandhill crane that hatched from a nest on Disney Wilderness Preserved but was captured and radio-tagged while with its parents in a Poinciana, Florida suburban area in November 2020. Map courtesy of Tim Dellinger, FWC.



Understanding the disease dynamics of an emergent protistan pathogen (*Dermomycoides* sp.) in Florida's amphibians

Matthew Atkinson. PhD. student, Department of Biology, University of Central Florida, Orlando, FL.

Duration: 2017 - 2021

Objectives: To assess the prevalence, intensity, and consequences of *Dermo* infections in Florida amphibian populations. It was predicted that disease dynamics would vary across wetland type and wetland community composition. This project was conducted at Disney Wilderness Preserve, Florida Forever (private), Gold Head Branch State Park (DEP), UCF Arboretum, and Rock Springs Run State Park (DEP).

Methods: Eight wetlands across central Florida were included in the study, including two at the Disney Wilderness Preserve (DWP). The selected wetland sites were based on previous disease work conducted and/or the presence of gopher frogs (Rana capito) on the site. Dip-netting surveys were conducted to collect tadpoles at each wetland. At each of the two DWP study sites, five tadpoles per species per sampling trip were randomly selected for removal of tail clips to non-destructively sample for disease. Five of the ten individuals collected per site per species were destructively sampled to directly compare the detection and quantity of Dermo from liver samples compared to tail clip samples. Adults were also collected at the sample site. Toe clips were taken from all available individuals, and whole-body specimens were taken from every fifth individual captured during the sampling occasions. All whole-body specimens were then necropsied where mouth parts, tail/toe clips, intestine, skin swabs, spleen and liver from each specimen were collected. Animals were euthanized using an injection of MS-222 into the coelomic cavity, which is generally considered to be the most humane way of euthanizing amphibians. Additionally, only toe clips were taken of the adults for the following species: gopher frogs (Rana capito) and ornate chorus frogs (Pseudacris ornata). In addition to frogs, water samples were collected to determine the amount of Dermo, Bd and FV3 within the water column. While ponds were sampled, pH, water temperature, water level, hydroperiod type, canopy cover, soil type and other additional pond characteristics were taken. Up to five adult frogs per site per sampling trip were sampled, with toe clips and blood collected if possible, to test for the presence of *Dermo* in metamorphosed individuals.

Progress/Results: FIELDWORK COMPLETED. Field work is complete at the Disney Wilderness Preserve and other study areas. The presence of *Dermomycoides* at the preserve was confirmed from samples taken from the first field visit. Data analysis was completed in 2022. Mr. Atkinson expects to complete his dissertation in the spring of 2023.

Rock Hill Preserve

Status survey of gentian pinkroot (*Spigelia gentianoides*) and damage assessment following Hurricane Michael; Jackson, Washington, and Calhoun Counties

Amy Jenkins. Florida Natural Areas Inventory, Tallahassee, FL.

Duration: 2020-2025

Objectives: The original 2020 project objective was to estimate population size of gentian pinkroot for each conservation land where it is known to occur (Three Rivers State Park, Apalachee Wildlife Managed Area, Calhoun Spigelia Preserve, and Rock Hill Preserve). The Florida Natural Areas Inventory (FNAI) plan to incorporate the census data into its conservation database and utilize the data to update the global and state ranking of this species using the NatureServe Conservation Rank Calculator.

Because the population estimates had large confidence intervals, likely resulting from the low percentage (0.3%) of habitat surveyed, the project objective was modified in 2021 to measure change in the density of gentian pinkroot stems over time along with habitat structure and composition.

Methods: In May and June 2020, FNAI conducted population counts within 2.5 m radius plots randomly distributed in known historical and current *S. gentianoides* locations and in other areas with suitable habits. Plants outside of plots were documented but did not contribute to population estimates. Two plots were placed at Calhoun Spigelia and 11 at Rock Hill.

In 2021, FNAI established three permanent monitoring plots at Rock Hill (Figure 6) and one at Callhoun Spigelia. The plots are 20-m radius circular plots (Figure 7) placed within known current or historic populations of gentian pinkroot. The center point of each plot was permanently marked and mapped with a submeter GPS unit. The plots were censused and habitat metrics for canopy (cover, height, DBH of trees rooted in the plot) and overall shrub structure (cover and height) were recorded at the 20-m plot level. Three smaller subplots (2.5m radius) within the 20-m plot were established, where additional shrub and herbaceous cover and structure data were recorded. The three subplots were placed 10 m from the center of the plot at 0, 120, and 240° (Figure 7). All shrub and herbaceous species within these subplots were identified; if it was not possible to identify a plant to species, FNAI recorded genus or family. Photos were taken at each plot.

Establishing permanent larger plots allowed for better density estimations within the known habitat and as well as change assessments in both gentian pinkroot density and habitat characteristics. These larger plots incorporated the edge of the known gentian pinkroot

populations and would therefore provide better insights into expansion and contraction of population distribution through time (FNAI 2021b).

Progress/Results: ONGOING. In 2020, no plants, neither within nor outside of plots, were found at Calhoun Spigelia. Numerous plants were counted within the plots at Rock Hill, resulting in 0.64 stems/plot with a 95% CI of -0.58-1.85 and a population estimate of 1536 (± 2926).

In 2021, within the permanent plots, FNAI found a mean of 264 plants (SD=160.730) within the 3 plots at Rock Hill and at total of 5 plants within the one plot at Calhoun Spigelia.

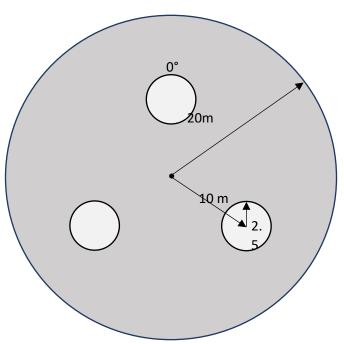
Across the four study sites, plots that received a prescribed burn in the months immediately preceding this survey had on average a higher number of gentian pinkroot individuals per plot than those that did not receive a spring prescribed fire (FNAI 2021b). While several habitat metrics that were collected such as canopy cover and herbaceous cover varied by site, their overlapping confidence intervals indicated no significant patterns, especially in terms of explaining the variability of gentian pinkroot abundance (FNAI 2021b). Following their initial monitoring period in 2021, FNAI plans to monitor the plots again in 2023 and 2025. While the conclusions that can be drawn from this initial monitoring event are limited, over time and subsequent prescribed fire applications, meaningful conclusions about annual abundance fluctuation and habitat conditions, especially as they respond to prescribed fire, will be examined (FNAI 2021b).

Reports were submitted to the US Forest Service (FNAI 2021b) and to the Florida Forest Service (FNAI 2021d).

Figure 6. Map of gentian pinkroot plots at Rock Hill (From FNAI 2021b)



Figure 7. 20-meter radius plot for pinkroot gentian, with 3-2.5 meter subplots located at 0°, 120°, and 240° (From FNAI 2021b).



Saddle Blanket Scrub Preserve

Ecology, habitat requirements and conservation of two ultra-rare Florida bees

Dr. Chase Kimmel. Florida Museum of Natural History, University of Florida, Gainesville, FL.

Duration: 2021-2022.

Objectives: This project will focus on two bee species: the blue calamintha bee (*Osmia calaminthae*), previously only known from four locations in Highlands County, and the giant scrub plasterer bee (*Caupolicana floridana*), a species previously known only from two Florida counties. This project seeks to better understand the distribution, ecology, and habitat requirements through the following:

- Determination of the current status and distribution of the blue calamintha bee and its known floral host, Conradina brevifolia, in Florida. Survey areas include Saddle Blanket Scrub Preserve.
- 2. Determination of the current status and distribution of the giant scrub plasterer bee. Survey areas include Tiger Creek Preserve.
- 3. Increased understanding of the key natural history characteristics and habitat requirements of each bee (including host density, potential additional floral hosts, nesting and foraging behavior, etc.).
- 4. Evaluation of the future distribution and vulnerability of the blue calamintha bee and its floral host.
- 5. Development of basic species monitoring and habitat management recommendations to help safeguard existing populations.

Methods: Bee surveys will be conducted in areas where high densities of host plants occur. Bees will be hand netted, contained in a small enclosure, photographed, have hair samples removed from them for genetic work, and released at the point of capture. Pollen remnants left in the container will be analyzed to confirm host plant as well as determine if additional host plant pollen is present. If non-destructive genetic sampling procedures do not yield sufficient DNA, one bee will be taken as a voucher specimen towards the end of the season.

In addition to bee surveys, researchers will also look for a nest of each bee. If a nest is found, whisker stakes or flagging will be temporarily used to mark the nest location. If a nest excavation is warranted, The Nature Conservancy will be contacted for permission for ground disturbance activities.

A habitat assessment will be conducted in areas where there are high densities of host plants as well as in areas where the bees are found.

Progress/Results: ONGOING. *Osmia calaminthae* surveys at Saddle Blanket – the presence of the bee on the preserve has been confirmed. The researcher observed the bee on *Conradina brevifolia* blooms during one site visit in 2022. No bees were collected. *Caupolicana floridana* surveys at Tiger Creek – no surveys took place during the 2021 or 2022 field seasons. Surveys at both preserves are planned for 2023.

Tiger Creek Preserve

Ecology, habitat requirements and conservation of two ultra-rare Florida bees

Dr. Chase Kimmel. Florida Museum of Natural History, University of Florida, Gainesville, FL.

Duration: 2021-2023

Objectives: This project will focus on two bee species: the blue calamintha bee (*Osmia calaminthae*), previously only known from four locations in Highlands County, and the giant scrub plasterer bee (*Caupolicana floridana*), a species previously known only from two Florida counties. This project seeks to better understand the distribution, ecology, and habitat requirements through the following:

- Determination of the current status and distribution of the blue calamintha bee and its known floral host, Conradina brevifolia, in Florida. Survey areas include Saddle Blanket Scrub Preserve.
- 2. Determination of the current status and distribution of the giant scrub plasterer bee. Survey areas include Tiger Creek Preserve.
- 3. Increased understanding of the key natural history characteristics and habitat requirements of each bee (including host density, potential additional floral hosts, nesting and foraging behavior, etc.).
- 4. Evaluation of the future distribution and vulnerability of the blue calamintha bee and its floral host.
- 5. Development of basic species monitoring and habitat management recommendations to help safeguard existing populations.

Methods: Bee surveys will be conducted in areas where high densities of host plants occur. Bees will be hand netted, contained in a small enclosure, photographed, have hair samples removed from them for genetic work, and released at the point of capture. Pollen remnants left in the container will be analyzed to confirm host plant as well as determine if additional host plant pollen is present. If non-destructive genetic sampling procedures do not yield sufficient DNA, one bee will be taken as a voucher specimen towards the end of the season. In addition to bee surveys, researchers will also look for a nest of each bee. If a nest is found, whisker stakes or flagging will be temporarily used to mark the nest location. If a nest excavation is warranted, The Nature Conservancy will be contacted for permission for ground disturbance activities. A habitat assessment will be conducted in areas where there are high densities of host plants as well as in areas where the bees are found.

Progress/Results: ONGOING. *Osmia calaminthae* surveys at Saddle Blanket – the presence of the bee on the preserve has been confirmed. The researcher observed the bee on *Conradina brevifolia* blooms during one site visit in 2022. No bees were collected. *Caupolicana floridana* surveys at Tiger Creek – no surveys took place during the 2021 or 2022 field seasons. Surveys at both preserves are planned for 2023.

Venus Flatwoods

Assessment of molecular genetic diversity and population differentiation in longleaf pine

Kelly Peterson. PhD Student, Odum School of Ecology, University of Georgia, Athens, GA.

Duration: 2022

Objectives: This study will characterize molecular genetic diversity and population differentiation in the longleaf pine species to inform restoration and conservation efforts, including seed transfer zones (STZs).

Methods: The researcher collected leaf tissue from 20-30 old-growth longleaf pines from each of approximately 30 locations across the species range. Collections were from individuals >100 years old to decrease the chances of capturing admixture between native and more-recently translocated individuals. The samples were transported on ice and then placed in ultra-cold storage at the University of Georgia.

The researcher is using restriction-site associated DNA sequencing to fragment the longleaf pine genome and identify loci containing single nucleotide polymorphisms. Then she processes the resulting genetic data using the STACKS bioinformatic pipeline to quantify genetic divergence between populations and overall levels of genetic diversity within the species and within the populations. She also uses the spatially-explicit Bayesian statistical model conStruct to assess genetic structure across the species range, look for associations between genetic and environmental variation, and qualitatively compare results to proposed STZs for the southeastern US.

Progress/Results: FIELDWORK COMPLETED. Data collection from Venus Flatwoods was completed in January 2022. Needles were collected from 21 trees on the preserve. Field collection for the range wide population genetic study will be completed in early 2023. Lab analyses are in progress.

LONG-TERM MONITORING PROJECTS

Statewide

Florida Automated Weather Network (FAWN) stations on TNC preserves

University of Florida's Institute of Food and Agricultural Sciences (UF/IFAS), Gainesville, FL.

Duration: 2021-

Objectives: To obtain real-time weather from automated weather towers at Apalachicola Bluffs & Ravines Preserve (ABRP), Blowing Rocks Preserve (BRP), Disney Wilderness Preserve (DWP), and Tiger Creek Preserve (TCP). These towers will be installed and maintained by UF/IFAS as part of their state-wide FAWN network, which provides weather data from 42 stations to support the agricultural and research communities. In addition to the FAWN standard sensors, the towers will include equipment to provide KBDI and other data useful for prescribed fire and other preserve management.

Methods: A 30' fixed tower supporting sensor arrays and associated infrastructure including power and communication installation and use, to provide the following comprehensive data at each of the three preserves:

- Soil temperature at 10 cm
- Air temperature at 60 cm, 2 meters, and 10 meters
- Wind speed and direction at 10 meters; wind direction standard deviation, and min/max wind speed
- Global solar radiation
- Barometric pressure
- Wet bulb temperature at 2 meters
- Dewpoint temperature at 2 meters
- Vapor pressure, saturated vapor pressure, and vapor pressure deficit at 2 meters
- Fuel temperature and moisture at 30 cm
- Keetch-Byrum Drought Index (KBDI) sensors at 2 meters

Progress/Results: ONGOING. Installations of the towers and sensors at Apalachicola Bluffs and Ravines, Disney Wilderness, and Tiger Creek Preserves were completed in 2022. The standard suite of FAWN data is available at FAWN - Florida Automated Weather Network (ufl.edu). Additional data only collected on the Conservancy's preserves (e.g., KBDI and fuel moisture) is available at https://fawn.ifas.ufl.edu/soil_moisture_dat/. The preserve weather stations have been designated as the Bristol (ABRP), Poinciana (DWP), and Tiger Creek (TCP) FAWN stations. The station locations at each of the three preserves are shown in Figures 8-10. IFAS plans to install a station at BRP in 2023 (Figure 11).





Figure 9. Location of the FAWN weather station at Disney Wilderness Preserve.

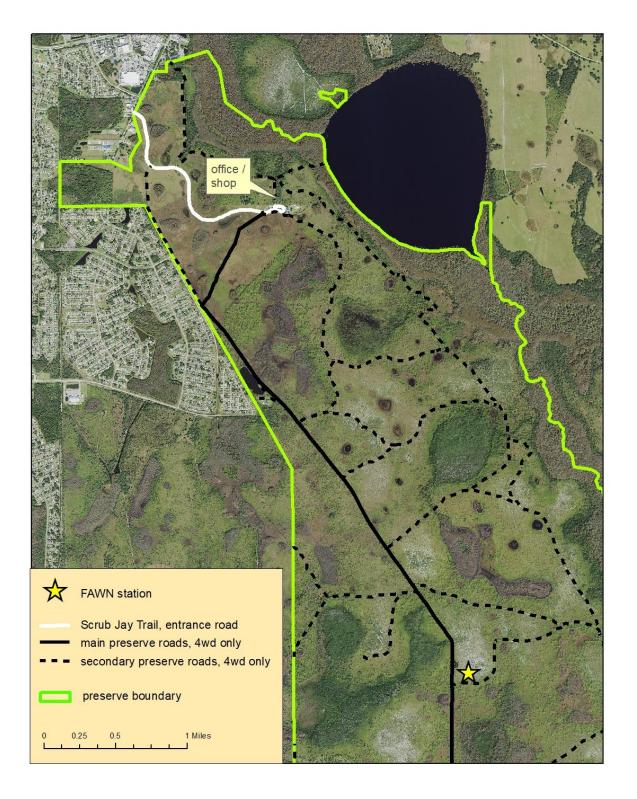


Figure 10. Location of the FAWN weather station at Tiger Creek Preserve.

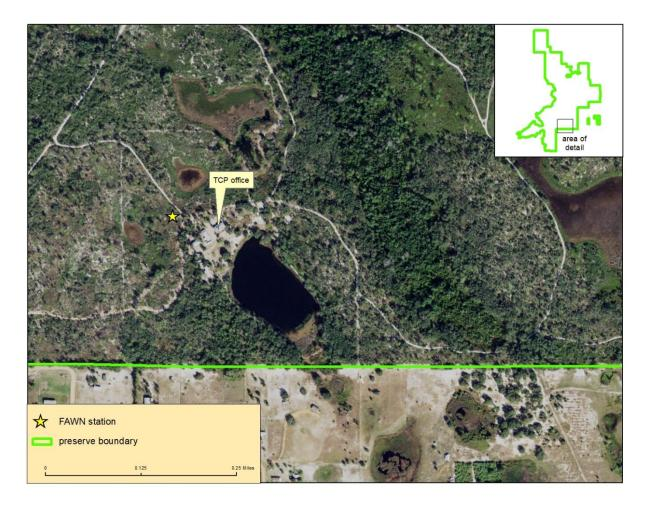


Figure 11. Proposed location of the FAWN weather station at Blowing Rocks Preserve.



Disney Wilderness Preserve

Long-term isolated wetland monitoring on the Disney Wilderness Preserve

South Florida Water Management District, West Palm Beach, FL.

Duration: 1995-present

Objectives: To document isolated wetland hydrology and the natural variation in hydroperiods and water levels due to seasonal and climatic changes. These wetland monitoring sites serve as reference sites for comparison with wetlands influenced by groundwater withdrawals from water supply well fields. The Disney Wilderness Preserve (DWP) is one of seven such sites that have been established throughout south Florida.

Methods: The project includes: 1) aerial photography analysis to determine past changes in vegetation communities in the vicinity of the wetland monitoring sites; 2) biological characterization involving field inventories of plants, macroinvertebrates, fish, and amphibians; 3) shallow groundwater monitoring wells that assess each wetland's hydrology; 4) water level recorders within each wetland monitoring well; 5) a complete weather station on the preserve; and 6) weather and water level data collection and compilation.

Six wetlands were selected for study at the preserve in 1995 (Figure 12). Initial sampling began in 1996, including the biological inventories. Installation of shallow groundwater monitoring wells, water level recorders and satellite feed weather station occurred in 1997. Surface water, groundwater and weather data continue to be collected at the Disney Wilderness Preserve (DWP). The weather data include rainfall, humidity, temperature, air pressure and light.

Additional water level monitoring wells were installed at deeper levels in the aquifer to further characterize the groundwater dynamics on a regional scale. These wells were constructed to depths of 10 ft, 36 ft and 90 ft in the surficial aquifer; 122 ft and 184 ft in the Mid Hawthorn; and 450 ft in the upper Floridan aquifer. Aquifer performance tests were conducted to determine interactions between the levels.

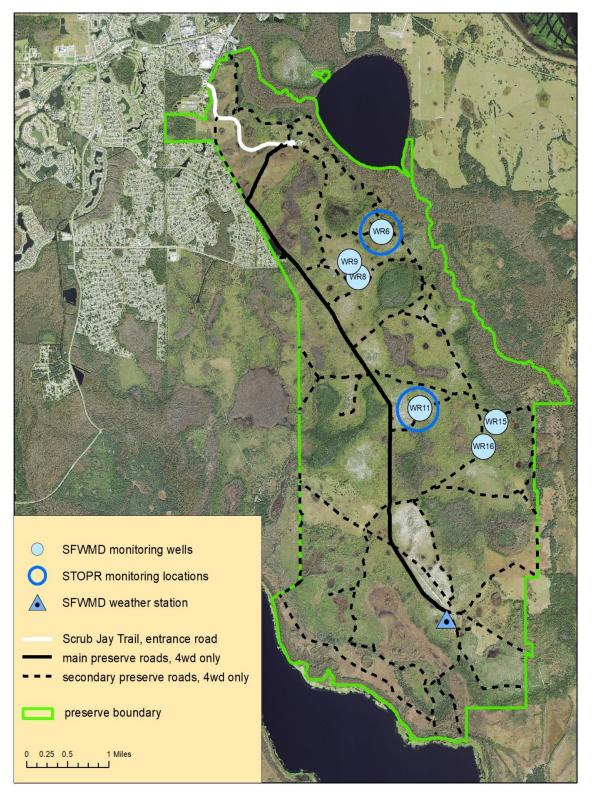
The water level data from these wells and others monitored by the South Florida Water Management District (SFWMD) are being used to develop a groundwater/surface water interaction model. This model will estimate impacts of future groundwater withdrawals occurring in metro-Orlando on the wetlands being monitored on the preserve. Results of the modeling will be incorporated into regional planning for the Kissimmee Valley.

In 2007, the SFWMD issued five different public water supply permits to five utility companies (collectively known as the STOPR Group) in the central Florida region and required the utility companies to construct a total of 39 monitoring wells throughout the Central Florida region. Two of these reference monitoring sites are located on DWP. The SFWMD agreed to allow the

STOPR group to use the existing well facilities within two wetlands (WR 6 and WR 5) that have continued to be monitored by the District under the "Isolated Wetlands Program." Monitoring site WR 6 (a.k.a. Site 21 by the STOPR Group) is an herbaceous wetland located in Osceola County. WR 15 (a.k.a. Site 10 by the STOPR Group) is a cypress dome with a wet prairie fringe located in Polk County. The SFWMD continues to collect the water level data, and the STOPR Group is responsible for one vegetative transect within each wetland. In the event that the SFWMD budget for continued monitoring within these wetlands is not approved in the future, then it will be the STOPR Group's responsibility to collect the water level data from these two sites.

Progress/Results: ONGOING. Well and vegetation monitoring data from the South Florida Water Management District is available by request. Weather data is publicly available at DBHYDRO Browser (sfwmd.gov). The DWP weather station ID is WRWX.

Figure 12. SFWMD and STOPR well and SFWMD weather station locations at Disney Wilderness Preserve.



National Ecological Observatory Network (NEON)

Battelle. NEON Program HQ, Boulder, CO.

Duration: 2012 – present

Objectives: The National Science Foundation's National Ecological Observatory Network (NEON) is a continental-scale observation facility operated by Battelle to collect long-term open access ecological data to better understand how ecosystems are changing throughout the US. The Disney Wilderness Preserve (DWP) is one of NEON's 47 terrestrial field sites across 20 ecoclimatic domains. NEON has an additional 34 aquatic sites throughout the US.

Methods: NEON uses standardized data collection and processing methods at all field sites. As at all NEON terrestrial field sites, data is collected via three different methods: 1) airborne remote sensing, 2) automated instruments, and 3) observational sampling. NEON's data collection methods can be found at https://www.neonscience.org/data-collection.

<u>Airborne remote sensing</u>: Using payload sensors on light aircraft, surveys are conducted annually at each site during peak greenness to provide quantitative information on land cover and changes to ecological structure and chemistry (NeonScience.org). The primary sensors include

- 1. Discrete and full-waveform LiDAR, which provides three-dimensional structural landscape information.
- 2. Imaging spectrometer, which allows discrimination of land cover types and vegetation chemical content.
- 3. High-resolution digital camera for spatially accurate and detailed contextual information (NeonScience.org).

<u>Automated instruments</u>: A micrometeorological tower at all terrestrial sites, including DWP, collects continuous weather and climate data, including fluxes of carbon, water, and energy between the terrestrial ecosystem and the atmosphere (NeonScience.org). The tower location at the DWP is shown in Figure 13. Phenocams are mounted at the top and bottom of each tower to capture above- and below-canopy phenology (NeonScience.org). Soil sensors in an array near the tower measure soil chemical and physical properties at various depths and at the soil surface (NeonScience.org).

<u>Observational sampling</u>: Throughout the year, NEON scientists collect field data from permanent plots at DWP (Figure 13) and all other terrestrial sites. Data focuses on sentinel taxa that indicate ecosystem health and provide data relevant to public health (NeonScience.org). The sentinel taxa fall into six groups:

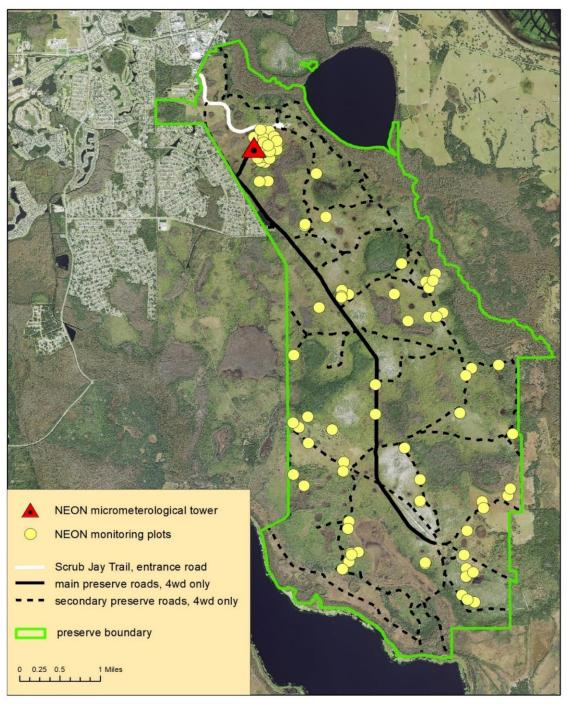
 Breeding land birds: Bird observations are made to capture interannual variation in avian abundance, diversity, and distribution (NeonScience.org). All bird species observed are recorded using point count methods

- Ground beetles: NEON field scientists collect beetles with pitfall traps distributed across the site. Traps are deployed every two weeks during the time of year when beetles are most active. Each beetle is identified to species or morphospecies. A subset of the beetles is DNA barcoded.
- 3. Terrestrial plants: NEON collects data on plant biomass and productivity, plant diversity, plant phenology, and plant chemical properties within permanent 40 x 40-meter plots distributed across terrestrial field sites. NEON field scientists conduct field sampling annually, but data frequency and schedule vary among the data types, reflecting the requirements of specific data products and protocols (Neonscience.org).
- 4. Small mammals: NEON defines small mammals as nocturnal, flightless, aboveground foragers, and weighing 5-600 grams. NEON uses Sherman box traps deployed for one-three consecutive nights for at least four times per year. For each captured small mammal, species, sex, age, reproductive status, weight, hind foot length and other species-specific measurements are recorded. Blood is drawn from some individuals for pathogen testing, and the presence and abundance of ticks on each individual is determined. Individuals are tagged, using either ear tags or Passive Integrated Transponder (PIT) tags. All data collection is conducted in the field for quick release of the animals after capture. NEON collects a subset of the trapped animals for use as voucher specimens. All handling and processing have been approved by Battle' Institutional Animal Care and Use Committee (IACUC). After field collection, NEON scientists conduct lab analyses for DNA sequencing and rodent-borne pathogen status.
- 5. Soil microbes: NEON collects different types of soil data at different frequencies (1-5 years) depending on the data type. For each sampling, three soil cores are taken from 10 permanent plots. Up to three sampling periods may occur within a sampling year during peak greenness and during seasonal transitions. Data collection and analyses produce the following data products: soil temperature, litter depth, moisture, pH, stable isotopes, and inorganic nitrogen pools and transformations; and soil microbe biomass, marker gene sequences, community composition, and metagenome sequences.
- 6. Ticks: NEON field scientists collect ticks using 1 m² drag cloths dragged around the perimeter of each 40x40m vegetation plot. Ticks that cling to the cloth are counted and categorized by species, sex, and life stage (neonscience.org). Testing for pathogens is conducted on a subset of the ticks, and a smaller subset are archived.

Progress/Results: ONGOING. NEON is a 30-year project with data collection at the Disney Wilderness Preserve proposed for the entire project period. All data collected from DWP and other NEON sites is publicly available online at https://data.neonscience.org/data-products.

As of March 2023, at least 78 papers have been published on studies using NEON data from DWP: Bogdziewicz et al. 2023, Chuckran et al. 2023, Ibanez et al. 2023, Lin et al. 2023, Parsons et al. 2023, Qui et al. 2023., Sanchez-Zapero et al. 2023a., Sanchez-Zapero et al. 2023b, Santos and Herndon 2023, Wang et al. 2023a, Wang et al. 2023b, Xu et al. 2023, Atkins et al. 2022a, Atkins et al. 2022b, Biazzo and Quintana-Ascencio 2022a, Biazzo and Quintana-Ascencio 2022b, Doby et al. 2022, Donnelly et al. 2022, Gallo 2022, Gobron et al. 2022, Jones 2022, Journe et al. 2022, Li et al. 2022, Marconi et al. 2022, Moon et al. 2022, Paull et al. 2022, Musinsky et al. 2022, Possinger et al. 2022, Qiu et al. 2022, Rishmawi et al. 2022, Robertson 2022, Sharma et al. 2022, Schweiger and Laliberte 2022, Tang et al. 2022, Ten Caten et al. 2022, Waterman et al. 2022, Ye et al. 2022, Yu et al. 2022, Yuan et al. 2022, Zhang et al. 2022, Ayres et al. 2021, Brown et al. 2021, Clark et al. 2021, Dynarski et al. 2021, Delwiche et al. 2021, Fiorella et al. 2021, Hantak et al. 2021, Kang et al. 2021, Liu et al. 2021, Messer and Raber 2021, Parker 2021, Parra 2021, Patel et al. 2021, Pinto and Cavender-Bares 2021, Qui et al. 2021a, Qui et al. 2021b., Stachewicz et al. 2021, Weinstein et al. 2021, Yu et al. 2021, Zhang et al. 2021, Brown et al. 2020, Egli 2020, Farella 2020, Fisher et al. 2020, Ritter 2020, Shu et al. 2020, Wang et al. 2020, Weinstein et al. 2020a, Weinstein et al. 2020b, Ayres 2019, Nave et al. 2019, Ritter et al. 2019, Sorensen 2019, Weiglein 2019, Gaynor et al. 2018, Kramer and Chadwick 2018, Hoekman et al. 2017, Ghabbour et al. 2015, and Loescher et al. 2014.





US Geological Survey, Albuquerque Seismological Laboratory, Albuquerque, NM.

Duration: 1997-present

Objectives: To maintain a seismic station in central Florida as part of the Global Seismograph Network (GSN). The objectives of the GSN are to provide real-time earthquake information for emergency response personnel, provide engineers with information about building and site response to strong shaking, and provide scientists around the world with high-quality data needed to understand earthquake processes and structure and dynamics of the solid earth.

Methods: The Disney Wilderness Preserve has one of over 100 GSN stations worldwide. The station ID is IU/DWPF and is located at the southern end of the Dorm Pond (Figure 14). Installation was conducted in 1997, and operation began in 1998. USGS installed IRIS Type II seismic sensors over a 162 m borehole. Data is transmitted real-time using satellite telemetry. Station data is available from the Incorporated Research Institutions for Seismology (IRIS) website: https://ds.iris.edu/ds/nodes/dmc/data/#requests.

Progress/Results: ONGOING. At least 15 publications have been produced using data from the DWPF station: Baer 2020, Ringler et al. 2020, Sobolev et al. 2020, Heyburn et al. 2018, Ritzwoller and Feng 2018, Tary et al. 2018, Ye et al. 2016, Ringler 2015, Groos et al. 2012, Ringler et al. 2012, Gonzalez et al. 2011, Liang 2008, Bensen et al. 2007, Gonzalez et al. 2007, and Fnais 2004.



Figure 14. Location of the USGS seismic station at Disney Wilderness Preserve.

Water quality monitoring on Reedy Creek and Lake Russell at the Disney Wilderness Preserve

Reedy Creek Improvement District (RCID), Lake Buena Vista, FL.

Duration: 1998-present

Objectives: Water quality monitoring for routine ecological health and urban impact assessment. Sampling is part of RCID's program for is watershed analysis, total maximum daily load, National Pollutant Discharge Elimination System, and surface water monitoring.

Methods: RCID Environmental Services performs water quality monitoring on two sampling sites, collected quarterly at the Disney Wilderness Preserve (Figure 15). Analyses include chlorophyll, bacteria, general chemistry, metals, pesticides, volatile organic compounds, semi-volatile organic compounds, and field parameters.

Progress/Results: ONGOING. Data is available from the Reedy Creek Improvement District by request.



Figure 15. Location of RCID water quality monitoring at Disney Wilderness Preserve.

Jeff Lewis Wilderness Preserve and John S. Phipps Preserve

Shorebird and seabird monitoring

Florida Fish & Wildlife Commission, Tallahassee, FL.

Duration: 2013 - present

Objectives: To determine the distribution, status, and trends of the 20 species of shorebirds and seabirds in Florida through long-term monitoring across the state. This project is part of FWC's Florida Shorebird Alliance, which consists of regional partnerships that work locally to survey and monitor important shorebird and seabird nesting sites.

Methods: FWC conducts monthly site visits in May through August of each year to determine the numbers of breeding pairs, nest locations, and outcomes as well as to determine the locations of brood-rearing habitat. Monitoring is conducted following FWC's Breeding Bird Protocol for Florida's Shorebirds and Seabirds (https://public.myfwc.com/crossdoi/shorebirds/PDF-files/BreedingBirdProtocol.pdf).

Progress/Results: ONGOING. Data is publicly available from FWC's Florida Shore Bird Database at https://public.myfwc.com/crossdoi/shorebirds/.

Saddle Blanket Scrub Preserve and Tiger Creek Preserve

Central Florida Water Initiative (CFWI) long-term wetland monitoring

Southwest Florida Water Management District, Bartow, FL.

Duration: 2021 - present

Objectives: To collect ground water and wetland vegetation data to inform regional water supply planning and regulations. The Central Florida Water Initiative (CFWI) is a collaborative water supply planning effort among the Florida Department of Environmental Protection, the Florida Department of Agriculture and Consumer Services, water management districts, water utilities, and other stakeholders in Orange, Osceola, Polk, Seminole, and Lake Counties. Southwest Florida Water Management District (SFWMD) is the CFWI monitoring lead for Polk County. SFWMD personnel will maintain the recorders at Tiger Creek Preserve and conduct the vegetation and soil monitoring. The project is currently planned for a duration of twenty years or more.

Methods: Tiger Creek and Saddle Blanket Scrub are two of 107 sites to be in established in the CFWI monitoring by 2025. Two surficial aquifer wells with continuous water level and rainfall recorders will be installed at each preserve, all four in uplands and within 50m of a wetland

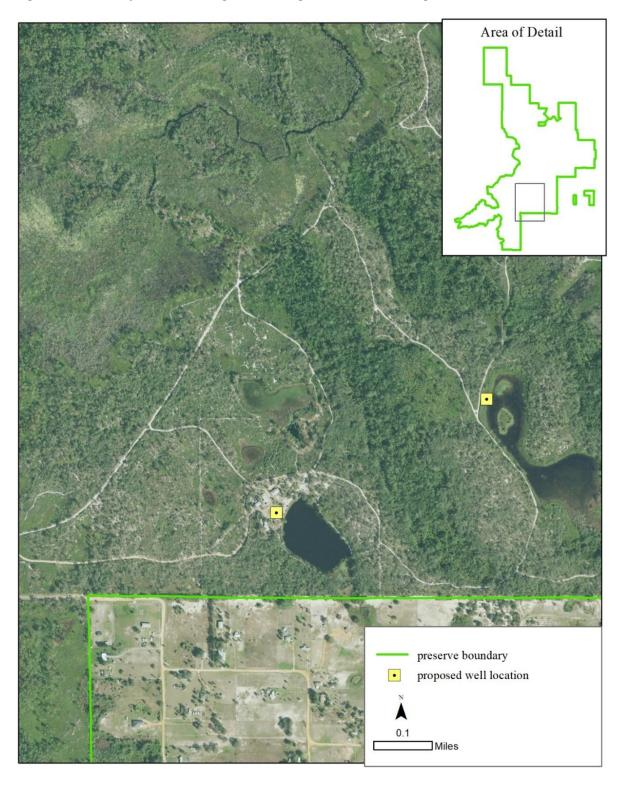
(Figures 16 and 17). In addition, vegetation and soil data will be collected every five years along transects extending across the wetlands. The soils and vegetation data will be used in conjunction with the surficial aquifer water level and rainfall data to determine trends in wetland boundaries and for calibration and verification of regional water models.

Progress/Results: ONGOING. SWFWMD completed installation of the wells in 2021. The vegetation monitoring transects were established in 2022. Data available by request from the Southwest Florida Water Management District.

Area of Detail preserve boundary proposed well location

Figure 16. Location of CWFI monitoring wells at Saddle Blanket Scrub Preserve.

Figure 17. Location of CFWI monitoring wells and vegetation transects at Tiger Creek Preserve.



REPORTS AND PUBLICATIONS

Apalachicola Bluffs and Ravines Preserve

O'Hanlon B.M., Bogan J.E., Godwin J.C., Hoffman M. et al. 2023. *Cryptosporidium serpentis* surveillance in free-ranging snakes to inform a reintroduction strategy for the eastern indigo snake. Journal of Wildlife Diseases 2023.

Rounsaville T. 2023. **Conservation of** *Magnolia ashei*. Project update to The Nature Conservancy, Kissimmee, FL.

Thomson R.E. 2023. Catalog of the Hydroptilidae (Insecta, Trichoptera). ZooKeys 1140:1-499.

Harrison E.J., McElroy B., and Willenbring J.K. 2022. **Quantifying rates of landscape unzipping.** Journal of Geophysical Research: Earth Surface 127, e2021JF00623.

Stansifer E.M. 2022. **Theory of the growth and shape of Laplacian stream networks.** Dissertation, Massachusetts Institute of Technology, Cambridge, MA.

Alqurashi A.S., Kerrigan J., and Savchenko K.G. 2021. **Morphological and molecular characterization of** *Langdonia walkerae* **sp.** *nov.* **infecting** *Aristida stricta* **and** *A. beyrichiana* **in longleaf pine-grassland ecosystems in the southeastern USA.** Fungal Systematics and Evolution 8:39–47.

Florida Natural Areas Inventory. 2021a. **Gopher tortoise survey of Apalachicola Bluffs and Ravines Preserve. Revised report to the Florida Fish and Wildlife Conservation Commission.** Florida Natural Areas Inventory, Tallahassee, FL.

Mossa J. and Chen Y-H. 2021. **Geomorphic response to historic and ongoing human impacts in a large lowland river**. Earth Surface Processes and Landforms 47:1550–1569.

Petuch E.J. and Breschauer D.P. 2021. **New fossil Scaphelline volutes from the Pliocene of Southern Florida.** The Festivus 53(2):101-108.

Starnes D.D. 2021. "It's about more than just the animals": Environmental politics of zoo-adjacent conservation(ists) in the U.S. Dissertation, University of Kentucky, Lexington, KY.

Bicha W., Chiu Y., Nakamura T., and Almquist D. 2020. **Unusual scorpionfly (Mecoptera: Panorpidae) collecting techniques.** Proceedings of the Entomological Society of Washington 122(4):1001-1004.

Piccolomini S.E. 2020. Evaluation of movement patterns and space use in reintroduced eastern indigo snakes (*Drymarchon couperi*) in the Florida Panhandle. Thesis, Auburn University, Auburn, AL.

Booher D.B. 2019. **Taxonomic clarification of two Nearctic** *Strumgenys* (Hymenoptera: **Formicidae).** Zootaxa 4664(3):401-411.

Folt B., McGowan C.P., Steen D.A., Piccolomini S. et al. 2019. **Modeling strategies and evaluating success during repatriations of elusive and endangered species.** Animal Conservation 23(3):273-285.

Gorchov D.L. 2019. High winter temperatures facilitate invasion of *Tradescantia fluminensis* in the Apalachicola River Floodplain. Southeastern Naturalist 18(1):76-98.

Harris S.C. and Rasmussen A.K. 2019. **Review of the** *Orthotrichia* (Trichoptera: Hydroptilidae) of Florida, with descriptions of previously unknown females of three species. Zoosymposia 14:215-230.

Lott T., Manchester S.R., and Corbett S.L. 2019. **The Miocene flora of Alum Bluff, Liberty County, Florida.** Acta Palaeobotanica 59(1):75-129.

Cohen Y., Devauchelle O., Seybold H., Yi R.S., Szymczak P. et al. 2018. Where do rivers grow? Path selection and growth in a harmonic field. arXiv:1408.8140.

McElroy B., Willenbring J., and Mohrig D. 2018. **Addressing time-scale-dependent erosion rates from measurement methods with censorship.** Geological Society of America Bulletin 130(3-4):381-395.

Schiefer T.L. 2018. First record of the introduced ambrosia beetle *Ambrosiophilus nodulosus* (Eggers) in Mississippi, with notes on the distribution of *Ambrosiodmus minor* (Stebbing) (Coleoptera: Curculionindae: Scolytinae). The Coleopterists Bulletin 72(2):384-385.

Bladow J.M., Bohner T., and Winn A.A. 2017. **Comparisons of demography and inbreeding depression in introduced and wild populations of an endangered shrub.** Natural Areas Journal 37(3):294-308.

Gompel N. 2017. A review of North American *Elonus* species, with description of *E. gruberi* n. sp. (Coleoptera: Tenebrionoidea: Aderidae). Zootaxa 4338(3):533-545.

Minogue P.J., Bohn K.K., Osiecka A., and Lauer D.K. 2017. Japanese climbing fern (*Lygodium japonicum*) management in Florida's Apalachicola bottomland hardwood forests. Invasive Plant Science and Management 3(3):246-252.

Yi R., Cohen Y., Devauchelle O., Gibbins G. et al. 2017. **Symmetric rearrangement of groundwater-fed streams**. Proceedings of the Royal Society A. 473:20170539.

Yi R., Cohen Y., Seybold H., Stansifer E. et al. 2017. **A free-boundary model of diffusive valley growth: theory and observation.** Proceedings of the Royal Society A 473:20170159.

Anderson R.S. 2016. A taxonomic revision of the genus *Lymantes* Schonherr, **1838** (Coleoptera: Curculionidae: Molytinae: Lymantini) in the United States of America. The Coleopterists Bulletin 70(1):111-124.

Deyrup M. 2015. A new species of *Myrmecina* (Hymenoptera: Formicidae) from southeastern North America. Florida Entomologist 98(4):1204-1206.

Hill J.V.G. 2015. Revision of the *Melanopus scudderi* (Orthoptera: Acrididae: Melanoplinae) species group and a preliminary investigation into the grasshopper fauna of the grasslands of the southeastern United States. Dissertation, Mississippi State University, Starkville, MS.

Kons H.L. and Borth R.J. 2015. A new species of *Catocala* (Lepidoptera: Noctuidae) from Florida. Bulletin of the Peabody Museum of Natural History 56(1):67-79.

McKee A.M., Calhoun D.L., Barichivich W.J., Spear S.F. et al. 2015. **Assessment of environmental DNA for detecting presence of imperiled aquatic amphibian species in isolated wetlands.** Journal of Fish and Wildlife Management 6(2):498-510.

Thomas M.D. 2015. A review of New World *Laemophloeus* Dejean: 3 Nearctic species. Insecta Mundi 0450:1-35.

Heupel A. 2014. Effects of stream impoundment and dam removal on aquatic insect communities in steephead ravines of the Apalachicola River Basin, Florida. Thesis, Florida Agricultural and Mechanical University, Tallahassee, FL.

Perez H.E. 2014. Do habitat and geographic distribution influence decreased seed viability in remnant populations of a keystone bunchgrass? Ecological Restoration 32(3):295-305.

Jackson D.R. and Franz R. 2013. **Crayfishes of the Apalachicola ravines, northern Florida: A search for the fireback crayfish,** *Cambarus pyronotus***. Southeastern Naturalist 12(3):534-551.**

Petroff A.P., Devauchelle O., Seybold H., and Rothman D.H. 2013. **Bifurcation dynamics of natural drainage networks.** Philosophical Transactions of the Royal Society A 371:20120365.

Devauchelle O., Petroff A.P., Seybold H.F., and Rothman D.H. 2012. **Ramification of stream networks.** Proceedings of the National Academy of Sciences Dec 2012, 109(51):20832-20836.

Harris S.C., Rasmussen A.K., and Denson D.R. 2012. **An annotated list of the caddisflies** (Trichoptera) of Florida: Part 1. The family Hydroptilidae, with descriptions of five new species. Insecta Mundi 0273:1-32.

Petroff A.P., Devauchelle O., Kudrolli A., and Rothman D.H. 2012. Four remarks on the growth of channel networks. Comptes Rendus Geoscience 344(1):33-40.

Somma L. A. 2011. **New collections and records for earwigs and scorpionflies in Florida.** Insecta Mundi 690.

Trusty J.L. and Ober H.K. 2011. **Determinants of successful groundcover restoration in forests of the southeastern United States.** Journal for Nature Conservation 19(1):34-42.

Devauchelle O., Petroff A.P., Lobkovsky A.E., and Rothman D.H. 2010. **Longitudinal profile of channels cut by springs.** Journal of Fluid Mechanics 667(25):38-47.

Jarzen D. M., Corbett S. L., and Manchester S.R. 2010. Palynology and paleoecology of the Middle Miocene Alum Bluff flora, Liberty County, Florida, USA. Palynology 34(2):261-286.

Morris A.B., Graham C.H., Soltis D.E., and Soltis P.S. 2010. Reassessment of phylogeographical structure in an eastern North American tree using Monmonier's algorithm and ecological niche. Journal of Biogeography 37(9):1657-1667.

Petroff A., Devauchelle O., Abrams D., Lobkovsky A. et al. 2010. **Geometry of valley growth.** Journal of Fluid Mechanics 673:245-254.

Slapcinsky J.L., Gordon D.R., and Menges E. 2010. Responses of rare plant species to fire in Florida's pyrogenic communities. Natural Areas Journal 30(1):4-19.

Stevenson D.J., Ravenscroft K.R., Zappalorti R.T., Ravenscroft M.D. et al. 2010. **Using a wildlife detector dog for locating eastern indigo snakes** (*Drymarchon couperi*). Herpetological Review 41(4):437-442.

Abrams D.M., Lobkovsky A.E., Petroff A.P., Straub K.M. et al. 2009. **Growth laws for channel networks incised by groundwater flow.** Nature Geoscience 2:193-196.

Epler J.H. 2009. More new distribution records for Florida water beetles (Coleoptera: Dytiscidae, Elmidae, Hydrophilidae, Scirtidae), with additional notes on *Scirtes oblongus* Guerin-Meneville. Insecta Mundi 0087:1-4.

Somma L.A. and Dunford J.C. 2009. **Records for** *Bittacus* **hangingflies and** *Panorpa* **scorpionflies (Mecoptera: Bittacidae and Panorpidae) in Florida.** Insecta Mundi 0084:1-6.

Blaustein R.J. 2008. Biodiversity hotspot: The Florida Panhandle. BioScience 58(9):784-790.

Edwards C.E., Soltis D.E., and Soltis P.S. 2008. **Using patterns of genetic structure based on microsatellite loci to test hypotheses of current hybridization, ancient hybridization and incomplete lineage sorting in** *Conradina***. Molecular Ecology 17(23):5157-5174.**

Morris A.B., Ickert-Bond S.M., Brunson D.B., Soltis D.E. et al. 2008. **Phylogeographical structure** and temporal complexity in American sweetgum. Molecular Ecology 17(17):3889-3900.

Beard K.H. and Depriest P.T. 2007. **Genetic variation within and among mats of the reindeer lichen**, *Cladina subtenuis*. The Lichenologist 28(2):171-182.

Dunford J.C., Kovarik P.W., Somma L.A., and Serrano D. 2007. **First state records for** *Merope tuber* (Mecoptera:Meropeidae) in Florida and biogeographical implications. Florida Entomologist 90(3):581-584.

Lobkovsky A.E., Smith B.E, Kudrolli A., Mohrig D.C. et al. 2007. **Erosive dynamics of channels incised by subsurface water flow.** Journal of Geophysical Research 112.

Kons H.L. Jr. and Borth R.J. 2006. **Contributions to a study of the diversity, distribution, habitat association, and phenology of the Lepidoptera of northern Florida.** North American Journal of Lepidoptera Biodiversity 1:1-231.

Atchley E. 2004. The effects of habitat alterations on growth and vitality of *Torreya taxifolia* **Arn. in northern Florida, USA: A dendrochronological study**. Thesis. University of Tennessee, Knoxville, TN.

Cox. A.C., Gordon D.R., Slapcinsky J.L., and Seamon G.S. 2004. **Understory restoration in longleaf pine sandhills.** Natural Areas Journal 24(1):4-14.

Kwit C., Horvitz C.C., and Platt W.J. 2004. **Conserving slow-growing, long-lived tree species: Input from the demography of a rare understory conifer,** *Taxus floridana*. Conservation Biology 18(2):432-443.

Pescador M.L., Rasmussen A.K., and Harris S.C. 2004. **Identification manual for the caddisfly (Tricoptera) larvae of Florida.** Department of Environmental Protection, Tallahassee, FL.

Rasmussen A.K. 2004. Species diversity and ecology of Trichoptera (caddisflies) and Plecoptera (stoneflies) in ravine ecosystems of northern Florida. Dissertation, University of Florida, Gainesville, FL.

Segraves K.A. and Pellmyr O. 2004. **Testing the "Out of Florida" hypothesis on the origin of cheating in the yucca-yucca moth mutualism.** Evolution 58:2266-2279.

Stallins J. and Griggs J. 2004. **Influence of historic upland silviculture on the composition of ravine forests along the Apalachicola River.** Natural Areas Journal 24(3):242-250.

Anderson L.C. 2002. *Liatris gholsonii* (Asteraceae: Eupatorieae), a new blazing star from the Apalachicola River Bluffs and Ravines in Florida. SIDA, Contributions to Botany 20(1):97-103.

Rasmussen A.K. and Pescador M. 2002. **A Guide to the Megaloptera and aquatic Neuroptera of Florida.** Florida Department of Environmental Protection, Tallahassee, FL.

Vaughn E. 2001. The Apalachicola Bluffs and Ravines Preserve in north Florida: a longleaf pine and wiregrass restoration project. Restoration and Reclamation Review 7(1).

Kwit C. 2000. Habitat and demography of understory trees in mixed species hardwood forests in northern Florida, United States of America. Dissertation, Louisiana State University, Shreveport, LA.

Pescador M., Rasmussen A., and Richard B. 2000. **A Guide to the Stoneflies (Plecoptera) of Florida.** Florida Department of Environmental Protection, Division of Water Resource Management, Tallahassee, FL.

Schwartz M.W., Hermann S.M., and van Mantgem P.J. 2000. Estimating the magnitude of decline of the Florida torreya. Biological Conservation 95:77-84.

Schwartz M.W., Hermann S.M., and van Mantgem P.J. 2000. **Population persistence in Florida torreya: comparing modeled projections of a declining coniferous tree.** Conservation Biology 14:1023-1033.

Moulton S.R. and Harris S.C. 1999. **Redescriptions of the** *Oxyethira aeola* **group species in North America (Trichoptera: Hydroptilidae): Clarifications of a taxonomic enigma.** American Benthological Society 18(4):545-552.

Schwartz M.W. and Hermann S.M. 1999. Is slow growth of the endangered *Torreya taxifolia* normal? Journal of the Torrey Botanical Society 126:307-312.

Gordon D.R. and Rice K. 1998. **Patterns of differentiation in wiregrass (***Aristida beyrichiana***): Implications for restoration efforts.** Restoration Ecology 6(2):166-174.

Harris S.C., Pescador M.L., and Rasmussen A.K. 1998. **Two new species of microcaddisflies in northern Florida**. Florida Entomologist 81(2):221-224.

Kwit C., Platt W.J., Geaghan J.P., and Schwartz M.W. 1998. **The distribution of tree species in steepheads of the Apalachicola River Bluffs.** Journal of the Torrey Botanical Society 125(4):309-318.

Seamon G. 1998. A longleaf pine sandhill restoration in northwest Florida. Restoration and Management Notes 16(1):46-50.

Hattenbach M.J., Gordon D.R., Seamon G.S., and Studenmund R.G. 1997. **Development of direct seeding techniques to restore native groundcover in a sandhill ecosystem.** Proceedings of the Longleaf Pine Restoration Session, Meeting of the Society for Ecological Restoration and Longleaf Alliance.

Isom P.S. 1997. Pollination transfer between and within three translocated populations of the endangered mint, *Conradina glabra*, at the Apalachicola Bluffs and Ravines Preserve, Liberty County, Florida. The Nature Conservancy, Bristol, FL.

Gordon D.R. 1996. **Apalachicola rosemary (***Conradina glabra***) reintroduction.** Pages 417-422 in Falk A., Millar C.I., and Olwell M., editors. Restoring Diversity: Strategies for Reintroduction of Endangered Plants. Island Press.

Gordon D.R. 1996. Experimental translocation of the endangered shrub, Apalachicola rosemary (*Conradina glabra*). Biological Conservation 77:19-26.

Schwartz M., Porter D., Hermann S., and Strobel S. 1996. **The occurrence of** *Pestalotiopsis microspora* **on** *Torreya taxifolia***.** Plant Disease 80(5):600.

Kwit C. and Platt W. 1995. The steephead habitat of *Taxus floridana* Nutt. (Taxaceae), a 'Rare' evergreen coniferous shrub. The Nature Conservancy, Bristol, FL.

Lee J., Clardy J., Yang X., Strobel G. et al. 1995. **The relationship between an endangered North American tree and an endophytic fungus.** Chemistry and Biology 2(11):1-7.

Schwartz M., Hermann S., and Vogel C. 1995. **The catastrophic loss of** *Torreya taxifolia*: **Assessing environmental induction of disease hypothesis.** Ecological Applications 5(2):501-516.

Flowers R.W., Furth D.G., and Thomas M.C. 1994. **Notes on the distribution and biology of some Florida leaf beetles (Coleoptera: Chrysomelidae).** The Coleopterists Bulletin 48(1):79-89.

Walters T., Decker-Walters D., and Gordon D.R. 1994. **Restoration considerations for wiregrass** (*Aristida stricta*): Allozymic diversity of populations. Conservation Biology 8:581-585.

Folk M. 1993. **Gopher tortoise and Sherman's fox squirrel densities in sandhill communities on three TNC preserves in Florida.** The Nature Conservancy, Kissimmee, FL.

Gordon D.R. 1993. **Population differentiation in wiregrass: A reciprocal transplant experiment.** The Nature Conservancy, Maitland, FL.

Redmond A. and Platt W. 1993. **Population ecology of the Florida yew.** Proceedings of the International Yew Resources Conference, March 12-13, 1993.

Schwartz M. 1993. Allozyme variation of the endangered Florida torreya (*Torreya taxifolia*). Canadian Journal of Forest Research 23(12):2598-2602.

Schwartz M.W. and Hermann S.M. 1993. **The continuing population decline of** *Torreya taxifolia* **Arn**. Bulletin of the Torrey Botanical Club 120(3):275-278.

Strobel G., Stierle A., and Hess W.M. 1993. **Taxol formation in yew -** *Taxus*. Plant Science 92:1-12.

Bryant J.D., MacFadden B.J., and Mueller P.A. 1992. Improved chronologic resolution of the Hawthorn and the Alum Bluff Groups in northern Florida: Implications for Miocene chronostratigraphy. Geological Society of America Bulletin 104:208-218.

Seamon P. and Myers R. 1992. Propagating wiregrass from seed. Palmetto 12(4):6-7.

Aker W.H. 1971. Planktonic foraminifera and biostratigraphy of some Neogene formations, Northern Florida and Atlantic coastal plain. Dissertation, Tulane University, New Orleans, LA.

Blowing Rocks Preserve

Harris R.J., Arrington D., Porter D., and Lovko V. 2020. **Documenting the duration and chlorophyll pigments of an allochthonous** *Karenia brevis* bloom in the Loxahatchee River Estuary (LRE), Florida. Harmful Algae 97:101851.

Wetterer J.K., Deyrup M.A., and Bryant A. 2018. **Spread of the non-native trap-jaw ant Anochetus mayri (Hymenoptera: Formicidae) in Florida.** Transactions of the American Entomological Society 144(2).

Roberts R., Richardson D., and Hedgepeth M. 2017. **Tropical hammocks of Florida: A historical and contemporary perspective.** Florida Scientist 80(2/3):77-116.

Marshall F.E., Banks K., and Cook G.S. 2014. **Ecosystem indicators for southeast Florida beaches.** Ecological Indicators 44:81-91.

Williams J.K. and Debelica A. 2008. **Analysis of the completeness of vascular plant records in Florida.** Journal of the Botanical Research Institute of Texas 2(9):1363-1371.

Stewart K.R. 2007. **Establishment and growth of a sea turtle rookery: the population biology of the leatherback in Florida.** Dissertation, Duke University, Durham, NC.

Missimer T.M. and Maliva R.G. 2005. **Diagenesis of the Anastasia Formation in eastern coastal Florida: Beachrock or bed-scale cementation.** Gulf Coast Association of Geological Societies Transactions 55:543-553.

Gordon D.R., Miller A., Renda M., and Slapcinsky J.L. 2001. **Florida native turfgrass investigation.** The Nature Conservancy, Maitland, FL.

Lockhart C., Austin D., and Downey L. 1999. **Invasion of carrotwood in Florida natural areas.** Natural Areas Journal 19(3):254-262.

Steinitz M.J., Salmon M., and Wyneken J. 1998. **Beach renourishment and loggerhead turtle reproduction: a seven-year study at Jupiter Island, Florida.** Journal of Coastal Research 14(3):1000-1013.

Randall J.M., Lewis R.R., and Jensen D.B. 1997. **Ecological Restoration.** Pages 205-219 in Simberloff D., Schmitz D.C., and Brown T.C., editors. Strangers in Paradise. Island Press, Washington, D.C.

Lockhart C.S., Austin D.F., Jones W.E., and Downey L.A. 1999. **The invasion of carrotwood** (*Cupaniopsis anacardioides*) in natural areas. A report to the Florida Department of Environmental Protection, Aquatic Plants Lab, Tallahassee, FL.

Steinitz M.J. 1996. The effects of beach renourishment on the nesting behavior and hatching success of the loggerhead sea turtle on Jupiter Island, Florida: A seven-year study. Thesis, Florida Atlantic University, Boca Raton, FL.

Renda M.T. and Rodgers H.L. 1995. **Restoration of tidal wetlands along the Indian River Lagoon.** Bulletin of Marine Science 57:283-284.

Folk M. 1992. Wildlife use of restored areas at Blowing Rocks, Preserve. Resource Management Notes 4(4):3-4.

Richardson D., Roberts R., and Woodbury R. 1992. **The vegetation of Blowing Rocks Preserve, Jupiter Island, Florida**. Florida Scientist 55(3):136-156.

Vare C.N. 1991. A survey, analysis, and evaluation of the nearshore reefs situated off Palm Beach County, Florida. Thesis, Florida Atlantic University, Boca Raton, FL.

Cox A.C. 1988. Distribution and species composition of tree islands in Martin and Palm Beach Counties. Dissertation, Florida Atlantic University, Boca Raton, FL.

Lovejoy D.W. 1983. The Anastasia Formation in Palm Beach and Martin counties, Florida. Miami Geological Society Memoir 3:58-72.

Borkowski T.V. 1974. **Growth, mortality and productivity of south Floridian Littorinidae (Gastropoda: Prosobranchia).** Bulletin of Marine Science 24:409-438.

Voss N.A. 1959. Studies on the pulmonated gastropod *Siphonaria pectinate* (Linnaeus) from the southeast coast of Florida. Bulletin of Marine Science 9(1):84-99.

Calhoun Spigelia Preserve

Florida Natural Areas Inventory. 2021b. **Gentian Pinkroot (Spigelia gentianoides) Monitoring Report**. Report to the US Fish and Wildlife Service, Tallahassee, FL.

Florida Natural Areas Inventory. 2021d. **Status survey of gentian pinkroot (***Spigelia gentianoides***) and damage assessment following Hurricane Michael; Jackson, Washington, and Calhoun Counties, Florida – Annual Report.** Report to the Florida Forest Service, Tallahassee, FL.

Disney Wilderness Preserve

Bogdziewicz M., Aravena Acuna M.-C., Andrus R. et al. 2023. Linking seed size and number to trait syndromes in trees. Global Ecology and Biogeography 32:683–694.

Chuckran P.F., Flagg C., Propster J., Rutherford W.A. et al. 2023. **Edaphic controls on genome size and GC content of bacteria in soil microbial communities.** Soil Biology and Biochemistry 178, 108935.

Ibanez I., Petri L., Barnett D.T., Beaury E.M. et al. 2023. **Combining local, landscape, and regional geographies to assess plant community vulnerability to invasion impact.** Ecological Applications, e2821.

Lin W., Yuan H., Dong W., Zhang S. et al. 2023. **Reprocessed MODIS Version 6.1 leaf area index dataset and its evaluation for land surface and climate modeling.** Remote Sensing 15(7), 1780.

Parsons A.W., Clark J.S., and Kays R. 2023. **Monitoring small mammal abundance using NEON data: are calibrated indices useful?** Journal of Mammalogy 104(2):292-302.

Qiu T., Bell A.J., Swenson J.J., and Clark J.S. 2023. **Habitat-trait interactions that control response to climate change: North American ground beetles (Carabidae).** Global Ecology and Biogeography 2023:1-15.

Robertson K., Simonson E.M., Ramirez-Bullon N.R., Poulter B. et al. 2023. **Effects of pixel** resolution, mapping window size, and spectral species classification on remote sensing of plant beta diversity using BioDivMapR and hyperspectral imagery. Manuscript in preparation.

Sanchez-Zapero J., Camacho F., Martinez-Sanchez E., Gorrono J. et al. 2023. **Global estimates of surface albedo from Sentinel-3 OLCI and SLSTR data for Copernicus Climate Change Service: Algorithm and preliminary validation.** Remote Sensing of Environment 287, 113460.

Sanchez-Zapero J., Martinez-Sanchez E., Camacho F., Wang Z. et al. 2023. **Surface Albedo VALedation (SALVAL) platform: Towards CEOS LPV Validation Stage 4 – Application to three global albedo climate data records.** Remote Sensing 15, 1081.

Santos F. and Herndon E. 2023. **Plant-soil relationships influence observed trends between manganese and carbon across biomes.** Global Biogeochemical Cycles, e2022GB007412.

Wang C., Jia D., Lei S., Numata I. et al. 2023a. Accuracy assessment and impact factor analysis of GEDI leaf area index product in temperate forest. Remote Sensing 15, 1535.

Wang J., Yan K., Gao S., Pu J. et al. 2023b. **Improving the quality of MODIS LAI products by exploiting spatiotemporal correlation information.** IEEE Transactions on Geoscience and Remote Sensing, doi: 10.1109/TGRS.2023.3264280.

Xu Y., Ding S., Chen P., Tang H. et al. 2023. **Horizontal geolocation error evaluation and correction on full-waveform LiDAR footprints via waveform matching**. Remote Sensing 15(3), 778.

Armstrong S., Khandelwal P., Padalia D., Senay G. et al. 2022. **Attention-based convolutional capsules for evapotranspiration estimation at scale.** Environmental Modelling & Software 152, 105366.

Atkins J.W., Stovall A.E.L., and Silva C.A. 2022. **Open-source tools in R for forestry and forest ecology**. Forest Ecology and Management 503, 119813.

Atkins J.W., Walter J.A., Stovall A.E.L., Fahey R.T. et al. 2022. **Power law scaling relationships link canopy structural complexity and height across forest types.** Functional Ecology 36:713–726.

Babaeian E., Paheding S., Siddique, Devabhaktuni V.K. et al. 2022. **Short- and mid-term forecasts of actual evapotranspiration with deep learning.** Journal of Hydrology 612, Part A, 128078.

Biazzo I. 2022. **Treefrog responses to prescribed fire in a central Florida pine flatwoods-marsh complex.** Project update report to The Nature Conservancy, Kissimmee, FL.

Biazzo I.N. and Quintana-Ascencio P.F. 2022. Canopies, the final frog-tier: exploring responses of a specialist treefrog to prescribed fire in a pyrogenic ecosystem. Fire Ecology 18, 24.

Biazzo I. and Quintana-Ascencio P.F. 2022. **Potential mechanisms of population decline: anuran responses to prescribed fire.** Final Report to the Joint Fire Science Program. JFSP Project ID: 19-1-01-27.

Doby J.R., Daijang L., Folk R.A., Siniscalchi C.M. et al. 2022. **Aridity drives phylogenetic diversity and species richness patterns of nitrogen-fixing plants in North America.** Global Ecology and Biogeography 31:1630–1642.

Donnelly A., Yu R., Jones K., Belitz M. et al. 2022. Exploring discrepancies between in situ phenology and remotely derived phenometrics at NEON sites. Ecosphere 22(23), e3912.

Gallo A.C. 2022. Tracing sources of soil organic matter through time, across ecosystems, and down soil profiles. Dissertation, Oregon State University, Corvallis.

Gobron N., Morgan O., Adams J., Brown L.A. et al. 2022. **Evaluation of Sentinel-3A and Sentinel-3B ocean land colour instrument green instantaneous fraction of absorbed photosynthetically active radiation.** Remote Sensing of Environment 270, 112850.

Jones A.B. 2022. **Utilization of blow files (Phormia regina) as vertebrate resource diversity indicators.** Thesis, Purdue University, West Lafayette, LA.

Journe V., Andrus R., Aravena M.-C., Ascoli D. et al. 2022. **Globally, tree fecundity exceeds productivity gradients.** Ecology Letters 2022(00):1-12.

Khan H. 2022. Investigating depressional features associated with sinkholes in deep-seated interstratal karst using near-surface seismic reflection techniques in central Florida. Thesis, Florida Atlantic University, Boca Raton, FL.

Li S., Fang H., Zhang Y., and Wang Y. 2022. **Comprehensive evaluation of global CI, FVC, and LAI products and their relationships using high-resolution reference data**. Science of Remote Sensing 2022, 1000066.

Marconi S., Weinstein B.G., Zou S., Bohlman S.A. et al. 2022. **Continental-scale hyperspectral tree species classification in the National Ecological Observatory Network.** Remote Sensing of Environment 282(1), 113264.

Musinsky J., Goulden T., Wirth G., Leisso N. et al. 2022. **Spanning scales: The airborne spatial and temporal sampling design of the National Ecological Observatory Network.** Methods in Ecology and Evolution 13:1866-1884.

Moon M., Richardson A.D., Milliman T., and Friedl M.A. 2022. **A high spatial resolution land surface phenology dataset for AmeriFlux and NEON sites.** Scientific Data 9, 448.

Paull S.H. 2022. Tick abundance, diversity and pathogen data collected by the National **Ecological Observatory Network.** Gigabyte 2022:1-11.

Possinger A.R., Heckman K.A., Bowman M.M., Gallo A.C. et al. 2022. Lignin and fungal abundance modify manganese effects on soil organic carbon persistence at the continental scale. Geoderma 425, 116070.

Qiu, T., Andrus, R., Aravena, MC., Ascoli D. et al. 2022. Limits to reproduction and seed sizenumber trade-offs that shape forest dominance and future recovery. Nature Communications 13, 2381.

Rishmawi K., Huang C., Schleeweis K., and Zhan X. 2022. **Integration of VIIRS observations with GEDI-Lidar measurements to monitor forest structure dynamics from 2013 to 2020 across the conterminous United States.** Remote Sensing 14, 2320.

Robertson K. 2022. Linking fire and biodiversity – Development of SBG remote sensing applications. Interim report for NASA grant 80NSSC21K1956. Tall Timbers Research Station, Tallahassee, FL.

Sharma S., Andrus R., Bergeron Y., and Clark J.S. 2022. **North American tree migration paced by climate in the West, lagging in the East. Proceedings of the National Academy of Sciences** 119(3), e2116691118.

Schweiger A. and Laliberte E. 2022. **Plant beta-diversity across biomes captured by imaging spectroscopy.** Nature Communications 13, 2767.

Tang W., Qin J., Yang K., Jiang Y. et al. 2022. **Mapping long-term and high-resolution global gridded photosynthetically active radiation using the ISCCP H-series cloud product and reanalysis data.** Earth System Science Data 14:2007–2019.

Ten Caten C., Holian L., and Dallas T. 2022. **Weak but consistent abundance-occupancy relationships across taxa, space and time.** Global Ecology and Biogeography 31(5):968-977.

Waterman T., Bragg A.D., Katul G., and Chaney N. 2022. **Examining parameterizations of potential temperature variance across varied landscapes for use in earth system models.** Journal of Geophysical Research: Atmosphere 127, e2021JD036236.

Ye C., Huang W., Hall S.J., and Hu S. 2022. **Association of organic carbon with reactive iron oxides driven by soil pH at the global scale.** Global Biogeochemical Cycles 36(1), e2021GB007128.

Yu W., Huang W., Weintraub-Leff S., and Hall S.J. 2022. Where and why do particulate organic matter (POM) and mineral-associated organic matter (MAOM) differ among diverse soils. Soil Biology and Biochemistry 172, 108756.

Yuan K., Zhu Q., Li F., Riley W.J. et al. 2022. **Causality guided machine learning model on wetland CH₄ emissions across global wetlands.** Agricultural and Forest Meteorology 324, 109115.

Zhang Y., Freedman Z.B., Hartemink A.E., Whitman T. et al. 2022. **Characterizing soil microbial properties using MIR spectra across 12 ecoclimatic zones.** Geoderma 409(1), 115647.

Ayres E., Colliander A., Cosh M.H., Roberti J.A. et al. 2021. Validation of SMAP soil moisture at terrestrial National Ecological Observatory Network (NEON) sites show potential for soil moisture retrieval in forested areas. IEEE Journal of Selected Topics in Applied Earth Observations and Remote Sensing, Vol. 14.

Brown L.A., Fernandes R., Djamai N., Meier C. et al. 2021. **Validation of baseline and modified Sentinel-2 Level 2 Prototype Processor leaf area index retrievals over the United States.** ISPRS Journal of Photogrammetry and Remote Sensing 175:71-87.

Clark J.S., Andrus R., and Zloten R. 2021. **Continent-wide tree fecundity driven by indirect climate effects.** Nature Communications 12, 1242.

Davila A. and Bohlen P.J. 2021. **Hydro-ecological controls on soil carbon storage in subtropical freshwater depressional wetlands.** Wetlands 41, 66.

De Jesus C., Bhosale C., Wilson K., White Z. et al. 2021. **Reptile host associations of** *Ixodes scapularis* in Florida and implications for *Borrelia* spp. ecology. Pathogens 10, 999.

Delwiche K.B., Knox S.H., Malhotra A., Fluet-Chouinard E. et al. 2021. **FLUXNET-CH4: A global, multi-ecosystem dataset and analysis of methane seasonality from freshwater wetlands.** Earth System Science Data, 13:3607–3689.

Dynarski K.A., Soper F.M., Reed S.C., Wieder W.R. et al. 2021. **Patterns and controls of foliar nutrient stoichiometry and flexibility across United States forests.** Ecology 104, e3909.

Fiorella R.P., Good S.P., Allen S.T., Guo J. et al. 2021. **Calibration strategies for detecting macroscale patterns in NEON atmospheric carbon isotope observations.** JGR Biogeosciences 126(33), e2020JG005862.

Hantak M.M., McLean B.S., Li D., and Guralnick R.P. 2021. **Mammalian body size is determined by interactions between climate, urbanization, and ecological traits.** Communications Biology 4, 972.

Kang Y., Ozdogan M., Gao F., Anderson M.C. et al. 2021. A data-driven approach to estimate leaf area index for Landsat images over the contiguous US. Remote Sensing 258, 112383.

Liu A., Cheng X., and Chen Z. 2021. **Performance evaluation of GEDO and ICESat-2 laser altimeter data for terrain and canopy height retrievals.** Remote Sensing of Environment 264, 112571.

Messer P.W. and Raber B.T. 2021. A review of Neartic Selenophorus Dejean (Coleoptera: Carabidae: Harpalini) north of Mexico with new species, new synonyms, range extensions, and a key. Coleopterists Bulletin 75(1):9-55.

Parker S. 2021. Monitoring landscape and spectral dynamics of subtropical freshwater wetlands that have undergone hydrological restoration. Thesis, University of Central Florida, Orlando, FL.

Parra A.S. 2021. Quantifying and understanding vegetation change in the conterminous United States using geospatial data. Dissertation, University of Nevada, Reno, NV.

Patel K.F., Fansler S.J., Campbell T.P., Bond-Lamberty B. et al. 2021. **Soil texture and environmental conditions influence the biogeochemical responses of soils to drought and flooding.** Communications Earth & Environment 2, 127.

Patel K.F., Smith A.P., Bond-Lamberty B., Fansler S.J. et al. 2021. **Spatial access and resource limitations control carbon mineralization in soils.** Soil Biology and Biochemistry 162, 108427.

Pinto J.N. and Cavender-Bares J. 2021. **Predicting species distributions and community composition using satellite remote-sensing predictors**. Scientific Reports 11, 16448.

Qui T., Sharma S., Woodall C.W., and Clark J.S. 2021. **Niche shifts from trees to fecundity to recruitment that determine species response to climate change.** Frontiers in Ecology and Evolution 9, 719141.

Qiu T., Aravena M.-C., Andrus R., and Clark J.S. 2021. Is there tree senescence? The fecundity evidence. Proceedings of the National Academy of Sciences 118, e2106130118.

Stachewicz J.D., Fountain-Jones N.M., Koontz A., Woolf H. et al. 2021. **Strong trait correlation and phylogenetic signal in North American ground beetle (Carabidae) morphology**. Ecosphere 21(11), e03832.

Weinstein B.G., Marconi S., Bohlman S.A., Zare A. et al. 2021. A remote sensing derived data set of 100 million individual tree crowns for the National Ecological Observatory Network. eLife 10, e62922.

Yang X., Sun H., Yang Y., Liu Y. et al. 2021. Recent progress in multi-scaling modeling and simulation of flow and solute transport in porous media. WIREs Water 2021: e1561.

Yu W., Weintraub S.R., and Hall S.J. 2021. **Climatic and geochemical controls on soil carbon at the continental scale: interactions and thresholds**. Global Biogeochemical Cycles 35(3), e2020GB006781.

Zhang H., Dong X., Baike X., Xin X. et al. 2021. **Retrieving high-resolution surface photosynthetically active radiation from the MODIS and GOES-16 ABI data**. Remote Sensing of Environment 260, 112436.

Baer A.M. 2020. **Improvements in data quality in LIGO.** Thesis, Christopher Newport University, Newport News, VA.

Brown L.A., Meier C., Morris H., Pastor-Guzman J. et al. 2020. **Evaluation of global leaf area index and fraction of absorbed photosynthetically active radiation products over North America using Copernicus Ground Based Observations for Validation data**. Remote Sensing of Environment 247, 111935.

Comas X., Gutiérrez F., Zarroca M., Roqué C. et al. 2020. Investigating sinkholes related to a deep-seated interstratal karst in the Disney Wilderness Preserve (Florida) using an array of near-surface geophysical methods. Poster presented at the AGU Fall Meeting, 1-17 December 2020.

Egli L., LeVan K.E., and Work T.T. 2020. **Taxonomic error rates affect interpretations of a national-scale ground beetle monitoring program at National Ecological Observatory Network sites.** Ecosphere 11(4), e03035.

Farella M. 2020. Evaluating soil microbial communities and foliar nitrogen across complex landscapes: insights into terrestrial biogeochemical cycles. Dissertation, University of Arizona, Tucson, AZ.

Fisher J.B., Lee B., Purdy A.J., Halverson G.H. et al. 2020. **ECOSTRESS: NASA's next generation mission to measure evapotranspiration from the International Space Station.** Water Resources Research 56(4).

Lucardi R.D., Wallace L.E., and Ervin G.N. 2020. Patterns of genetic diversity in a highly invasive species: Cogongrass (*Imperata cylindrica*) expansion in the invaded range of the southern United States (US). Plants 9(4), 423.

Onisko A.L. 2020. **Biology and management of two invasive** *Scleria* **species:** *Scleria lacustris* **and** *Scleria macrocarpa*. Thesis, University of Florida, Gainesville, FL.

Ringler A.T., Steim J., Wilson D.C., Widmer-Schnidrig R. et al. 2020. **Improvements in seismic resolution and current limitations in the Global Seismographic Network.** Geophysical Journal International 220(1):508-521.

Ritter F. 2020. **The ecohydrological impacts of secondary precipitation processes.** Thesis, University of Illinois at Chicago, IL.

Shu S., Jain A.K., and Kheshgi H.S. 2020. Investigating wetland and nonwetland soil methane emissions and sinks across the contiguous United States using a land surface model. Global Biogeochemical Cycles 34(7).

Smith L.M., Oxenrider K.J., Hayman R.B., and Gore J.A. 2020. **Refining the distribution of Rafinesque's big-eared bat in Florida.** Southeastern Naturalist 19(3):38-44.

Sobolev G.A., Zahrzhevskaya N.A., Migunov I.N., Sobolev D.G. et al. 2020. **Effect of magnetic storms on low-frequency seismic noise.** Physics of the Solid Earth 56(3):291-315.

Wang Z., Chlus A., Geygan R., Ye Z. et al. 2020. Foliar functional traits from imaging spectroscopy across biomes in eastern North America. New Phytologist 228:494-511.

Weinstein B.G., Graves S.J., Marconi S., Singh A. et al. 2020. A benchmark dataset for individual tree crown delineation in co-registered airborne RGB, LiDAR and hyperspectral imagery from the National Ecological Observation Network. bioRxiv 2020.11.16.385088.

Weinstein B.G., Marconi S., Aubry-Kientz M., Vincent G. et al. 2020. **DeepForest: A Python package for RGB deep learning tree crown delineation.** Methods in Ecology and Evolution 11:1743–1751.

Ayres E. 2019. **Quantitative guidelines for establishing and operating soil archives.** Soil Science Society of America 83:973-981.

Hinkle R., Benscoter B., Comas X., Sumner D. et al. 2019. **Carbon dynamics of the Greater Everglades watershed and implications of climate change. Final Project Report (7/1/2012-6/30/2019).** USDOE Office of Science, Biological and Environmental Research (SC-23).

McClellan M.D. 2019. Using hydrogeophysical methods for investigating carbon dynamics in the Greater Everglades watershed: Implications for the spatial and temporal variability in carbon stocks and biogenic gas fluxes. Dissertation, Florida Atlantic University, Boca Raton, FL.

Nave L.E., Covarrubias Ornelas A., Drevnick P.E., Gallo A. et al. 2019. **Carbon-mercury interactions in spodosols assessed through density fractionation, radiocarbon analysis, and soil survey information.** Soil Science Society of America Journal 83(1):190-202.

Ritter F., Berkelhammer M., and Beysens D. 2019. **Dew frequency across the US from a network of** *in situ* **radiometers.** Hydrology and Earth System Sciences 23(2):1179-1197.

Sorensen J.W. 2019. **Disturbance ecology of soil microbial communities in response to the Centralia, PA coal fire.** Dissertation, Michigan State University, East Lansing, MI.

Weiglein T.L. 2019. A continental-scale investigation of factors controlling the vulnerability of soil organic matter in mineral horizons to decomposition. Thesis, Virginia Polytechnic Institute and State University, Blacksburg, VA.

Gaynor M.L., Ng J., and Laport R.G. 2018. **Phylogenetic structure of plant communities: Are polyploids distantly related to co-occurring diploids.** Frontiers in Ecology and Evolution 6, 52.

Hernandez F.A., Parker B.M., Pylant C.L., Smyser T.J. et al. 2018. **Invasion ecology of wild pigs** (*Sus scrofa*) in Florida, USA: The role of humans in the expansion and colonization of an invasive wild ungulate. Biological Invasions 20:1865-1880.

Heyburn R., Nippress S.E.J., and Bowers D. 2018. **Seismic and hydroacoustic observations from underwater explosions off the east coast of Florida**. Bulletin of the Seismological Society of America 108(6):3612-3624.

Kramer M.G. and Chadwick O.A. 2018. Climate-driven thresholds in reactive mineral retention of soil carbon at the global scale. Natural Climate Change 8:1104-1108.

Ritzwoller M. H. and Feng L. 2018. **Overview of pre- and post-processing of ambient-noise correlations.** Pages 160-189 in Nakata N., Gualtieri L., and Fichtner A., editors. Seismic Ambient Noise. Cambridge University Press.

Tary J.B., Herrera R.H., and van der Baan M. 2018. **Analysis of time-varying signals using continuous wavelet and synchrosqueezed transforms**. Philosophical Transactions of the Royal Society A: Mathematical, Physical, and Engineering Sciences 376, 2126.

Wilson J.D. 2018. Modeling microseism generation by inhomogeneous ocean surface waves in Hurricane Bonnie using non-linear wave equation. Remote Sensing 10(10), 1624.

Yan Z., Wang T., Wang L., Yang X. et al. 2018. **Microscale water distribution and its effects on organic carbon decomposition in unsaturated soils.** Science of the Total Environment 644:1036-1043.

Bailey V.L., Smith A.P., Tfaily M., Fansler S.J. et al. 2017. **Differences in soluble organic carbon chemistry in pore waters sampled from different pore size domains.** Soil Biology & Biochemistry 107:133-143.

Hoekman D., LeVan K.E., Ball G.E., Browne R.A. et al. 2017. **Design for ground beetle abundance and diversity sampling within the National Ecological Observatory Network.** Ecosphere 8(4), e01744.10.1002/ecss2.1744.

Huber A. 2017. **Mucking about: Hydrologic regime and soil carbon storage in restored subtropical wetlands.** Thesis, University of Central Florida, Orlando, FL.

McClellan M., Comas X., Benscoter B., Hinkle R. et al. 2017. **Estimating belowground carbon stocks in isolated wetlands of the Northern Everglades watershed, central Florida, using ground penetrating radar and aerial imagery.** Journal of Geophysical Research: Biogeosciences 122(11):2804-2816.

Raper D. and Bush M. 2017. A test of *Sporormiella* representation as a predictor of megaherbivore presence and abundance. Quaternary Research 71(3):490-496.

Smith A.P., Bond-Lamberty B., Benscoter B.W., Tfaily M.M. et al. 2017. **Shifts in pore** connectivity from precipitation versus groundwater rewetting increases soil carbon loss after drought. Nature Communications 8(1):1335.

Stone D. and Andreu M. 2017. **Direct application of invasive species prioritization: The spatial invasive infestation and priority analysis model.** Ecological Restoration 35(3):255-265.

Bain J.C. 2016. Coarse root biomass and architecture: Applications of ground penetrating radar. Dissertation, Old Dominion University, Norfolk, VA.

Ye L., Lay T., Kanamori H., and Koper K.D. 2016. Rapidly estimated seismic source parameters for the 16 September 2015 Illapel, Chile M_w 8.3 earthquake. Pure and Applied Geophysics 173:321-332.

Day F.P. 2015. Advancing understanding of the role of below ground processes in terrestrial carbon sinks through ground-penetrating radar. Final Report. US Department of Energy Grant SC0008099.

Gardner A.G. and Williges K.A. 2015. *Praxelis clematidea* (Asteraceae): a new plant invader of Florida. Southeastern Naturalist 14(1).

Geddes E. 2015. Aquifer performance testing: The Nature Conservancy, Disney Wilderness Preserve, Polk County, FL. South Florida Water Management District. Technical Publication WS-36.

Ghabbour E.A., Davies G., Sayeed A.A., Croman M.T. et al. 2015. **Measuring the total and sequestered organic matter contents of grassland and forest soil profiles in the National Ecological Observatory Network initiative.** Soil Horizons 56(6).

Hinkle R., Benscoter B., Comas X., Sumner D. et al. 2015. **Project summary (2012-2015) - carbon dynamics of the Greater Everglades watershed and implications of climate change.** USDOE Office of Science, Biological and Environmental Research (SC-23).

Ringler A.T., Hagerty M.T., Holland J., Gonzales A. et al. 2015. **The data quality analyzer: A quality control program for seismic data.** Computers & Geosciences 76:96-111.

Yang X., Liu C., Fang Y., Hinkle R. et al. 2015. **Simulations of ecosystem hydrological processes using a unified multi-scale model.** Ecological Modeling 296:93-101.

Enge K.M., Farmer A.L., Mays J.D., Castellon T.D. et al. 2014. **Survey of winter-breeding amphibian species.** Final report, Florida State Wildlife Grants Project No. 92412216399, Florida Fish and Wildlife Conservation Commission, Gainesville, FL.

Evans A.H. 2014. Remote sensing of evapotranspiration using automated calibration: development and testing in the state of Florida. Dissertation, Florida Atlantic University, Boca Raton, FL.

Loescher H., Ayres E., Duffy P., Luo H. et al. 2014. **Spatial variation in soil properties among North American ecosystems and guidelines for sampling designs.** PLoS ONE 9(1), e83216.

Lucardi, R.D., Wallace, L.E., and Ervin, G.N. 2014. **Evaluating hybridization as a potential facilitator of successful cogongrass (***Imperata cylindrica***) invasion in Florida, USA. Biological Invasions. DOI 10.007/s10530-014-0654-9.**

Duever M.J. and Roberts R.E. 2013. **Successional and transitional models of natural South Florida, USA, plant communities.** Fire Ecology 9:110-123.

Bogue R. 2012. **Monitoring and predicting natural hazards in the environment.** Sensor Review 32(1):4-11.

Groos J.C., Bussat S., and Ritter J.R.R. 2012. **Performance of different processing schemes in seismic noise cross-correlations.** Geophysical Journal International 188(2):498-512.

Ringler A.T., Edwards J.D., Hutt C.R., and Shelly F. 2012. **Relative azimuth inversion by way of damped maximum correlation estimates.** Computers & Geosciences 43:1-6.

Becker K.E. 2011. Variability of carbon stock in Florida flatwoods ecosystems undergoing restoration and management. Thesis, University of Central Florida, Orlando, FL.

Boughton R.K. and Bowman R. 2011. **Statewide assessment of Florida Scrub-jays on managed areas: a comparison of current populations to the results of the 1992-1993 survey.** A report submitted to the US Fish and Wildlife Service.

Gonzalez O.F., Alvarez J.L., Moreno B., and Panza G.F. 2011. **S-wave velocities of the lithosphere-asthenosphere system in the Caribbean region.** Pure and Applied Geophysics 169:101-122.

Jacono C.C., Langeland K.A., and Hutchinson J. 2011. **Wright's nutrush: An invader of seasonal wetlands in Florida.** SS-AGR-342. University of Florida, IFAS, Gainesville, FL.

Trusty J.L. and Ober H.K. 2011. **Determinants of successful groundcover restoration in forests of the Southeastern United States**. Journal for Nature Conservation 19(1):34-42.

Chin D.A. 2010. Thermodynamic consistency of potential evapotranspiration estimates in Florida. Hydrological Processes 25(2):288-301.

Groos J. 2010. **Broadband seismic noise: classification and Green's function estimation.** Dissertation, Karlsruhe Institute of Technology, Karlsruhe, Germany.

Bensen G.D., Ritzwoller M.H., and Shapiro N.M. 2008. **Broadband ambient noise surface wave tomography across the United States.** Journal of Geophysical Research 113, B05306.

Feldman T. S. 2008. The plot thickens: does low density affect visitation and reproductive success in a perennial herb, and are these effects altered in the presence of a co-flowering species? Oecologia 156(4):807-817.

Jacono CC. 2008. Seed bank and regeneration ecology of an annual invasive sedge (Scleria lacustris) in Florida seasonal wetlands. Dissertation, University of Florida, Gainesville, FL.

Liang C. and Langston C.A. 2008. **Ambient seismic noise tomography and structure of eastern North America.** Journal of Geophysical Research 113, B03309.

Rizou M. 2008. Evaluation of climactic and ecohydrological effects on longwave radiation and evapotranspiration. Dissertation, University of Central Florida, Orlando, FL.

Bensen G.D. 2007. **Broad-band ambient noise surface wave tomography: technique development and application across the United States.** Dissertation, University of Colorado, Boulder, CO.

Bensen G.D., Ritzwoller M.P., Levshin A.L., Lin L. et al. 2007. **Processing seismic ambient noise data to obtain reliable broad-band surface wave dispersion measurements.** Geophysical Journal International 169(3):1239-1260.

Gonzalez O., Alvarez L., Guidarelli M., and Panza G.F. 2007. **Crust and upper mantle structure in the Caribbean region by group velocity tomography and regionalization.** Pure and Applied Geophysics 164(10):1985-2007.

Main M.B., Ceilley D.W., and Stansly P. 2007. **Freshwater fish assemblages in isolated South Florida wetlands.** Southeastern Naturalist 6(2):343-350.

O'Reilly A.M. 2007. Effects of the temporal variability of evapotranspiration on hydrologic simulation in central Florida. U.S. Geological Survey Scientific Investigations Report 2007-5100.

Rosen B.H. and Mortellaro S. 2007. *Microspora* (Chlorophyta) as a potential indicator of wetland hydrology. Florida Scientist 70(30):209-218.

Bissett N. J. 2006. **Restoration of dry prairie by direct seeding: methods and examples.** Pages 231-237 in Noss R.F., editor. Land of Fire and Water: The Florida Dry Prairie Ecosystem. Proceedings of the Florida Dry Prairie Conference.

Henson I., Gupta I., and Wagner R. 2006. **Formation of ground truth databases and related studies and regional seismic monitoring research.** Technical Report DTRA-TR-03-21, Defense Threat Reduction Agency, Fort Belvoir, VA.

Minnow M.C. and Minno M. 2006. **Conservation of the Arogos skipper**, *Atrytone arogos arogos* (Lepidoptera: Hersperiidae) in Florida. Pages 219-222 in Noss R.F., editor. Proceedings of the Florida Dry Prairie Conference.

Spechler R.M. and Kroening S.E. 2006. **Hydrology of Polk County, Florida.** U.S. Geological Survey.

Dusek R.J., Spalding M.G., Forrester D.J., Komar N.S. et al. 2005. **Morbidity and mortality factors in pre-fledged Florida sandhill crane (***Grus canadensis pratensis***) chicks.** In Chavez-Ramirez F, ed. 2. Proceedings of the Ninth North American Crane Workshop, Jan 17-20, 2003. Sacramento, California: North American Crane Working Group. Pp. 7-14.

Kosel K.J. 2005. **Site preparation methods for restoration of non-native pasturelands to native upland habitat.** Thesis, University of Central Florida, Orlando, FL.

Dusek R.J., Spalding M.G., Forrester D.J., and Greiner E.C. 2004. *Haemoproteus balearicae* and other blood parasites of free-ranging Florida sandhill crane. Journal of Wildlife Diseases 40(4):682-687.

Fnais M.S. 2004. The crustal and upper mantle shear velocity structure of eastern North America from the joint inversion of receiver function and surface-wave dispersion. Dissertation, Saint Louis University, St. Louis, MO.

Jenkins A., Gordon D.R., and Kitajima K. 2004. **Additional mycorrhizae inoculum unnecessary in pastures restored to longleaf pine flatwoods.** Ecological Restoration 22:226.

Jenkins A., Gordon D.R., and Kitajima K. 2004. **Restoration of planted pasture to pine flatwoods: I. contribution of soil seed banks.** The Nature Conservancy, Maitland, FL.

Jenkins A., Gordon D.R., and Renda M. 2004. **Native alternatives for non-native turfgrasses in central Florida: Germination and responses to cultural treatments.** Restoration Ecology 12(2):190-199.

O'Leary G., Alvarez L., Chimera G., and Panza G.F. 2004. **Crust and upper mantle structure in the Caribbean region by group velocity tomography and regionalization.** Technical Report. Abdus Salam International Centre for Theoretical Physics, Trieste, Italy.

Miller-Jenkins A. 2003. **Seed banking and vesicular-arbuscular mycorrhizae in pasture restoration in Central Florida.** Thesis, University of Florida, Gainesville, FL.

Walker J., Krantz S., Mayfield B., and Ogle Y. 2003. **Exotic bark beetle survey 2003.** Report #2003-07-EBBS-01. Florida Department of Agriculture and Consumer Services, Division of Plant Industry, Gainesville, FL.

Crumpacker, D.W., Box, E.O., and Hardin, E.D. 2002. **Use of plant climatic envelopes to design a monitoring system for early biotic effects of climatic warming.** Florida Scientist 65(3):159-184.

Orzell S.L. and Bridges E.L. 2002. **Notes on** *Carphephorus odoratissimus* (Asteraceae) in peninsular Florida U.S.A. SIDA, Contributions to Botany 20(2):559-569.

Drake J.B. and Weishampel J.F. 2001. Simulating vertical and horizontal multifractal patterns of a longleaf pine savannah. Ecological Modeling 145(2-3):129-142.

Gordon D.R., Miller A., Renda M., and Slapcinsky J. 2001. Florida native turfgrass investigation. The Nature Conservancy, University of Florida, Gainesville, FL.

Jacono C.C. 2001. *Scleria lacustris* (Cyperaceae), an aquatic and wetland sedge introduced to Florida. SIDA 19(4):1163-1170.

Drake J. and Weishampel J. 2000. **Multifractal analysis of canopy height measures in a longleaf pine savanna.** Forest Ecology and Management 28:121-127.

The Nature Conservancy. 2000. **Proceedings of the Upland Restoration Workshop**. The Nature Conservancy, Kissimmee, FL.

Vines H.L. 1999. **Vegetation dynamics associated with wetland restoration at the Disney Wilderness Preserve, FL.** Thesis, University of Central Florida, Orlando, FL.

Finn L.S. 1998. Environmental parameters and use of abandoned trailer and 'bat-condo' by the Southeastern big-eared bat. Final report to The Nature Conservancy, Kissimmee, FL.

Houston P. 1998. **Development of an optimal water table well monitoring network using kriged water level contour maps at Disney Wilderness Preserve.** The Nature Conservancy, Kissimmee, FL.

Leonard M. 1998. **The Florida scrub-jay at the Disney Wilderness Preserve.** Thesis, University of Central Florida, Orlando, FL.

Reed K.L. 1998. Status of the gopher tortoise, *Gopherus polyphemus*, at the Disney Wilderness **Preserve**. Thesis, University of Central Florida, Orlando, FL.

Akers E.C. 1997. Aquatic faunal composition of isolated wetlands altered by cattle water holes. The Nature Conservancy, Kissimmee, FL.

Finn L.S. 1997. Environmental parameters and use of abandoned trailer and 'bat-condo' by the southeastern big-eared bat *Corynorhinus rafinesquii macrotis* on the Disney Wilderness **Preserve.** Interim report to The Nature Conservancy, Kissimmee, FL.

Leonard M. and Stout I.J. 1997. **Xeric upland monitoring of the Disney Wilderness Preserve: Status of the Florida Scrub-jay.** The Nature Conservancy, Kissimmee, FL.

Weishampel J.F., Harding D.J., Boutet J.C., and Drake J.B. 1997. **Analysis of laser altimeter waveforms for forested ecosystems of central Florida.** Proc. SPIE 3059. Advances in Laser Remote Sensing for Terrestrial and Oceanographic Applications.

Finn L.S. 1996. Roosting and foraging ecology of a southeastern big-eared bat (*Corynorhinus rafinesquii macrotis*) maternity colony in central Florida. Final report to The Nature Conservancy, Kissimmee, FL.

Richardson J., Williams D., Folk M., Freeman K. et al. 1996. Reedy Creek/Lake Marion Creek watershed conservation analysis project. Greater Orlando Aviation Authority, Orlando, FL.

Wertschnig B. and Duever M. 1996. **Restoration of improved pastures in central Florida pine flatwoods communities.** Proceedings of the Annual Conference on Ecosystems Restoration and Creation. Vol. 23. Hillsborough Community College, 1996.

Causey P.D. 1995. **Development of a cultural resource management plan for the Disney Wilderness Preserve, Kissimmee, Florida.** Thesis, University of South Florida, Tampa, FL.

Finn L.S. 1995. Roosting and foraging ecology of a southeastern big-eared bat (*Corynorhinus rafinesquii macrotis*) maternity colony in central Florida. Report to The Nature Conservancy, Kissimmee, FL.

Ecotech Consultants Inc. 1994. **Comprehensive vegetation community analysis for the Walker Tract of the Disney Wilderness Preserve.** The Nature Conservancy, Kissimmee, FL.

Flint Rock Preserve

Anderson C.T., Dietz S.L., Pokswinski S.M., Jenkins A.M. et al. 2021. **Traditional field metrics and terrestrial LiDAR predict plant richness in southern pine forests.** Forest Ecology and Management 491, 119118.

Minogue P., Sharma A., McKeithen J., and Lauer D. 2021a. **Management of titi (***Cyrilla racemiflora* **L.) in restoration of ephemeral wetlands.** Final report for FWC Contract No. 13416 TA 21A05, FY 2020-2021. Florida Fish and Wildlife Commission, Tallahassee, FL.

Minogue P., Sharma A., McKeithen J., and Lauer D. 2021b. **Management of titi (***Cyrilla racemiflora* **L.) in restoration of ephemeral wetlands.** Mid-term report for FWC Contract No. 13416 TA 21A05, FY 2020-2021. Florida Fish and Wildlife Commission, Tallahassee, FL.

Minogue P., Sharma A., McKeithen J., and Osiecka A. 2020. **Management of titi (***Cyrilla racemiflora* L.) in restoration of ephemeral wetlands. Midterm report for FWC Contract No. 13416, FY 2019-2020. Florida Fish and Wildlife Commission, Tallahassee, FL.

Jeff Lewis Wilderness Preserve

Burgess S.C., Powell J., and Bueno M. 2023. **Dispersal, kin aggregation, and the fitness consequences of not spreading sibling larvae.** Ecology 2022, e3858.

Breithaupt J.L. 2022. **Annual report - Research in Jeff Lewis Wilderness.** A report to The Nature Conservancy, Kissimmee FL.

Kratzmann M.G. 2022. U.S. Geological Survey national shoreline change – Summary statistics for updated vector shorelines (1800s-2010s) and associated shoreline change data for the Georgia and Florida coasts. U.S. Geological Survey Data Report 1156.

Scherer B. and Mast A. 2022. **Red mangrove propagule bacterial communities vary with geographic, but not genetic distance.** Microbial Ecology 2022.

Scherer B., Mason O.U., and Mast A.R. 2022. **Bacterial communities vary across populations** and tissue type in red mangroves (*Rhizophora mangle*, Rhizophoraceae) along an expanding front. FEMS Microbiology Ecology 98(12), fiac139.

Snyder C.M., Feher L.C., Osland M.J., Miller C.J. et al. 2022. **The distribution and structure of mangroves (***Avicennia germinans* and *Rhizophora mangle***)** near a rapidly changing range limit in the northeastern Gulf of Mexico. Estuaries and Coasts 45:181-195.

Steinmuller H.E., Breithaupt J.L., Engelbert K.M., Assavapanuvat P. et al. 2022. **Coastal wetland soil carbon storage at mangrove range limits in Apalachicola Bay, FL: Observations and expectations.** Frontiers in Forests and Global Change 5, 852910.

Yao Q., Cohen M., Liu K., Fan D. et al. 2022. Mangrove expansion at poleward range limits in North and South America: Late-Holocene climate variability or Anthropocene global warming? Catena 216, 106413.

Burgess S.C. and Bueno M. 2021. When does growth rate influence fitness in a colonial marine invertebrate? Marine Biology 168, 5.

Enge K.M., Smith B.S., Talley B.L., Cannon T. et al. 2021. **Coastal observations of alligator snapping turtles in the Florida Panhandle.** Florida Field Naturalist 49(3):138-147.

Godwin R.L. and Bond J.E. 2021. **Taxonomic revision of the New World members of the trapdoor spider genus** *Ummidia* **Thorell (Araneae, Mygalomorphae, Halonoproctidae).** ZooKeys 1027:1-165.

Peterson C. 2021. Migration, habitat use, and predator-prey dynamics of coastal sharks in the northeast Gulf of Mexico. Dissertation, Florida State University, Tallahassee, FL.

Ware M., Ceriani S.A., Long J.W., and Fuentes M.M.P.B. 2021. Exposure of loggerhead sea turtle nests to waves in the Florida Panhandle. Remote Sensing 13:2654.

Burgess S.C., Sander L., and Bueno M. 2019. **How relatedness between mates influences** reproductive success: **An experimental analysis of self-fertilization and biparental inbreeding in a marine bryozoan.** Ecology and Evolution 9:11353-11366.

Beckwith V.K. and Fuentes M.M.P.B. 2018. **Microplastic at nesting grounds used by the northern Gulf of Mexico loggerhead recovery unit.** Marine Pollution Bulletin 131, Part A:32-37.

Amend M.E. 2017. **Applying ecological gap analysis as a tool for restoration planning.** Thesis. Harvard University, Cambridge, MA.

Hadden C.S. and Cherkinsky A. 2017. **Carbon reservoir effects in eastern oyster from Apalachicola Bay, USA.** Radiocarbon 2017:1-20.

Smith B.S. 2010. Patterns of nonbreeding snowy plover (*Charadrius alexandrinus*), piping plover (*C. melodus*), and red knot (*Calidris canutus*) distribution in northwest Florida. Florida Field Naturalist 38(2):43-91.

Elliott-Smith E., Haig S.M., and Powers B.M. 2009. **Data from the 2006 International Piping Plover Census.** U.S. Geological Survey Data Series 426.

Lott C.A. 2009. **Distribution and abundance of piping plovers (***Charadrius alexandrinus***) on the west coast of Florida before and after the 2004/2005 hurricane seasons.** Final Report to the US Army Corps of Engineers, ERDC/FL TR-09-13.

Wang S.Y., Manausa M., Dean R.G., and Walton T.L. 2007. **Combined total storm tide frequency restudy for Dog Island in Franklin County, Florida.** Beaches and Shores Resource Center, Institute of Science and Public Affairs, Florida State University, Tallahassee, FL.

Schneider J.C. and Kruse S.E. 2006. **Assessing selected natural and anthropogenic impacts on freshwater lens morphology on small barrier islands: Dog Island and St. George Island, Florida, USA.** Hydrogeology Journal 14:131-145.

Johnson A.F. and Gulledge K. 2005. **Update to a 1992 assessment of Florida's remaining coastal upland natural communities.** Florida Natural Areas Inventory, Tallahassee, FL.

Sandford F. 2003. Physical and chemical analysis of the siliceous skeletons in six sponges of two groups (Demospongiae and Hexactinellida). Microscopy Research and Technique 62:336-355.

Sanford F. 2003. Population dynamics and epibiont associations of hermit crabs (Crustacea: Decapoda: Paguriodea) on Dog Island, Florida. Memoirs of Museum Victoria 60(1):45-52.

Schneider J.C. and Kruse S.E. 2003. A comparison of controls on freshwater lens morphology of small carbonite and siliciclastic islands: Examples from barrier islands in Florida. Journal of Hydrology 284(1-4):253-269.

Schneider J.C. 2003. **Hydrogeology and submarine groundwater discharge on sandy barrier islands: Dog Island and St. George Island, Florida.** Dissertation, University of South Florida, Tampa, FL.

Huang W., Jones W.K., and Wu T.S. 2002. **Modelling wind effects on subtidal salinity in Apalachicola Bay, Florida.** Estuarine, Coastal and Shelf Science 55(1):33-46.

Schneider J.C. and Kruse S.E. 2001. **Characterization of freshwater lenses for construction of groundwater flow models on two sandy barrier islands, Florida, USA.** First International Conference on Saltwater Intrusion and Coastal Aquifers – Monitoring, Modeling, and Management. Essaouira, Morocco, April 23-25, 2001.

Buerkle A. 2000. Morphological variation among migratory and non-migratory populations of **Prairie Warblers.** The Wilson Bulletin 112(1):99-107.

Kinsella J.M. and Forrester D.J. 1999. **Parasitic helminths of the common loon**, *Gavia immer*, **on its wintering grounds in Florida.** Journal of the Helminthological Society of Washingtion 66(1):1-6.

Forrester D.J., Davidson, W.R., Lange R.E., Stroud R.K. et al. 1997. Winter mortality of Common Loons in Florida coastal waters. Journal of Wildlife Diseases 33(4):833-847.

Sandford F. and Brown C. 1997. **Gastropod shell substrates of the Florida hermit-crab sponge**, **Spongosorites suberitoides**, from the Gulf of Mexico. Bulletin of Marine Science 61(2):215-223.

Stone G.W. and Stapor F.W. 1996. A nearshore sediment transport model for the northeast **Gulf of Mexico coast, USA.** Journal of Coastal Research 12(3):786-793.

Sandford F. 1995. **Sponge/shell switching by hermit crabs,** *Pagurus impressus***.** Invertebrate Biology 114(1):73-78.

Tanner W.F. 1992. Late Holocene sea-level changes from grain-size data: Evidence from the Gulf of Mexico. The Holocene (2,3):249-254.

Alexander L.L. 1991. Patterns of mortality among Common Loons wintering in the northeastern Gulf of Mexico. Florida Field Naturalist 19(3):73-79.

Livingston R.J. 1991. **Dog Island, a barrier island ecosystem.** Center for Aquatic Research and Resource Management, Florida State University, Tallahassee, FL.

Tanner W.F. 1991. The "Gulf of Mexico" late Halocene sea level curve and river delta history. Gulf Coast Association of Geological Societies Transactions 41:583-589.

Rudlow A. 1988. Habitat preferences, movement, size frequency patterns and reproductive seasonality of the lesser electric ray, *Narcine brasiliensis*. Gulf of Mexico Science 10(2).

Edmiston H.L. and Tuck H.A. 1987. **Resource inventory of the Apalachicola River and Bay drainage basin.** Office of Environmental Services, Florida Game and Fresh Water Fish Commission, Apalachicola, FL.

Anderson L.C. 1986. **Noteworthy plants from North Florida. II.** SIDA, Contributions to Botany 11(4):379-384.

Anderson L.C. and Alexander L.L. 1985. **The vegetation of Dog Island, Florida**. Florida Scientist 48(4):232-251.

Otvos E.G. 1985. Barrier island genesis – questions of alternatives for the Apalachicola coast, northeastern Gulf of Mexico. Journal of Coastal Research 1(3):267-291.

Trexler J.C. 1985. **Variation in the degree of viviparity in the sailfin molly,** *Poecilia latipinna.* Copeia 1985(4):999-1004.

Livingston R.J. 1984. The ecology of the Apalachicola Bay system: An estuarine profile. Report No. FWS/OBS 82.05, US Fish & Wildlife Service, Slidell, LA.

Milon J.W. 1984. **Hedonic amenity valuation and functional form specification.** Land Economics 60(4):378-387.

Otvos E.G. 1984. Alternate interpretations of barrier island evolution: Apalachicola coast, northwest Florida. Litoralia 1(1):9-21.

Spicola J.J. 1984. Asymmetry of the "a-b-c" model with regard to the evolution of Dog Island, Florida. Thesis, Florida State University, Tallahassee, FL.

Johnston S.A. Jr. 1983. **Preliminary report on** *Avicennia germinans* **on Isle de Chien (Dog Island), Franklin County, Florida.** Tropical Ecology 24:13-18.

Fairchild G.B. 1978. **New and little-known Florida Tabanidae.** The Florida Entomologist 61(3):121-138.

Clewell A.F. 1977. **Geobotany of the Apalachicola River Region.** Florida Marine Research Publications Number 26. Florida Department of Natural Resources, Marine Research Laboratory, St. Petersburg, FL.

Emmerling M.D. 1975. **The recent beach sands of Dog Island, Florida.** Thesis, Florida State University, Tallahassee, FL.

Starns R.C. and Glassen R.C. 1975. **Optimization of wave parameters in the "a-b-c-…" model.** Gulf Coast Association of Geological Societies Transactions 25:279-281.

Stevenson H.M. 1973. An undescribed insular race of the Carolina Wren. The Auk 90(1):35-38.

Blaney R.M. 1971. An annotated check list and biogeographic analysis of the insular herpetofauna of the Apalachicola Region, Florida. Herpetologica 27(4):406-430.

Stapor F.W. 1971. Sediment budget on a compartmented low-to-moderate energy coast in northwest Florida. Marine Geology 10(2):1-7.

John J. Pescatello Torchwood Hammock Preserve

Stalter R., Lynch P., Franxhi E., Dial C. et al. 2021. **The vascular flora of the John J. Pescatello Torchwood Hammock Preserve, Little Torch Key, Florida.** Bios 91(4):197-202.

Stalter R. 2020. Some observations on invasive vascular plant species of the eastern United States, New York to the Florida Keys. International Journal on Agriculture Research and Environmental Sciences 1(1).

Roberts R., Richardson D., Roberts L., and Hedgepeth M. 2017. **Tropical hammocks of Florida: A historical and contemporary perspective.** Florida Scientist 80(2/3):77-116.

Wetterer J.K. 2017. **Geographic distribution of** *Temnothorax allardycei* **(Hymenoptera: Formicidae).** Transactions of the American Entomological Society 143(1):73-77.

Stiling P. 2010. Death and decline of a rare cactus in Florida. Castanea 75(2):190-197.

Reardon B.J. and Brooks W.R. 2009. **Vegetative community compositional gradients of tropical hardwood hammocks along the Florida Keys.** Biotropica 41(1):27-36.

Meadows D.G., Caballero J.P., Kruse S.E., and Vacher H.L. 2004. Variation of salinity in brackish-water lenses of two Florida Keys. Journal of Coastal Research 20(2):386-400.

Negron-Ortiz V. and Strittmatter L.I. 2004. Embryology of floral dimorphism and gender stystem in *Consolea corallicola* (Cactaceae), a rare species of the Florida Keys. Haseltonia 10:16-25.

Stiling P., Moon D., and Gordon D.R. 2004. **Endangered cactus restoration: Mitigating the non-target effects of a biological control agent (***Cactoblastis cactorum***) in Florida.** Restoration Ecology 12(4):605-610.

Sklad E., Bartuska A., Randall J., Rice B. et al. 2003. **The Nature Conservancy's conservation accomplishments at risk - Abating the threat of invasive species.** Proceedings, Caribbean Food Crops Society's Invasive Species Symposium, Grenada.

Stiling P., Rossi A., and Gordon D. 2000. **The difficulties of single factor thinking in restoration: Replanting a rare cactus in the Florida Keys.** Biological Conservation 94:327-333.

Bradley K.A. and Gann GD. 1999. **Status summaries of 12 rockland plant taxa in southern Florida.** Report submitted to the US Fish and Wildlife Service, Vero Beach, FL.

Gordon D.R. and Kubisiak T. 1998. **RAPD analysis of the last population of a likely Florida Keys endemic cactus.** Florida Scientist 61:203-210.

Johnson D.M. and Stiling P.D. 1998. **Distribution and dispersal of** *Cactoblastis cactorum* **(Lepidoptera: Pyralidae), an exotic** *Opuntia***-feeding moth, in Florida.** Florida Entomologist 81(1):12-22.

Negron-Ortiz V. 1998. Reproductive biology of a rare cactus, *Opuntia spinosissima* (Cactaceae), in the Florida Keys: Why is seed set very low? Sexual Plan Reproduction 11(4):208-212.

Johnson D.M. and Stiling P.D. 1996. **Host specificity of** *Cactoblastis cactorum* (Lepidoptera: **Pyralidae)**, an exotic *Opuntia*-feeding moth in Florida. Environmental Entomology 25(4):743-748.

Kass H. 1990. Once a savior, moth is now a scourge. Plant Conservation 5:3.

John S. Phipps Preserve

Snyder C.M., Feher L.C., Osland M.J., Miller C.J. et al. 2022. **The distribution and structure of mangroves** (*Avicennia germinans* and *Rhizophora mangle*) near a rapidly changing range limit in the northeastern Gulf of Mexico. Estuaries and Coasts 45:181-195.

Ware M., Ceriani S.A., Long J.W., and Fuentes M.M.P.B. 2021. Exposure of loggerhead sea turtle nests to waves in the Florida Panhandle. Remote Sensing 13, 2654.

Amend M.E. 2017. **Applying ecological gap analysis as a tool for restoration planning.** Thesis. Harvard University, Cambridge, MA.

Cohen J.B., Durkin M.M., and Zdravkovic M. 2014. **Human disturbance of snowy plovers** (*Charadrius nivosus*) in northwest Florida during the breeding season. Florida Field Naturalist 42(1):1-44

Slapcinsky J.L., Gordon D.R., and Menges E. 2010. Responses of rare plant species to fire across Florida's pyrogenic communities. Natural Areas Journal 30(1):4-19.

Smith B.S. 2010. Patterns of nonbreeding snowy plover (*Charadrius alexandrinus*), piping plover (*C. melodus*), and red knot (*Calidris canutus*) distribution in northwest Florida. Florida Field Naturalist 38(2):43-91.

Lott C.A. 2009. **Distribution and abundance of piping plovers (***Charadrius alexandrinus***) on the west coast of Florida before and after the 2004/2005 hurricane seasons.** Final Report to the US Army Corps of Engineers, ERDC/FL TR-09-13.

Elliott-Smith E., Haig S.M., and Powers B.M. 2009. **Data from the 2006 International Piping Plover Census.** U.S. Geological Survey Data Series 426.

Smith B.S. 2007. **2006-2007 nonbreeding shorebird survey, Franklin and Wakulla counties, Florida.** Final report to the US Fish and Wildlife Service in fullfillment of Grant # 40181-7-J008. Apalachicola Riverkeeper, Apalachicola, FL.

Gunnels C.M. 1999. Survey and home range analyses of wintering shorebirds using the Lanark Reef Shorebird Complex, Franklin County, Florida. Thesis, West Virginia University, Morgantown, VA.

Sprandel G.L., Gore J.A., and Cobb D.T. 1997. Winter shorebird survey. Final performance report. Florida Fish and Wildlife Conservation Commission, Tallahasee, FL.

Rock Hill Preserve

Zampieri N.E. and Pau S. 2022. **The effects of fire, climate, and species composition on longleaf pine stand structure and growth rates across diverse natural communities in Florida.** Forest Ecology and Management 526, 120568.

Florida Natural Areas Inventory. 2021b. **Gentian Pinkroot (Spigelia gentianoides) Monitoring Report**. Report to the US Fish and Wildlife Service, Tallahassee, FL.

Florida Natural Areas Inventory. 2021c. **Status survey of Boykin's lobelia (***Lobelia boykinii***).** Final Report to the Florida Department of Agriculture and Consumer Services, Tallahassee, FL

Florida Natural Areas Inventory. 2021d. **Status survey of gentian pinkroot (***Spigelia gentianoides***) and damage assessment following Hurricane Michael; Jackson, Washington, and Calhoun Counties, Florida – Annual Report.** Report submitted to the Florida Forest Service, Tallahassee, FL.

Durden L.A., Vargo J.T., Hayden J.E., Slotten J.R. et al. 2017. **Moth bioblitz inventory for Rock Hill Preserve and Apalachee Wildlife Management Area in northwestern Florida.** Southern Lepidopterists' News 39(3):242-257.

Froede C.R. and Rucker B.R. 2016. **Unexpected massive kaolinitic sand outcrop at Rock Hill, Washington County, Florida (U.S.A.).** Southeastern Geology 52(1):21-32.

Campbell C. and Peterson C. 2011. **Nuttall's rayless goldenrod.** The Nature Conservancy, Bristol, FL.

Peterson C. and Campbell C. 2011. *Bigelowia nuttallii* project update. The Nature Conservancy, Bristol, FL.

Slapcinsky J.L., Gordon D.R., and Menges E. 2010. Responses of rare plant species to fire in Florida's pyrogenic communities. Natural Areas Journal 30(1):4-19.

Griffin D., Harris R., and Buck W. 1995. The bryophytes and lichens of Rock Hill Preserve, Florida. Evansia 12(1):31-39.

Anderson L.C. 1986. **Noteworthy plants from North Florida. II.** SIDA, Contributions to Botany 11(4):379-384.

Harper R.M. 1911. *Chondrophora virgata* in west Florida. Torreya 11(4):92-98.

Saddle Blanket Scrub Preserve

Naranjo A.A, Melton A.E, Soltis D., and Soltis P.S. 2022. **Endemism, projected climate change, and identifying species of critical concern in the Scrub Mint clade (Lamiaceae).** Conservation Science and Practice 4(3), e621.

Orzell S.L. and Bridges E.L. 2022. *Sporobolus osceolensis* (Poaceae), a new species from peninsular Florida. Phytoneuron 20:1-12.

Schenk J.J., and Appleton A.D. 2021. Phylogenetic, biogeographical, and morphological diversity of the Paronychia chartacea (Caryophyllaceae) clade from the Coastal Plain Floristic Province of North America. Brittonia 73:383-392.

Weakley A.S., Poindexter D.B., Medford H.C., Sorrie B.A. et al. 2020. **Studies in the vascular flora of the southeastern United States: VI.** Journal of the Botanical Research Institute of Texas 14(2):199-239.

Lamb T., Justice T.C., Brewer M.S., Moler P.E. et al. 2018. A biogeographical profile of the sand cockroach *Arenivaga floridensis* and its bearing on origin hypothesis for Florida scrub biota. Ecology and Evolution 8(11):5254-5266.

Barney R.J. 2016. *Pachybrachis* Chevrolat (Coleoptera: Chrysomelidae: Cryptocephalinae) endemic to Florida, including descriptions of four new species. The Coleopterists Bulletin 70(1):31-52.

Germain-Aubrey C.C., Nelson C., Soltis D.E, Soltis P.S. et al. 2016. Are microsatellite fragment lengths useful for population-level studies? The case of *Polygala lewtonii* (Polygalaceae). Applications in Plant Sciences 4(2):1500115.

Menges E.S., Pace-Aldana B., Haller S.J., and Smith S.A. 2016. **Ecology and conservation of the endangered legume** *Crotalaria avonensis* in Florida scrub. Southeastern Naturalist 15(3):549-574.

Corogin P.T. 2015. *Sideroxylon* section *Frigoricola* (Sapotaceae): A clade endemic to temperate North America. Dissertation, University of Florida, Gainesville, FL.

Rosenberry D.O., Lewandowski J., Meinikmann K., and Nutzmann G. 2015. **Groundwater - the disregarded component in lake water and nutrient budgets. Part 1: Effects of groundwater on hydrology.** Hydrological Processes 29:2895-2921.

Bayer A.L. and Stewart J.R. 2011. Prospects for conservation of an endemic woody species native to Florida *Chionanthus pygmaeus* (pygmy fringetree) through seed and vegetative propagation. Native Plants Journal 12(1):62-69.

Boughton R.K. and Bowman R. 2011. **Statewide assessment of Florida Scrub-jays on managed areas: A comparison of current populations to the results of the 1992-1993 survey.** A report submitted to the US Fish and Wildlife Service.

Deyrup M. 2011. Lake Wales Ridge scrub arthropods (FFWCC Project T-15-D). Florida Fish and Wildlife Conservation Commission, Tallahassee, FL.

Franck A.R. 2011. Vascular flora of two conservation lands in Charlotte and Desoto Counties, Florida and notes on the flora of Florida. Journal of the Botanical Research Institute of Texas 5(2):815-835.

Eads A.L. 2010. Seed and vegetative propagation methods for the rare Florida native species *Chionanthus pygmaeus* (Pygmy fringetree). Thesis, University of Illinois at Urbana-Champaign, Urbana, IL.

Slapcinsky J.L., Gordon D.R., and Menges E. 2010. **Responses of rare plant species to fire in Florida's pyrogenic communities.** Natural Areas Journal 30(1):4-19.

Corogin P.T. and Judd W.S. 2009. Floristic inventory of Tiger Creek Preserve and Saddle Blanket Scrub Preserve, Polk County, Florida. Rhodora 111(9):448-502.

Corogin P.T. 2008. Floristic inventory of Tiger Creek Preserve and Saddle Blanket Scrub Preserve, Polk County, Florida. Thesis, University of Florida, Gainesville, FL.

Drewa P.B., Platt W.J., Kwitt C., and Doyle T.W. 2008. **Stand structure and dynamics of sand pine differ between the Florida panhandle and peninsula.** Plant Ecology 196:15-25.

Spechler R.M. and Kroening S.E. 2007. **Hydrology of Polk County, Florida**. U.S. Geological Survey Scientific Investigations Report 2006-5320.

Turner W.R., Wilcove D.S., and Swain H.M. 2006. **State of the scrub: Conservation progress,** management responsibilities, and land acquisition priorities for imperiled species of Florida's **Lake Wales Ridge.** Archbold Biological Station, Lake Placid, FL.

McCoy E.D., Hartmann P.P., and Mushinsky H.R. 2004. **Population biology of the rare Florida scrub lizard in fragmented habitat.** Herpetologica 60(1):54-61.

Diederich P. 2003. **New species and new records of American lichenicolous fungi.** Herzogia 16:41-90.

Lee T.M. 2002. Factors affecting ground-water exchange and catchment size for Florida lakes in mantled karst terrain. Water-Resources Investigations Report 02-4033. U.S. Geological Survey, Tallahassee, FL.

Hawkes C.V. 2000. **Biological soil crusts and their interactions with vascular plants in a xeric Florida shrubland.** Dissertation, University of Pennsylvania, Philadelphia, PA.

Marshall S.D., Hoeh W.R., and Deyrup M.A. 2000. **Biogeography and conservation biology of Florida's** *Geolycosa* **wolf spiders: Threatened spiders in endangered ecosystems.** Journal of Insect Conservation 4:11-21.

Carrington M.E. and Keeley J.E. 1999. Comparison of post-fire seedling establishment between scrub communities in Mediterranean and non-Mediterranean climate ecosystems. Journal of Ecology 87:1025-1036.

Dolan R.W., Yahr R., and Menges E. 1999. **Three rare, perennial plants endemic to Florida rosemary scrub with different patterns of genetic organization.** American Journal of Botany 86(11):1556-1562.

Romano G.B. 1999. **Reproductive biology and population molecular genetics of the scrub morning glory** *Bonamia grandiflora*. Dissertation, University of Florida, Gainesville, FL.

Crook R.W. 1998. **Systematics of** *Conradina* (Lamiaceae). Dissertation, University of Georgia, Athens, GA.

Sacks L.A., Swancar A., and Lee T.M. 1998. Estimating ground-water exchange with lakes using water-budget and chemical mass-balance approaches for ten lakes in ridge areas of Polk and Highlands Counties, Florida. USGS Water-Resources Investigations Report 98-4133. Tallahassee, FL.

Carrington M.E. 1997. **Soil seed bank structure and composition in Florida sand pine scrub.** American Midland Naturalist 137(1):39-47.

Namm, L.A. 1997. Environmental interpretation for Saddle Blanket Lakes Preserve, The Nature Conservancy. Dissertation, University of Florida, Gainesville, FL.

Parker K.C., Parker A.J., Beaty R.M., Fuller M.M. et al. 1997. **Population structure and spatial pattern of two coastal populations of Ocala sand pine** (*Pinus clausa* (Chapm. ex Engelm.) **Vasey ex Sarg. var.** *clausa* **D.B.** Ward). Journal of the Torrey Botanical Society 124:22-33.

Parker K.C., Parker A.J., Hamrick J.L., and Stacy E.A. 1997. **Allozyme diversity in** *Pinus virginiana* **(Pinaceae): Intraspecific and interspecific comparisons.** American Journal of Botany 84(10):1372-1382.

Tihansky A.B. and Sacks L.A. 1997. **Evaluation of nitrate sources using nitrogen-isotope techniques in shallow ground water within selected lake basins in the central lakes district, Polk and Highlands Counties, Florida.** USGS Water-Resources Investigations Report 97-4207. Tallahassee, FL.

Carrington M.E. 1996. Postfire recruitment in Florida sand pine scrub in comparison with California chaparral. Dissertation, University of Florida, Gainesville, FL.

Evans J.K., Parker A.J., Parker K.C., and Leigh D.S. 1996. Edaphic properties and foliar elemental concentrations from sand pine (Pinus clausa) populations throughout Florida. Physical Geography 17(3):219-241.

Parker K.C. and Hamrick J.L. 1996. **Genetic variation in sand pine** (*Pinus clausa*). Canadian Journal of Forest Research 26:244-254.

Christman S.P. and Judd W.S. 1990. **Notes on plants endemic to Florida scrub.** Florida Scientist 53(1):52-73.

Tiger Creek Preserve

Edmonds W.D. 2022. **Taxonomic review of the North American dung beetle genus Boreocanthon Halffter, 1958 (Coleoptera: Scarabaeidae: Scarabaeinae: Deltochilini).** Insecta Mundi 0952:1-65.

Lingafelter S.W. 2022. Revision of *Aneflomorpha* Casey and *Neaneflus* Linsley (Coleoptera: Cerambycidae) of the United States with an illustrated key to species. Insecta Mundi 0954:1-59.

Zampieri N.E. and Pau S. 2022. **The effects of fire, climate, and species composition on longleaf pine stand structure and growth rates across diverse natural communities in Florida.** Forest Ecology and Management 526, 120568.

Schenk J.J. and Appleton A.D. 2021. Phylogenetic, biogeographical, and morphological diversity of the *Paronychia chartacea* (Caryophyllaceae) clade from the Coastal Plain Floristic Province of North America. Brittonia 73:383-392.

Williams B.R. 2021. **Population epigenomics and implications for conservation in three plant taxa with limited genetic diversity.** Dissertation, Saint Louis University, St. Louis, MO.

Woo B. 2021. A new species of pygmy mole cricket (Orthoptera: Tridactylidae) from the Lakes Wales ridge of Florida and new records of *Ellipes eisneri* from the northern Brooksville ridge. Journal of Orthoptera Research 30(2):131-143.

LaGreca S. 2020. *Chrysothrix bergeri* (Ascomycota: Arthoniales: Chrysothricaceae), a new lichen species from the southeastern United States, the Caribbean, and Bermuda. Plant and Fungal Systematics 65(2):509-514.

Murphy T.H. 2020. **Taxonomic study of the** *Clematis reticulata* **species complex (Ranunculaceae: Subgenus** *Viorna***).** Thesis, Austin Peay State University, Clarksville, TN.

Riley E.G. 2020. A review of the *Colaspis suilla* species group, with description of three new species from Florida (Coleoptera: Chrysomelidae: Eumolpinae). Insecta Mundi 0830:1-21.

Koontz S.M. and Menges E.S. 2019. **Demographics and element occurrences of** *Hartwrightia floridana*. A report to the Jacksonville Zoo and Garden, Jacksonville, FL.

Koontz S.M., Menges E.S., Smith S.A., and Weekley C. 2018. **Florida Ziziphus recovery final report November 2018.** Florida Statewide Endangered and Threatened Plant Conservation Program, Florida Forest Service, Tallahassee, FL.

Onuferko T.M. 2018. A revision of the cleptoparasitic bee genus *Epeolus* Latreille for Nearctic species, north of Mexico (Hymenoptera, Apidae). Zookeys 755:1-185.

Peet R.K., Platt W.J., and Costanza J.K. 2018. **Fire-maintained pine savannas and woodlands of the southeastern United States Coastal Plain.** In Barton A.M. and Keeton W.S., editors. Ecology and Recovery of Eastern Old-Growth Forests. Island Press, Washington, DC.

Molgo I.E., Soltis D.E., and Soltis P.S. 2017. **Cytogeography of** *Callisia* section *Cuthbertia* (Commelinaceae). Comp Cytogenet 11(4):553-577.

Barney R.J. 2016. *Pachybrachis* Chevrolat (Coleoptera: Chrysomelidae: Cryptocephalinae) endemic to Florida, including descriptions of four new species. The Coleopterists Bulletin 70(1):31-52.

Germain-Aubrey C.C., Nelson C., Soltis D.E., Soltis P.S. et al. 2016. **Are microsatellite fragment lengths useful for population-level studies? The case of** *Polygala lewtonii* (Polygalaceae). Applications in Plant Sciences 4(2), 1500115.

Menges E.S., Smith S.A., and Weekley C.W. 2016. Adaptive introductions: How multiple experiments and comparisons to wild populations provide insights into requirements for long-term introduction success of an endangered shrub. Plant Diversity 38(5):238-246.

Corogin P.T. 2015. *Sideroxylon* section *Frigoricola* (Sapotaceae): A clade endemic to temperate North America. Dissertation, University of Florida, Gainesville, FL.

Kiefer J.H., Mossa J., Nowak K.B., Wise W.R. et al. 2015. **Peninsular Florida stream systems: Guidance for their classification and restoration**. USF School of Geosciences Faculty and Staff Publications 1601.

Riley E.G. 2015. Three new hispine beetles (Coleoptera: Chrysomelidae: Cassidinae) from the United States and new United States record. The Coleopterists Bulletin 69(14):183-190.

Hopkins H. 2014. A revision of the genus *Arenivaga* (Rehn) (Blattodea, Corydiidae), with descriptions of new species and key to the males of the genus. Zookeys (384):1-256.

Chavez-Velasquez D.J. 2013. **The North American plums (***Prunus* **spp.) and their use as germplasm resources: From population to phylogenetic studies - A breeder's perspective.** Dissertation, University of Florida, Gainesville, FL.

Kallal R.J. and LaPolla J.S. 2012. **Monograph of** *Nylanderia* **(Hymenoptera: Formicidae) of the World, Part II:** *Nylanderia* **in the Nearctic.** Zootaxa 3508:1-64

Smiley S.A., McCoy E.D., Schrey A.W., and Mushinsky H.R. 2012. **Utilizing a multifaceted** approach to assess the current distribution and conservation status of an uncommon species: **The golden mouse** (*Ochrotomys nuttalli*) in Florida. Diversity and Distributions (18):1120-1129.

Sorrie B.A. 2012. **Identification, distribution, and habitat of needle-leaved Hypericum (Hypericaceae) in the southeastern United States**. Phytoneuron 76:1-14.

Boughton R.K. and Bowman R. 2011. **Statewide assessment of Florida Scrub-jays on managed areas: A comparison of current populations to the results of the 1992-1993 survey.** A report submitted to the US Fish and Wildlife Service.

Deyrup M. 2011. Lake Wales Ridge scrub arthropods (FFWCC Project T-15-D). Florida Fish and Wildlife Conservation Commission, Tallahassee, FL.

Franck A.R. 2011. Vascular flora of two conservation lands in Charlotte and Desoto Counties, Florida and notes on the flora of Florida. Journal of the Botanical Research Institute of Texas 5(2):815-835.

Gibson G.A.P. 2011. The species of *Eupelmus* (*Eupelmus*) Dalman and *Eupelmus* (*Episolindelia*) Girault (Hymenoptera: Eupelmidae) in North America north of Mexico. Zootaxa 2951:1-97.

Quintana-Ascencio P.F., Menges E.S., Weekley C.W., Kelrick M.I., and Pace-Aldana B. 2011. **Biennial cycling caused by demographic delays in a fire-adapted annual plant.** The Society of Population Ecology 53:131-142.

Trusty J.L. and Ober H.K. 2011. **Determinants of successful groundcover restoration in forests of the Southeastern United States.** Journal for Nature Conservation 19(1):34-42.

Blanton K., Mossa J., Kiefer J., and Wise W. 2010. **Bankfull indicators in small blackwater streams in peninsular Florida: Reliability and relations with hydrology**. Southeastern Geographer 50(4):422-444.

Kiefer J.H. 2010. Hydrobiogeomorphology of fluvial systems in peninsular Florida: Implications to classification, conservation, and restoration. Dissertation, University of Florida, Gainesville, FL.

Slapcinsky J.L., Gordon D.R., and Menges E. 2010. **Responses of rare plant species to fire in Florida's pyrogenic communities.** Natural Areas Journal 30(1):4-19.

Smiley S.A. 2010. The distribution and population dynamics of the golden mouse (*Ochrotomys nuttalli*) at its southern range periphery. Thesis, University of South Florida, Tampa, FL.

Corogin P.T. and Judd W.S. 2009. Floristic inventory of Tiger Creek Preserve and Saddle Blanket Scrub Preserve, Polk County, Florida. Rhodora 111(9):448-502.

Stebnicka Z.T. and Skelly P.E. 2009. A revision of the genus Haroldiataenius Chalumeau (Scarabaeidae: Aphodiinae: Eupariini). Insecta Mundi 0066:1-18.

Stebnicka Z.T. and Skelly P.E. 2009. **Taxonomic redefinition of the genera** *Parataenius* **Balthasar and** *Pseudataenius* **Brown, with descriptions of three new species (Scarabaeidae: Aphodiinae: Eupariini).** Insecta Mundi 0062:1-16

Weekley C.W. 2009. **Recent developments boost recovery prospects of Florida Ziziphus**. The Palmetto 26:1.

Blanton K.M. 2008. **Development of bankfull discharge and channel geometry regressions for peninsular Florida streams**. Thesis, University of Florida, Gainesville, FL.

Corogin P.T. 2008. Floristic inventory of Tiger Creek Preserve and Saddle Blanket Scrub Preserve, Polk County, Florida. Thesis, University of Florida, Gainesville, FL.

Harris, R.C. and Ladd, D. 2008. **The lichen genus** *Chysothrix* in the Ozark ecoregion, including a preliminary treatment for eastern and central North America. Opuscula Philolichenum 5:29-42.

Leavengood J.M. 2008. The checkered beetles (Coleoptera:Cleridae) of Florida. Thesis, University of Florida, Gainesville, FL.

McCoy E.D. and Mushinsky H.R. 2007. **Estimates of minimum patch size depend on the method of estimation and the condition of the habitat.** Ecology 88(6):1401-1407.

Menges E.S., Dolan R.W., Pickert R., Yahr R. et al. 2007. **Does current or past landscape structure predict genetic variation: An analysis using six Florida scrub endemic plants.** International Journal of Ecology 2010:503759.

Spechler R.M. and Kroening S.E. 2007. **Hydrology of Polk County, Florida**. U.S. Geological Survey Scientific Investigations Report 2006-5320.

Weekley C.W. and Menges E.S. 2007. **Continuation of research on the federally listed Lake Wales Ridge endemic Florida Ziziphus**. Plant Conservation Program, Florida Division of Forestry, Tallahassee, FL.

Deyrup M. 2006. *Pyramica boltoni*, a new species of leaf-litter inhabiting ant from Florida (Hymenoptera: Formicidae: Dacetini). Florida Entomologist 89(1):1-5.

Skelly P.E. 2006. A revision of the genus *Geopsammodius* Gordon and Pittino, 1992 (Scarabaeidae: Aphodiinae: Psammodiini). Insecta Mundi 20(1-2).

Turner W.R., Wilcove D.S., and Swain H.M. 2006. **State of the scrub: Conservation progress,** management responsibilities, and land acquisition priorities for imperiled species of Florida's **Lake Wales Ridge.** Archbold Biological Station, Lake Placid, FL.

Weekley C.W. and Menges E.S. 2005. **Creation of a strategic plan and continuation of research on the federally listed Lake Wales Ridge endemic Florida ziziphus (***Ziziphus celata***).** Final Report to the Florida Plant Conservation Program, Florida Division of Forestry, Tallahassee, FL

Deyrup M. and Cover S. 2004. A new species of *Odontomachus* ant (Hymenoptera: Formicidae) from inland ridges of Florida, with a key to *Odontomachus* of the United States. Florida Entomologist 87(2):136-144.

Evans M.E., Dolan R.W., Menges E.S., and Gordon D.R. 2000. **Genetic diversity and reproductive biology in** *Warea carteri* (Brassicaceae): A narrowly endemic Florida scrub annual. American Journal of Botany 87:372-381.

Marshall S.D., Hoeh W.R., and Deyrup M.A. 2000. **Biogeography and conservation biology of Florida's** *Geolycosa* **wolf spiders: Threatened spiders in endangered ecosystems.** Journal of Insect Conservation 4:11-21.

Carrington M.E. and Keeley J.E. 1999. **Comparison of post-fire seedling establishment between scrub communities in Mediterranean and non-Mediterranean climate ecosystems.** Journal of Ecology 87:1025-1036.

Romano G.B. 1999. **Reproductive biology and population molecular genetics of the scrub morning glory** *Bonamia grandiflora*. Dissertation, University of Florida, Gainesville, FL.

Carrington M.E. 1996. Postfire recruitment in Florida sand pine scrub in comparison with California chaparral. Dissertation, University of Florida, Gainesville, FL.

Davis M.M., Sprecher S.W., Wakeley J.S., and Best G.R. 1996. **Environmental gradients and identification of wetlands in north-central Florida.** Wetlands 16(4):512-523.

Deyrup M. 1996. Two new grasshoppers from relict uplands of Florida (Orthoptera: Acrididae). Transactions of the American Entomological Society 122(4):199-211.

Menges E.S. and Gordon D.R. 1996. Three levels of monitoring intensity for rare plant species. Natural Areas Journal 16:227-237.

Segal D., Sprecher S., and Watts F. 1995. **Relationships between hydric soil indicators and wetland hydrology for sandy soils in Florida.** Technical Report, WRP-DE-7. Defense Technical Information Center, Fort Belvoir, VA.

Folk M. 1993. **Gopher tortoise and Sherman's fox squirrel densities in sandhill communities on three TNC preserves in Florida.** The Nature Conservancy, Kissimmee, FL.

Christman S.P. and Judd W.S. 1990. **Notes on plants endemic to Florida scrub.** Florida Scientist 53(1):52-73.

Tighe R.E. 1987. **Hydrology of Tiger Creek, Polk County, Florida.** Report for The Nature Conservancy, Babson Park, FL.

Chasteen D. 1982. **Sand pine scrub vegetation survey near Tiger Creek Preserve.** Final Report for The Nature Conservancy, Babson Park, FL.

Venus Flatwoods Preserve

Peet R.K., Platt W.J., and Costanza J.K. 2018. **Fire-maintained pine savannas and woodlands of the southeastern United States Coastal Plain.** In Barton A.M. and Keeton W.S., editors. Ecology and Recovery of Eastern Old-Growth Forests. Island Press, Washington, DC.

Turner W.R., Wilcove D.S., and Swain H.M. 2006. **State of the scrub: Conservation progress,** management responsibilities, and land acquisition priorities for imperiled species of Florida's **Lake Wales Ridge.** Archbold Biological Station, Lake Placid, FL.

Varner J.M. and Kush J.S. 2004. Remnant old-growth longleaf pine (*Pinus palustris* Mill.) savannas and forests of the southeastern USA: Status and threats. Natural Areas Journal 24(2):141-149.

Haig S.M., Bowman R., and Mullins T.D. 1996. **Population structure of red-cockaded woodpeckers in south Florida: RAPDs revisited.** Molecular Ecology 5(6):725-734.

James F. 1995. **The status of the red-cockaded woodpecker in 1990 and the prospect for recovery**. In Kulhavy D.L., Costa R., and Hooper R.G., editors. The Red-cockaded Woodpecker: Species Recovery, Ecology, and Management. Proceedings of a Symposium Held in Charleston, South Carolina. Center for Applied Studies, School of Forestry, Stephen F. Austin State University, Nacogdoches, Texas.